U.S. Department of Transportation

Federal Highway Administration Central Federal Lands Division

Finding of No Significant Impact

for

North Coast Rail Trail CA SCR T5(1) Santa Cruz County, CA

This Finding of No Significant Impact is submitted pursuant to:

42 U.S.C. 4332 (2)(c) and 49 U.S.C. 303

The Federal Highway Administration, Central Federal Lands Highway Division has determined that this project will have no significant impact on the human or natural environment. Principal areas of public controversy have been addressed, and there are no major unresolved issues outstanding. This finding is based on the *North Coast Rail Trail Environmental Assessment;* coordination with local and federal agencies; public involvement; and applicable laws, executive orders, and regulations. The Environmental Assessment, with revisions contained herein, accurately and adequately discusses the need, environmental issues, and impacts of the proposed Federal Highway Administration project and appropriate mitigation measures. It lists environmental commitments to be carried out by the FHWA in order to minimize unavoidable impacts. The Environmental Assessment provides sufficient evidence and analysis for determining that an Environmental Impact Statement is not required. FHWA takes full responsibility for the accuracy, scope, and content of the following Environmental Assessment.


	ID.	TIC	\Box	C		\frown	$\overline{}$
CL	JK	ΓIS	K	2	L	U	

Digitally signed by CURTIS R SCOTT Date: 2021.10.08 08:33:51 -06'00'

10/08/2021

Date

Curtis Scott, P.E. Chief of Engineering



Introduction

This Finding of No Significant Impact (FONSI) has been prepared in accordance with the National Environmental Policy Act (NEPA) for the North Coast Rail Trail development project. The Federal Highway Administration (FHWA) Central Federal Lands Highway Division (CFLHD), in cooperation with Santa Cruz County Regional Transportation Commission (RTC), will develop a 7.5-mile multi-use bicycle and pedestrian trail that will extend along the RTC-owned railroad corridor from Wilder Ranch State Park north to Davenport, California in unincorporated Santa Cruz County.

The 7.5-mile multi-use trail will include a 12-foot paved path with striping, and parallel 2-foot unpaved path and shoulder. The trail will be located almost exclusively on the coastal side of the existing railroad tracks, consistent with the Monterey Bay Sanctuary Scenic Trail (MBSST) Network Master Plan. The Project will include trail connections from Davenport Beach, Bonny Doon Beach, and Panther/Yellowbank Beach parking lots as well as improvements to Davenport Beach and Panther/Yelllowbank Beach parking lots. Rail crossings along the alignment will be formalized and, in some locations, will be closed. The Project will also include fencing that will be installed between the trail and agricultural fields at some locations where natural or geographic barriers do not exist to inhibit trespassing. Fencing will also be installed for safety reasons in areas with steep slopes. Trail amenities will include benches, bike racks, informational and educational signs, restrooms, and trash and recycling containers.

The FONSI incorporates the FHWA *North Coast Rail Trail Environmental Assessment (NCRT EA)*, which was signed on October 23, 2020. The environmental assessment analyzed the impacts of a no action alternative and an action alternative. The environmental assessment was made available to the general public and agencies for review and comment and is provided in Appendix A.

Purpose and Need

The purpose of the project is to provide an accessible bicycle and pedestrian path for active transportation, recreation, and environmental and cultural education along the existing rail corridor, consistent with the MBSST Network Master Plan and the North Coast Rail Trail Environmental Impact Report.

The trail is needed to provide the public with safe, non-motorized travel along the coast of Santa Cruz to access federal lands. The following conditions further demonstrate the need for the project:

- There are gaps in the trails and bicycle/pedestrian network, including the California Coastal Trail resulting in a non-continuous trail network.
- The connectivity for bicyclists and pedestrians to access the coastal edge, beaches, and trails
 is limited.
- Currently, non-motorized users, in particular bicyclists, are forced to use the shoulders along Highway 1 posing considerable risk to the public. Highway 1 along the north coast of Santa Cruz County is a popular bicycling route for locals as well as tourists who want to experience the beauty of the coast and is part of the designated Pacific Coast Bicycle Route. However, high speed traffic, narrow shoulders, and limited sight distances can make cycling on Highway 1 challenging and a risk to public safety.

Selected Alternative

The environmental assessment analyzed a No Action Alternative and the Action Alternative (Proposed Project). The FHWA has selected the Action Alternative for implementation as it is described in Chapter 2 of the environmental assessment. The Proposed Project Alternative was identified in the environmental assessment as the Preferred Alternative.

Environmental Assessment Findings

Following are the findings and determinations of impacts on resources that support the FONSI for the Proposed Project Alternative. Section 3.13 of the environmental assessment includes the comprehensive list of mitigation measures to be implemented (included as Appendix B to this document). Based on information contained in the environmental assessment, there are no substantial changes to the project or new information of substantial importance since the release of the environmental assessment that will result in any new significant environmental effects or a substantial increase in the severity of previously identified impacts to resources within the project area.

As described in the environmental assessment, the impacts for the topical areas noted below have impacts less than significant or have been mitigated by modifications to the Proposed Project Alternative so that the potential adverse effects are reduced to a point where no significant effects will occur:

Aesthetics/Visual Resources

The Proposed Project will not introduce structures or other features that will obstruct scenic views. Existing informal trails that provide scenic coastal views will be retained and pedestrian and bicyclist access to scenic vistas will be improved. Temporary impacts on scenic viewing will occur during construction. Walls constructed to build embankment to support the trail or to stabilize slopes will be designed to include vegetation or treatments to blend with the existing environment. Increased visitor use of the multi-use trail may result in litter and human waste being released into the Project area. This will detract from the visual quality, however, regular removal of visitor introduced trash will maintain the visual quality of the corridor. With implementation of mitigation measures detailed in Appendix B, the impacts to aesthetics and visual resources will be less than significant.

Agriculture

Construction activities will result in direct and indirect conversion of farmland. The areas of designated important farmland are non-contiguous and widely dispersed along the 7.5-mile Project corridor. As a result, the areas that will be converted fall within several agricultural operations and are subject to separate agricultural leases within CA State Parks. Conversion of any single area of Important Farmland along this corridor will be insubstantial and will not result in a financial hardship that will result in loss of an entire operation. Furthermore, areas that will be converted to non-agricultural use are within the existing rail corridor or are areas that are unlikely to be cultivated in the near future.

The Proposed Project will be adjacent to areas that are actively farmed and increased visitation resulting from the multi-use trail could result in an adverse impact to agricultural operations. Fence will be installed to inhibit trail user access to agricultural lands. In addition, implementation of mitigation

measures will reduce conflicts with agricultural uses during construction and operation by limiting the potential for negative effects of trail use such as litter, trespassing, and food safety.

Agricultural operations such as the use of pesticides could adversely affect trail users, which may result in conflicts with agricultural operations. Mitigation measures that include installing signage to restrict access and to warn of pesticide operations will reduce potential for pesticide exposure. Installation of educational information regarding farming activities will also reduce conflicts between trail users and farmers.

The Proposed Project may temporarily disrupt utilities during construction and require relocation of some farm-related infrastructure. FHWA and RTC will work with farmers to relocate utilities and infrastructure in a timely manner to avoid service disruptions. The Proposed Project has been designed to ensure agricultural vehicle crossing of the multi-use trail to continue access to agricultural fields. Installation of gates at entrances to trail crossings are included to accommodate continued use of existing agricultural operations with minimal interruption by trail users.

With implementation of mitigation measures detailed in Appendix B, the impacts to agriculture will be less than significant.

Biological Resources

Effects to wildlife will result from removal of habitat, interference with movements, harassment from construction noise, and increased presence of humans. With implementation of mitigation measures to avoid sensitive breeding periods, allow connectivity across the trail alignment and riparian corridors, and compensate for loss of wetlands and sensitive habitats, the impacts to wildlife will be less than significant.

There are four federally listed threatened and endangered species that include Central California Coast (CCC) coho salmon (*Oncorhynchus kisutch*), CCC steelhead (*Oncorhynchus mykiss*), California redlegged frog (*Rana draytonii*), and San Francisco garter snake (*Thamnophis sirtalis tetrataenia*). The study area also contains critical habitat for the CCC coho salmon, CCC steelhead and California red-legged frog. Numerous state sensitive animals that have the potential to occur in the study area may also be affected by the multi-use trail construction and operation. The implementation of mitigation measures that focus on avoidance; limiting construction during the breeding period; limiting area of disturbance; erosion and sediment control devices; restoring native vegetation; preconstruction surveys; construction monitoring; and post-construction monitoring will reduce impacts on these species.

It was determined that the Proposed Project Alternative may affect but is not likely to adversely affect the federally listed fish species or their critical habitat. Concurrence on this determination was received from the National Marine Fisheries Service in March 2020. It was determined that implementation of the Proposed Project Alternative may affect and is not likely to adversely affect the San Francisco garter snake. The Proposed Project may affect and is likely to adversely affect California red-legged frogs and their critical habitat. On June 10, 2021, the USFWS issued its concurrence on FHWA's finding regarding the San Francisco garter snake and a biological opinion on the project effects to California red-legged frogs and its critical habitat. All conservation measures identified by the federal regulatory agencies have been included in the Project and will be adhered to.

Numerous sensitive natural communities and California Coastal Act Environmentally Sensitive Habitat Areas (ESHAs) are present within the study area. Limiting the area of disturbance during design and

implementation of mitigation measures to restore native vegetation after construction will reduce the permanent impacts to these communities.

With mitigation detailed in Appendix B, including preparation of a Biological Resources Mitigation and Management Plan, the impacts to biological resources will be less than significant.

Cultural Resources

Archeological resources and historic structures occur within the Project area. The multi-use trail has been designed to avoid sensitive archeological resources. Built environment resources include the Davenport Branch Line railroad, the Town of Davenport, and the Wilder Ranch Coast Road. The Proposed Project will not introduce elements that will diminish the integrity of these resources or make them ineligible for listing on the National Register of Historic Places (NRHP). FHWA has determined that there will be no adverse effect to historic properties with implementation of the Proposed Project Alternative. The California State Historic Preservation Officer (SHPO) concurred with the project findings on August 10, 2021. This letter is provided in Appendix E. With mitigation measures detailed in Appendix B, the impacts to cultural resources will be less than significant.

Hazards and Hazardous Materials

Hazards associated with use of the multi-use trail include exposure of construction workers, trail users and maintenance personnel to pesticides and other hazardous materials. Installing signs to restrict trespass into agricultural fields and establishing pesticide spray notification procedures and temporary warning signs along the trail will reduce the potential for exposure and associated health impacts.

Ground disturbance during construction may also release existing soil contaminants and expose construction personnel and the public to health hazards. To reduce the potential of exposure to soil contaminants, the RTC has committed to additional soil sampling and remediation implemented through a soil management plan.

Implementation of mitigation measures detailed Appendix B will reduce the impact of hazards and hazardous materials to construction workers, the public, and maintenance workers to less than significant.

Hydrology and Water Quality

Construction of the multi-use trail could result in erosion due to earth-moving activities and could also result in accidental release of pollutants from vehicles and equipment. The Proposed Project Alternative will also increase impervious surface by approximately 11.4 acres. The additional asphalt surface may increase the amount of surface runoff, potentially increasing stormwater velocity and runoff. The amount and rate of stormwater runoff has been reduced to the maximum extent practicable through design. In areas where vegetated buffers are not present or adequate, such as at the parking lots, stormwater runoff is being treated prior to discharge off site. Preparation of a stormwater control plan and operations and maintenance plan will ensure the project will not result in the discharge of stormwater that will result in off-site erosion or flooding or exceed the stormwater conveyance capacity of existing stormwater drainage systems. With implementation of mitigation measures detailed in Appendix B, impacts will be less than significant.

Paleontological Resources

Based on the geologic units within the Project area, the paleontological sensitivity of the area is considered to be high. Construction activities may directly or indirectly destroy paleontological resources. Monitoring during construction will reduce the potential for impacts to these resources and ensure their recovery, identification, and curation. With implementation of this mitigation measure as detailed in Appendix B, the impacts will be less than significant.

Recreation

Under the Proposed Project Alternative, a 7.5-mile multi-use trail will be constructed that will provide access to coastal resources for users of all abilities. The Proposed Project will also improve parking areas, provide trail user amenities such as restrooms and rest areas, as well as provide educational information regarding resources along the trail. Overall this will have a long-term benefit to recreation in the area. The impacts to recreation are less than significant.

Wetlands

The Proposed Project Alternative will result in impacts to wetlands and waters of the U.S. The construction of the multi-use trail will result in a total of 0.33 acres of permanent impact and approximately 0.19 acres of temporary impact to wetlands. Impacts to waters of the U.S. include 0.004 acres of permanent impact and 0.004 acres of temporary impact. The project will be implemented under a U.S. Army Corps of Engineers (USACE) Clean Water Act Section 404 nationwide permit and a California Regional Water Quality Control Board (CRWQCB) water quality certification. The Proposed Project has been designed to avoid or minimize impacts to these resources to the greatest extent practicable. To compensate for the loss of wetlands, FHWA will restore or create wetland habitat adjacent to the Project corridor in coordination with CA State Parks and regulatory agencies. A mitigation and monitoring plan will be implemented to mitigate temporary and permanent discharge of fill material into waters of the U.S. With mitigations measures detailed in Appendix B, the impacts to wetlands and waters of the U.S. will be less than significant.

Transportation / Circulation

The Proposed Project is consistent with plans and policies promoting multi-modal transportation within Santa Cruz County through improving pedestrian and bicyclist access and circulation in the North Coast area. The Proposed Project will also accommodate increased demand for parking by trail users at formal and informal parking locations along Highway 1.

The Proposed Project may affect traffic safety at roadway crossings, parking lots, and farm vehicle crossings. Improvements at the Davenport and Yellowbank/Panther Beach parking lots include adequate stopping and corner sight distances for motor vehicle which will increase safety of drivers merging onto Highway 1. At the Davenport parking area, the Proposed Project includes design measures to minimize potential safety hazards at the crossing of Highway 1. Along the Proposed multi-use trail, signage will be included to reduce the hazards associated with agricultural vehicles.

Based on traffic analyses, new vehicle trips are expected to increase in the Project vicinity, which will affect the level of service (LOS). However, traffic delays on Highway 1 attributable to the Proposed Project will not exceed the applicable Caltrans threshold of LOS D.

With implementation of mitigation measures detailed in Appendix B, impacts to transportation and circulation will be less than significant.

Cumulative Impacts

The cumulative impacts analysis in the environmental assessment indicates that when combined with other past, present and reasonably foreseeable actions, the Proposed Project's contribution to resource impacts will not be cumulatively considerable. However, with regards to traffic it was determined that future traffic conditions in the Project vicinity would exceed Caltrans threshold LOS E, with or without the Proposed Project's contribution. The level of contribution by the Proposed Project to the cumulative effect is not significant. However, the RTC will implement Mitigation Measure T-1 to incrementally reduce vehicle trips by promoting non-vehicle means of transportation between the city of Santa Cruz and the multi-use trail.

Section 4(f) Resources

Section 4(f) resources within the Project area include Wilder Ranch State Park, recreational resources including coastal trails and beaches, and historic properties. FHWA has made the following determinations regarding these resources.

The Proposed Project will result in conversion of existing open space and recreational lands to a multi-use trail within Wilder Ranch State Park. The multi-use trail will improve pedestrian and bicycle safety and improve the trail system linkage with other existing and future planned trails in the area. Therefore, it has been determined the Proposed Project qualifies as a Section 4(f) exception per 23 CFR 774.13(g). Written concurrence from CA State Parks on the application of the exception was received February 1, 2021.

Access to some beaches and portions of the coastal bluff trails in the Project area will be restricted temporarily during construction. However, access to numerous trails and beaches within a reasonable distance will remain open for recreational purposes. The restricted access will not last the duration of construction. Therefore, FHWA determined that temporary use of trails and beaches during construction is exempt from further Section 4(f) evaluation. Concurrence on the determination was received from CA State Parks and the County of Santa Cruz on February 1, 2021. The letters received from the officials with jurisdiction are provided in Appendix E.

Historic properties considered under Section 4(f) include the Town of Davenport. The Proposed Project will not alter the characteristics and features that qualify the Town of Davenport for listing on the National Register of Historic Places (NRHP). FHWA has determined that the Proposed Project will not have an adverse effect to the Town of Davenport and has made a *de minimis* determination under Section 4(f). As official with jurisdiction for the historic properties in the Project area, the SHPO has been consulted per Section 106 of the NHPA and notified of FHWA *de minimis* impact finding. Concurrence from the SHPO on the Project findings was received on August 10, 2021. Therefore, the *de minimis* coordination requirements in 23 CFR 774 have been met.

Public Involvement / Agency Consultation

The environmental assessment was circulated for public and agency review for a 30-day period from October 26 through November 25, 2020. The document was available for review on line at https://highways.dot.gov/federal-lands/projects/ca/monterey-bay-1. A link to the FHWA Project Website was also posted on the RTC Project Website. Written comments were accepted via mail and through email.

Notice of Availability was posted on the FHWA project website and on the RTC project website on October 25, 2020. A newspaper advertisement was also posted on October 25, 2020 in the Santa Cruz Sentinel. A Notice of Completion of the environmental assessment was sent to the California State Office of Planning and Research State Clearing House and posted October 26, 2020. An email was sent to the Project mailing list that includes 51 agencies, 112 organizations, and 1190 individuals notifying them of the availability of the environmental assessment. Due to state COVID-19 restrictions, the document could not be made available for public review at public institutions.

FHWA received two letters by state agencies and two correspondences from individuals during the public comment period that included 37 comments. Appendix C provides the comments received and corresponding responses as well as the written correspondence.

Additional Agency Coordination

The following agency coordination has been completed since release of the environmental assessment:

- Farmlands: Coordination with National Resources Conservation Service (NRCS) was completed January 27, 2021. NRCS determined that the project's total corridor assessment score was 156 and no further consideration for the protection of farmlands is required. The completed NRCS CP-106 form for the project is provided in Appendix D.
- Section 4(f) of the Department of Transportation Act: Concurrence on FHWA findings regarding Section 4(f) resources from officials with jurisdiction has been completed. California State Parks concurred with the application of the Section 4(f) exception in 23 CFR 774.13(g) regarding trail development in Wilder Ranch State Park and the temporary occupancy exception to Section 4(f) analysis for Wilder Ranch trails and beaches. The County of Santa Cruz also concurred with the temporary occupancy exception to Section 4(f) analysis for county beaches along the Project corridor. The concurrence letters are provided in Appendix E.
- Section 106 of the National Historic Preservation Act (NHPA): Consultation with the California State Historic Preservation Office (SHPO) was initiated on March 30, 2021. The SHPO concurred with FHWA's finding that the project will have no adverse effect on historic properties on August 10, 2021. The concurrence letter is provided in Appendix E.
- Section 7 of the Endangered Species Act (ESA): Concurrence with FHWA's determination that the Project may affect but is not likely to adversely affect the federally endangered San Francisco garter snake was received from the USFWS on June 10, 2021. In addition, the USFWS issued a biological opinion regarding the determination that the Project may affect and is likely to adversely affect California red-legged frogs and their critical habitat. Conservation measures stipulated in the biological opinion have been incorporated into the Mitigation and Monitoring Plan and will be adhered to during Project implementation.

Resource Protection Measures

The environmental commitments that will be implemented to minimize the impacts of the Project are included in Appendix B.

ERRATA

The following changes and/or revisions apply to the Environmental Assessment for the North Coast Rail Trail Project that was released for a 30-day public review on October 26, 2020. These changes do not change the conclusions of the environmental assessment but serve to correct errors or clarify points in the document. Table 1 lists the corrections and revisions to the environmental assessment. Text strikethrough indicates text has been deleted (e.g., deleted text). Underlined text indicates added text (e.g., new text). Clarifications for text corrections and/or revisions are provided as needed in italicized text.

Table 2: Text Corrections and Revisions to the NCRT EA

Chapter/Section/ Table	Page No.	Text Revisions
Chapter 3 / Section 3.1.2	32	The following text is added to the end of this section describing additional Best Management Practices (BMPs) to reduce air quality impacts: The following best management practices would be implemented during project construction in compliance with the Monterey Bay Air Resources District's Rule 402 (Nuisance). Prohibit all grading activities during periods of high wind (over 15 mph) Water all active construction areas as needed based on the activity, soil and wind exposure Apply chemical soil stabilizers on inactive construction areas (disturbed lands unused for four consecutive days) Apply native hydro-seed or non-toxic binders to exposed areas after cut/fill operations Maintain at least 2-foot freeboard in haul trucks, and cover all trucks hauling dirt, sand, or other loose materials Plant native vegetative ground cover in disturbed areas as soon as possible Cover inactive storage piles Install wheel washers or other effective track-out capture methods at construction site Post a sign which specifies the telephone number and person to contact regarding dust complaints.
Chapter 3 / Section 3.3.1.1	59	Revised to reflect completion of coordination: Farmland Protection Policy Act NEPA and the Farmland Protection Policy Act (FPPA, 7 United States Code [USC] 4201-4209; and its regulations, 7 CFR Part 658) require federal agencies, such as FHWA, to coordinate with NRCS if their activities

Table 2: Text Corrections and Revisions to the NCRT EA

Chapter/Section/ Table	Page No.	Text Revisions
		may irreversibly convert farmland (directly or indirectly) to nonagricultural use. For purposes of the FPPA, farmland includes prime farmland, unique farmland, and land of statewide or local importance. Farmland subject to FPPA requirements does not have to be currently used for cropland; it can be forestland, pastureland, or cropland. The California Department of Conservation (CDC) Farmland Mapping and Monitoring Program (FMMP) defines and maps farmlands of statewide importance. Coordination with the NRCS for this project is on going and will be completed prior to issuance of a decision document. Coordination with the NRCS was completed January 27, 2021. NRCS determined that the project's total corridor assessment score was 156 and no further consideration for the protection of farmlands under the Proposed Project Alternative is required.
Chapter 3 / Section 3.4.2.2	81	Revised to update CDFW status: San Francisco Garter Snake (Thamnophis sirtalis tetrataenia) – Federally Endangered, California State Endangered ² , CDFW Fully Protected Species
Chapter 3 / Section 3.4.2.2	81	Revised to update state status: Tricolored Blackbird (Agelaius tricolor) – California State Candidate Threatened, CDFW Species of Special Concern
Chapter 3 / Section 3.4.2.2	81	The Townsend's big-eared bat status has changed and the bat is listed in the CDFW Species subsection as opposed to the California Listed Species: Townsend's Big-eared Bat (Corynorhinus townsendii) – California State Candidate Threatened, CDFW Species of Special Concern
Chapter 3 / Section 3.4.2.2	81	The Foothill yellow-legged frog status has changed and the frog is listed in the California Listed Species as opposed to the CDFW Species. • Foothill Yellow-legged Frog (Rana boylii) – CDFW Species of Special Concern California State Endangered
Chapter 3 / Section 3.5.2.2	98	The following citation has been added to the text regarding Wilder Ranch Coast Road: The coast road in the first half of the last century started as a wagon road and has been gradually paved over time. During times when ranching and agriculture were introduced to the northern portion of Santa Cruz County, Old Coast Road was used by residents and travelers similar to its use today (Hylkema 2019).
Chapter 3 / Section 3.5.2.2	99	The following text has been revised based on new information regarding the Wilder Ranch Coast Road: The portion of the historic road that is within Wilder Ranch State Park, south of Highway 1, appears to be on the original alignment and is now paved. The bridge that crosses Wilder Creek is also noted as a component of the Old Coast Road. The road has been paved and maintained over time and as such, the integrity of the design, materials, and workmanship on the

Table 2: Text Corrections and Revisions to the NCRT EA

Chapter/Section/ Table	Page No.	Text Revisions
		road has been compromised over time, but the road retains integrity of location, setting, some aspects of workmanship, feeling, and association. Therefore, for the purposes of this project, the Old Coast Road has been assumed to be eligible for listing in the NRHP. Portions of the historic road within Wilder Ranch State Park and adjacent to the Project area have been covered with gravel and mostly paved with common asphalt materials that was popularized nationally by the 1920s. While evidence of later replacement and repairs are visible along the roadway, the road features surface cracking typical of older asphalt roadways. Some remains of older road markings remain in various locations. A small bridge crossing exists to allow Wilder Creek to flow at an angle below the roadway.
		Within the study area, Wilder Ranch Coast Road has evolved with Wilder Ranch State Park and the changing activities and use resulting from the creation of the park. The road alignments adjacent to (and connected with) modern Highway 1 predate that highway, though modifications have taken place over time as the area was converted from agricultural uses to more recreation and park uses.
		The Wilder Ranch Coast Road was recorded in the Proposed Project area but not formally evaluated for ability to meet significance criteria as part of State Park's 2019 documentation effort. The roadway segments are relatively common remnants of modernized highway construction that often bypassed older more curvilinear sections to gain greater highway speeds and shorten travel distances. Construction methods and materials of the Wilder Ranch Coast Road appear in line with standardized practices of the time this road was a primary traffic route along the coast (circa 1920s). However, in lieu of a formal evaluation this resource is assumed eligible for listing on the NRHP because of a general association with the surrounding Wilder Ranch for purposes of this undertaking (FHWA 2021).
Chapter 3 / Section 3.5.5	102	Revised to reflect consultation completion: The request for concurrence on eligibility and effect determinations will be was submitted to the California State Historic Preservation Office on March 26, 2021 along with copies of cultural reports prepared for this Project. Coordination with SHPO is ongoing and will be completed prior to initiation of construction. The SHPO concurred with FHWA's finding for the project of no adverse effect on historic properties on August 10, 2021.
Chapter 3 / Section 3.6.2.2 / Footnote 3	106	Text has been added to provide clarification: Naturally-occurring arsenic is typically present at concentrations greater than risk-based screening criteria, which are derived based on an excess cancer risk level of 1x10 ⁻⁶ . As such, it is appropriate to evaluate the presence of arsenic based on its background concentration and estimate the incremental risk for exposure to arsenic from concentrations greater than the background. Due to the range of arsenic concentrations along the rail line reflected in the 2005 Phase II ESA, it was uncertain what arsenic

Table 2: Text Corrections and Revisions to the NCRT EA

Chapter/Section/ Table	Page No.	Text Revisions
		concentrations represented naturally occurring conditions or arsenic concentrations attributable to an impact. Therefore, additional samples were collected during the 2009 Phase II investigation (AMEC Geomatrix 2009)_to develop a sufficiently large data set of arsenic concentrations to calculate a site-specific background concentration.
Chapter 3 / Section 3.6.3.2	109	The following text has been added: 36.3.2 Proposed Project Alternative The Proposed Project does not include the removal of structures with the potential to contain lead or asbestos. Therefore, there is no risk to construction workers of exposure to these contaminants. If a structure is identified for removal that may contain lead-based paint, proper handling procedures would be employed according to state and federal regulations.
Chapter 3 / Section 3.13	183	The following mitigation measure was erroneously excluded in Section 3.13 of the EA and is being added to the Hazards and Hazardous Materials analysis: Mitigation Measure HAZ-1: Amend Agricultural Leases to Provide Pesticide Spraying Limitations The California Department of Parks and Recreation, in consultation with the Department of Pesticide Regulation (DPR), at the time of next renewal or extension of agricultural leases with North Coast farmers along the North Coast Rail Trail corridor, shall revise the current leases to include the following: Prohibition of pesticide application within a distance from the North Coast Rail Trail corridor sufficient to protect trail users Consistent with DPR regulations, a requirement that pesticide use occur only at times of the day when public health and safety can be protected Requirement that, when spraying in areas along the trail corridor, agricultural operators place temporary warning signs at reasonable points along the potentially affected portion of the corridor, consistent with state pesticide regulations.
Chapter 4 / Section 4.2.1	191	Revised to reflect completion of coordination: Coordination with the official with jurisdiction over Wilder Ranch State- Park is on going and will be completed prior to issuance of the decision- document. CA State Parks concurred with the application of the exception on February 1, 2021.
Chapter 4 / Section 4.2.1	195	Revised to reflect completion of coordination: Coordination is on-going with Santa Cruz County and California- Department of State Parks to obtain their concurrence that there will not be an adverse use of the recreational trails and beaches under the Proposed- Project. Coordination with the officials with jurisdiction will be completed prior to issuance of the decision document.

Table 2: Text Corrections and Revisions to the NCRT EA

Chapter/Section/ Table	Page No.	Text Revisions
		Concurrence on temporary occupancy of beaches and trails along the Project corridor and exemption of these resources from further Section 4(f) analysis was received from CA State Parks and the County of Santa Cruz on February 1, 2021.
Chapter 4 / Section 4.2.3.1	197	Revised to reflect consultation completion: Therefore, the Proposed Project would have no adverse impact to the Town of Davenport. FHWA anticipates making a de minimis determination for the Town of Davenport, pending ongoing SHPO consultation. FHWA made a de minimis determination under Section 4(f) and notification of the determination was sent to the SHPO on March 26, 2021. The SHPO concurred with FHWA's findings on August 10, 2021. Consultation with the SHPO concurred with FHWA'is on-going. Once concurrence from the SHPO is received, Therefore, the de minimis coordination requirements in 23 CFR 774 will have been met.
Chapter 4 / Section 4.4	197	Revised to reflect completion of coordination: To apply an exemption under Section 4(f) of the Transportation Act of 1966 requires agency coordination with the officials having jurisdiction over the Section 4(f) property. This project has been developed in coordination with California State Parks and the County of Santa Cruz County through scoping efforts, and project design and environmental compliance reviews. Coordination with these agencies is on going and concurrence on FHWA's application of these exemptions will be obtained prior to issuance of the decision document. Concurrence from these agencies was received on February 1, 2021. In addition, consultation with the SHPO was notified on March 26, 2021 per Section 106 of the National Historic Preservation Act will also include the notification of the FHWA's intent to make a de minimis finding. Written concurrence from SHPO on the finding of no adverse effect to historic properties will also be was obtained prior project implementation on August 10, 2021.

Table 2: Text Corrections and Revisions to the NCRT EA

Chapter/Section/ Table	Page No.	Text Revisions
Chapter 5 /	200	Revised to reflect consultation completion:
Section 5.2.1		Cultural resources specialist from California State Parks were consulted prior to surveys within the Project study area, for identification of resources, and for preparation of the cultural resources report. Native American consultation was conducted by FHWA during the course of project development. FHWA—CFLHD is in the process of consulting with the SHPO regarding the area of potential effects, determinations of eligibility, and finding of adverse effects. FHWA's request for concurrence on eligibility and effect determinations was submitted to the SHPO on March 26, 2021 along with copies of cultural reports prepared for this Project. The SHPO concurred with FHWA's finding for the project of no adverse effect on historic properties on August 10, 2021.
Chapter 5 / Section 5.2.2	201	Revised to reflect consultation completion and correct a typographical error:
Section 3.2.2		Consultation with USFWS began when an official species list was received through USFWS's Information for Planning and Consultation (IPaC) online system on April 15, 2016. The list of species was reviewed and verified again in November 2019. A representative from USFWS was in attendance at a field visit to the Project site in September 2019 to discuss potential impacts and mitigation measures to protect federal-listed species. In February 2020, FHWA-CFLHD initiated formal consultation with the agency (see Appendix 3*F). On June 10, 2021, the USFWS concurred with the finding that the Project may affect, but is not likely to adversely affect the San Francisco garter snake. The USFWS issued a biological opinion on the project effects to California red-legged frogs and its critical habitat.
Chapter 5 / Section 5.2.5	202	Revised to reflect completion of coordination: The Proposed Project would have impacts to resources identified as protected resources under Section 4(f) of the Department of Transportation Act of 1966 (49 U.S.C. 303). In order to apply an exemption under Section 4(f) requires agency coordination with the officials having jurisdiction over the Section 4(f) property. Coordination with California Department of State Parks and the County of Santa Cruz County is on-going complete and concurrence on FHWA's application of exemptions to park and recreational resources will be obtained prior to issuance of the decision document was received on February 1, 2021. In addition, consultation with the SHPO per Section 106 of the National Historic Preservation Act will also include the notification of the intent to make a de minimis finding regarding historic properties under Section 4(f). was completed with SHPO concurrence on FHWA's finding of no adverse effect to historic properties on August 10, 2021. Therefore, the de minimis coordination requirements in 23 CFR 774 have been met.
Chapter 7 / Section 3.5 Cultural	210	The following references have been added: Federal Highway Administration (FHWA). 2021. Monterey Bay Sanctuary Scenic Trail CA FLAP SCR T5 (1) Final Cultural Resources

Table 2: Text Corrections and Revisions to the NCRT EA

Chapter/Section/ Table	Page No.	Text Revisions
Resources		Assessment Prepared by Jacobs. March 2021.
		Hylkema, M. 2019. Wilder Ranch Coast Road. Primary Record. Prepared for the State of California The Resources Agency Department of Parks and Recreation November 25, 2019.
Appendix E		Revise to update CDFW status:
		San Francisco garter FE/SE/ <u>FP</u> snake Thamnophis sirtalis tetrataenia
Appendix E		Revised to update State status:
		Tricolored -/SCST/SSC Blackbird Agelaius tricolor
Appendix E		Revised by removing State Listed status
		Townsend's big- eared bat Corynorhinus townsendii
Appendix E		Revised to update State and CDFW status and finding.
		Foothill yellow-legged -/SE/SSC ESA: N/A frog CESA: N/A-May affect but the project is not anticipated to result in any take of this species CEQA: Less than significant effect with mitigation measures.

APPENDICES



APPENDIX A

ENVIRONMENTAL ASSESSMENT



NORTH COAST RAIL TRAIL

CA FLAP SCR T5(1) SANTA CRUZ COUNTY, CA

ENVIRONMENTAL ASSESSMENT





U.S. Department of Transportation Federal Highway Administration Central Federal Lands Highway Division Lakewood, Colorado

October 23, 2020



U.S. Department of Transportation Federal Highway Administration Central Federal Lands Highway Division

ENVIRONMENTAL ASSESSMENT

Submitted Pursuant to:

(Federal) 42 U.S.C. 4332(2)(c)
(State) Division 13, California Public Resources Code
for
North Coast Rail Trail
CA FLAP SCR T5(1)
Santa Cruz County, CA

Additional information may be obtained from the following individuals:

Dustin Robbins
Project Manager
Federal Highway Administration
12300 West Dakota Avenue, Suite 380
Lakewood, Colorado 80228
Dustin.Robbins@dot.gov

CURTIS R SCOTT Digitally signed by CURTIS R SCOTT Date: 2020.10.23 15:12:47 -06'00'

Curtis Scott, P.E. FHWA-CFLHD Chief of Engineering

10/23/2020 Date



WHAT'S IN THIS DOCUMENT

The Federal Highway Administration (FHWA) Central Federal Lands Highway Division (CFLHD), in cooperation with the Santa Cruz Regional Transportation Commission (RTC), has prepared this Environmental Assessment (EA), which examines the potential impacts of alternatives being considered for the proposed project located in Santa Cruz County, California. This document describes why the project is being proposed, alternatives for the project, the existing environment that could be affected by the project, the potential impacts from each of the alternatives, and the proposed avoidance, minimization and/or mitigation measures.

WHAT YOU SHOULD DO

- In accordance with 23 CFR 771.119 this EA will be available for public review and comment for 30-days.
- Please read this document. This document and related technical studies are available for review at the FHWA website at https://highways.dot.gov/federal-lands/projects/ca/monterey-bay-1
- We welcome your comments. If you have any comments about the Proposed Project, please send your written comments to:

Dustin Robbins Project Manager, FHWA-CFLHD

by postal mail at: 12300 West Dakota Ave, STE 380 Lakewood, CO 80228

or by email to: dustin.robbins@dot.gov

Before including a personal address, phone number, e-mail address, or other personal identifying information in written comments, anyone providing written comment should be aware their entire comment – including their personal identifying information – may be made publicly available at any time. While anyone wishing to comment may ask FHWA in their comment to withhold their personal identifying information from public review, FHWA cannot guarantee it will be able to do so.

• Send comments by the deadline: November 25, 2020

For individuals with sensory disabilities, this document can be made available in Braille, large print, on audiocassette, or on computer disk. To obtain a copy in one of these alternate formats, please call or write to Dustin Robbins using the contact information above.

WHAT HAPPENS NEXT

After comments are received from the public and reviewing agencies, FHWA, in cooperation with RTC, will respond to comments, prepare the final environmental decision document and

may: (1) give environmental approval to the proposed project, (2) conduct additional environmental studies, or (3) abandon the project or portions of the project. If the project is given environmental approval, part, or all, of the project can be designed and constructed after all of the required permits or agreements are obtained.

Following public and agency review of the EA, FHWA-CFLHD in coordination with RTC, will update the environmental analysis, if necessary, in response to comments received during the 30-day public review of the EA. Mitigation measures may be replaced with equal or more effective measures prior to project approval. If the impacts of the proposed project remain less than significant, then FHWA-CFLHD will conclude the NEPA process with a Finding of No Significant Impact (FONSI). Because the environmental analyses and impact calculations contained in the EA are based on conceptual design, the impacts represent a worst-case scenario. Refinements undertaken through the design process are anticipated to lessen both the extent and severity of impacts presented in this EA.

A Federal agency may publish a notice in the Federal Register, pursuant to 23 USC §139(l), indicating that one or more Federal agencies have taken final action on permits, licenses, or approvals for a transportation project. If such notice is published, claims seeking judicial review of those Federal agency actions will be barred unless such claims are filed within 150 days after the date of publication of the notice, or within such shorter time period as is specified in the Federal laws pursuant to which judicial review of the Federal agency action is allowed. If no notice is published, then the periods of time that otherwise are provided by the Federal laws governing such claims will apply.

ACRONYM LIST

AASHTO American Association of State Highway and Transportation Officials

APE Area of Potential Effect

ASTM American Society for Testing and Materials

BA biological assessment

BAAQMD Bay Area Air Quality Management District

BMP best management practices

CAA Clean Air Act

CARB California Air Resource Board

CCC Central California Coast

CCR California Code of Regulations

CDC California Department of Conservation

CDFA California Department of Food and Agriculture

CDFW California Department of Fish and Wildlife

CEQ Council on Environmental Quality

CEQA California Environmental Quality Act

CERCLA Comprehensive Environmental Response, Compensation, and Liability Act

CESA California Endangered Species Act

CFLHD Central Federal Lands Highway Division

CFR Code of Federal Regulations

CMP corrugated metal pipe

CNPS California Native Plant Society

CO carbon monoxide

COFFA California Organic Food and Farming Act

CRLF California red-legged frog

Acronym List

CWA Clean Water Act

CZMA Coastal Zone Management Act

CZMP Coastal Zone Management Program

dBA A-weighted decibels

EA environmental assessment

EIR environmental impact report

EPA Environmental Protection Agency

ESU Evolutionary significant unit

FAC Food and Agricultural Code

FEMA Federal Emergency Management Agency

FESA Federal Endangered Species Act

FHWA Federal Highway Administration

FIRM Flood Insurance Rate Map

FLAP Federal Lands Access Program

FMMP Farmland Mapping and Monitoring Program

FPPA Farmland Protection Policy Act

GIS Geographic Informational Systems

GMP General Management Plan

GPS Global Positioning System

HAPC Habitat Areas of Particular Concern

IS initial study

MBSST Monterey Bay Sanctuary Scenic Trail

MBTA Migratory Bird Treaty Act

mph miles per hour

n.d. no date

NAAQS National Ambient Air Quality Standards

NEPA National Environmental Policy Act

NMFS National Marine Fisheries Service

NOAA National Oceanic and Atmospheric Administration

NO_x nitrogen oxides

NPDES National Pollutant Discharge Elimination System

NRCS National Resources Conservation Service

NRHP National Register of Historic Places

PBF physical or biological feature

PM project mile

PUR pesticide use record

PRC Public Resource Code

RCRA Resource Conservation and Recovery Act

REAP rain event action plan

REC recognized environmental conditions

RTC Regional Transportation Commission

ROW right-of-way

SHPO State Historic Preservation Office

SLR sea level rise

SWPPP stormwater pollution prevention plan

SWRCB State Water Resources Control Board

USACE United States Army Corps of Engineers

USDOT United States Department of Transportation

USFWS United States Fish and Wildlife Service

USGS United States Geological Society

WEAT Worker Environmental Awareness Training

TABLE OF CONTENTS

Chapter 1	: Purpose and Need	1
1.1	Introduction	1
1.2	Project Background	1
1.3	Project Funding	2
1.4	Proposed Project	4
1.5	Project Location	4
1.6	Project Purpose, Need, and Objectives	8
Chapter 2	: Alternatives	11
2.1	Alternatives	11
2.1.1	No Action Alternative	11
2.1.2	Action Alternative (Proposed Project)	11
2.1.3	Operation and Maintenance	30
2.1.4	Construction	32
2.2	Preferred Alternative	33
2.3	Alternatives Considered but Dismissed from Evaluation	33
2.4	Permits and Approvals Needed	34
Chapter 3	: Environmental Consequences	45
3.1	Resources with Negligible to No Impacts or Not Existing in the Project Area	45
3.1.1	Environmental Justice.	46
3.1.2	Air Quality	46
3.1.3	Floodplains	46
3.1.4	Land Use and Planning	47
3.1.5	Noise	47
3.1.6	Right-of-Way	48
3.1.7	Section 6(f) Properties	48
3.1.8	Utilities	48
3.1.9	Wild and Scenic Rivers	49
3.2	Aesthetic and Visual Resources	49
3.2.1	Regulatory Setting	49
3.2.2	Affected Environment	49
3.2.3	Environmental Consequences.	50
3.2.4	Avoidance, Minimization, and/or Mitigation Measures	59
3.3	Agricultural Resources.	59
3.3.1	Regulatory Setting	59

3.3.2	Affected Environment	62
3.3.3	Environmental Consequences.	67
3.3.4	Avoidance, Minimization, and/or Mitigation Measures	71
3.4 E	Biological Resources	72
3.4.1	Regulatory Setting	72
3.4.2	Affected Environment	75
3.4.3	Environmental Consequences.	85
3.4.4	Avoidance, Minimization, and/or Mitigation Measures	93
3.5 C	Cultural Resources	93
3.5.1	Regulatory Setting	94
3.5.2	Affected Environment	94
3.5.3	Environmental Consequences.	99
3.5.4	Avoidance, Minimization, and/or Mitigation Measures	101
3.5.5	SHPO Concurrence	102
3.6 H	Hazards and Hazardous Materials	102
3.6.1	Regulatory Setting	102
3.6.2	Affected Environment	104
3.6.3	Environmental Consequences	109
3.6.4	Avoidance, Minimization, and/or Mitigation Measures	114
3.7 F	Hydrology and Water Quality	114
3.7.1	Regulatory Setting	115
3.7.2	Affected Environment	115
3.7.1	Environmental Consequences.	118
3.7.2	Avoidance, Minimization, and/or Mitigation Measures	124
3.8 P	Paleontological Resources	124
3.8.1	Regulatory Setting	124
3.8.2	Affected Environment	125
3.8.1	Environmental Consequences	126
3.8.1	Avoidance, Minimization, and/or Mitigation Measures	127
3.9 R	Recreation	127
3.9.1	Regulatory Setting	127
3.9.2	Monterey Bay Sanctuary Scenic Trail Network Final Master Plan	130
3.9.3	Affected Environment	130
3.9.1	Environmental Consequences.	132
3.10 T	Fransportation/Circulation	136
3.10.1	Regulatory Setting	136

List of Figures

3.10.2 Affected	Environment	136
3.10.3 Environm	nental Consequences	141
3.10.4 Avoidance	ce, Minimization, and/or Mitigation Measures	145
3.11 Wetlands and	Other Waters of the U.S.	145
3.11.1 Regulator	ry Setting	145
3.11.2 Affected	Environment	146
3.11.3 Environm	nental Consequences	154
3.11.4 Avoidance	ce, Minimization, and/or Mitigation Measures	156
3.12 Cumulative In	npacts	156
3.12.1 Regulator	ry Setting	157
3.12.2 Environm	nental Consequences	158
3.13 Avoidance, M	inimization, and Mitigation Measures	166
Chapter 4: Section 4	(f) Properties	189
4.1 Section 4(f)		189
4.2 Section 4(f) Pr	roperties	189
4.2.1 Wilder Rand	ch State Park	191
4.2.2 Recreationa	l Resources	192
4.2.3 Historic Res	sources	196
4.3 Avoidance, M	inimization, and Mitigation Measures	197
4.4 Agency Coord	lination	197
Chapter 5: Comment	ts and Coordination	199
5.1 Public Involve	ement Summary	199
5.2 Project Corres	spondence	200
5.2.1 Cultural Res	sources	200
5.2.2 Biological F	Resources	201
5.2.3 Coastal Res	sources	201
5.2.4 Wetlands		202
5.2.5 Section 4(f)		202
Chapter 6: List of Pr	reparers	203
Chapter 7: Reference	es	205
_		
List of Figur	ES	
	ast Rail Trail Project Regional Location	
	past Rail Trail Alignment: North (Davenport to Scaroni Road)	
	east Rail Trail Alignment: South (Scaroni Road to Wilder Ranch) ast Rail Trail Representative Cross-Section of Proposed Project	
	ast Rail Trail Representative Cross-Section of Proposed Project	
•	ast Rail Trail Representative Cross-Section of Proposed Project	

Figure	2-3	Davenport Beach Lot and Highway 1 Crossing	17
Figure		Bonny Doon Beach Lot	
Figure	2-5a	Panther/Yellowbank Beach Parking Lot	19
Figure	2-5b	Panther/Yellowbank Beach Parking Lot	20
Figure	2-6a	Existing Rail Crossings: North (Davenport to Scaroni Road)	23
Figure	2-6b	Existing Rail Crossings: South (Scaroni Road to Wilder Ranch)	24
Figure		Typical Rail Crossing Public Road	
Figure	2-8	Typical Rail Crossing Private Road	26
Figure	2-9	Fencing Design	28
Figure	2-1	Proposed Project Alternative	35
Figure	3.2-1a	Corridor Photo Locations: North (Davenport to Scaroni Road)	51
Figure	3.2-1b	Corridor Photo Locations: South (Scaroni Road to Wilder Ranch)	52
Figure		Corridor Photos: Davenport Area	
Figure	3.2-3	Corridor Photos: Shark Fin Cove to Bonny Doon Beach	54
Figure	3.2-4	Corridor Photos: Scaroni Road toward Four Mile Beach	55
Figure	3.2-5	Corridor Photos: Four Mile Beach to Wilder Ranch State Park	56
Figure	3.3-1a	North Coast FMMP Designations: North (Davenport to Scaroni Road)	64
Figure	3.3-1b	North Coast FMMP Designations: South (Scaroni Road to Wilder Ranch)	64
Figure	3.7-1	Typical Ocean-Discharging Culvert beneath the Project Corridor	. 119
Figure	3.7-2a	North Coast Stream Crossings: North (Davenport to Scaroni Road)	120
Figure	3.7-2b	North Coast Stream Crossings: South (Scaroni Road to Wilder Ranch)	121
Figure	3.8-1a	Paleontological Sensitivity in the Project Area: North (Davenport to Scaroni Road)	128
Figure	3.8-1b	Geologic Units in the Project Area: South (Scarconi Road to Wilder Ranch)	129
Figure	3.9-1a	Recreational Facilities: North (Davenport to Scaroni Road)	134
Figure	3.9-1b	Recreational Facilities: South (Scaroni Road to Wilder Ranch)	. 135
Figure	3.10-1	Weekend Turning Movement Volumes	. 139
Figure	3.10-2	Parking and No Parking Locations	. 140
Figure	3.11-1a	Study Area Wetlands and Other Waters	. 147
Figure	3.11-1b	Study Area Wetlands and Other Waters	. 148
Figure	3.11-1c	Study Area Wetlands and Other Waters	. 149
Figure	3.11-1d	Study Area Wetlands and Other Waters	. 150
Figure	3.11-1e	Study Area Wetlands and Other Waters	. 151
Figure	3.11-1f	Study Area Wetlands and Other Waters	. 152
Figure	4-1a	Recreational Facilities: North (Davenport to Scaroni Road)	. 193
Figure	4-1b	Recreational Facilities: South (Scaroni Road to Wilder Ranch)	194

LIST OF TABLES

Table 1-1	North Coast Rail Tail Project Funding Sources	3
Table 2-1	Summary of Existing Trail Crossings	22
Table 2-2	Preliminary Construction Estimates	
Table 2-3	Permits and Approvals	34
Table 3.3-1	FMMP Designations in the Project Corridor	63
Table 3.4-1	Habitat Types in the North Coast Rail Trail Study Area	78
Table 3.4-2	Federal ESA Listed Species with Potential to Occur within the Study Area	
Table 3.4-3	CCC Coho and Steelhead Critical Habitat Locations and Quality in the Action Area	83
Table 3.4-4	Project impacts by habitat type from the proposed action	87
Table 3.4-5	Federal ESA-Listed Species that May Occur within Study Area and Anticipated Effect	
	Determination	88
Table 3.4-6	Difference Between Elevation of Existing Stream Outlet and Proposed Trail Elevation	89
Table 3.6-1	Hazardous Materials Sites near the Project Corridor	111
Table 3.7-1	Beneficial Uses of Waterbodies in the Project Corridor	123
Table 3.10-1	Existing Peak & Average Hourly Parking Demand near the Project Corridor	141
Table 3.10-2	Existing and Existing + Project Intersection Level of Service during Weekend Peak Hou	ırs
	in Summer Months	142
Table 3.11-1	Aquatic and Riverine Habitats	155
Table 3.12-1	List of Cumulative Projects	157
Table 3.12-2	2035 Cumulative Intersection Level of Service during Weekend Peak Hours for the No	
	Action Alternative and Proposed Project	164
Table 3.12-3	2040 Level of Service during Weekend Peak Hours for the No Action Alternative and the	ne
	Proposed Project	165
Table 3.13-1	Avoidance, Mitigation, and Minimization Measures	
Table 4.1	Section 4(f) Resources Located within the Project Area and Preliminary Section 4(f)	
		190

APPENDICES

APPENDIX A:	Plant Species Observed in the Study Area
APPENDIX B:	Habitats within the Study Area
APPENDIX C:	Federal ESA Listed Species
APPENDIX D:	California Red-legged Frog Habitat
APPENDIX E:	Special Status Species with Potential to Occur in the Project Are
APPENDIX F:	Agency Correspondence

CHAPTER 1: Purpose and Need

1.1 Introduction

The Federal Highway Administration (FHWA) Central Federal Lands Highway Division (CFLHD), in cooperation with Santa Cruz County Regional Transportation Commission (RTC), is proposing to develop a 7.5-mile multi-use bicycle and pedestrian trail that would extend along the RTC-owned railroad corridor from Wilder Ranch State Park north to Davenport in unincorporated Santa Cruz County (Figure 1-1). This Project is in the northern portion, Segment 5, of the proposed 32-mile Coastal Rail Trail alignment and the broader Monterey Bay Sanctuary Scenic Trail (MBSST) Network.

1.2 Project Background

The Project is part of the MBSST, a two-county (Santa Cruz and Monterey counties) bicycle and pedestrian pathway project to promote appreciation for the Monterey Bay National Marine Sanctuary. In its entirety, the planned trail would extend the length of coastal Santa Cruz County, from the Monterey County line on the south to the San Mateo County line on the north. The Transportation Agency for Monterey County (TAMC) will be responsible for the portion in Monterey County, while the RTC is responsible for the Santa Cruz County portion in partnership with numerous local government entities. This Project only addresses a northern portion of the facility within Santa Cruz County.

The Coastal Rail Trail is located adjacent to the Santa Cruz Branch Rail Line. In 2012 the RTC purchased the Santa Cruz Branch Rail Line and at that time selected railroad operator Iowa Pacific Holdings (known locally as Santa Cruz and Monterey Bay Railway) to use the Santa Cruz Branch Rail Line. In July 2018, because the Santa Cruz and Monterey Bay Railway did not meet contractual obligations, RTC entered into an agreement with Progressive Rail to provide rail operations on the Santa Cruz Branch Rail Line and to serve as the common carrier on this line as designated by the Surface Transportation Board (STB). Regular freight service is currently provided in the south county area and may be extended to other portions of the county in the future. Commercial and recreational rail service is not currently provided within the project limits but may be considered in the future. The RTC prepared the Monterey Bay Sanctuary Scenic Trail Network Master Plan (Master Plan) to establish a continuous alignment, design standards, and guidelines for the Coastal Rail Trail and its associated Trail Network. The Master Plan divides the trail network into 20 segments: Segments 1-5 (Northern Reach), Segments 6-14 (Central Reach), and Segments 15-20 (Watsonville Reach). The Project represents a portion of Segment 5 of the Coastal Rail Trail in the Master Plan.

In compliance with the California Environmental Quality Act (Pub. Res. Code §21000 et seq., "CEQA") and the CEQA Guidelines (Cal. Code Regs. Title 14, §15000 et seq.), the RTC certified the Environmental Impact Report (EIR) for the Master Plan on November 7th, 2013, and an addendum to the Master Plan Final EIR on February 6, 2014.

In 2015 the RTC secured federal funding for the Project. Because funding sources for this Project include state and federal sources, the environmental documentation for this Project must comply with both CEQA and the National Environmental Policy Act of 1969 (42 U.S.C. 4321 et seq., "NEPA"), as amended. As the CEQA lead agency, the RTC prepared the North Coast Rail

Trail (NCRT) EIR (RTC 2019). The EIR evaluated two trail alignments, the Proposed Project (Coastal Side) and Alternative 1 (Trail Only). The Proposed Project would locate a new multiuse trail almost exclusively on the coastal side of the railroad tracks, largely consistent with the MBSST Master Plan. Under Alternative 1, the railroad tracks would be removed, and the trail would be located on the rail bed.

Other alternatives considered in the NCRT EIR included Alternative 2 (Inland Side) and Alternative 3 (Farmer's Alternative). Under Alternative 2 the trail would be located on the inland side of the tracks in the southern portion of the alignment, between Scaroni Road and Wilder Ranch. The northern portion, from Davenport to Scaroni Road, would be on the coastal side of the tracks. Under Alternative 3, the trail would be located outside the rail corridor and along the coastal side of Highway 1 in the southern portion of the alignment. The northern portion would be within the rail corridor on the rail bed with the tracks and ties removed.

According to the analysis in the NCRT EIR, Alternative 1 would have unavoidable adverse impacts to historical resources. This alternative would also result in severe impacts with regard to hazards/hazardous materials associated with removal of the tracks and ties. In addition, the alternative would have contractual, regulatory, and fiscal challenges, all of which would result in considerable delays in carrying out this alternative. Therefore, this alternative was not selected as the RTC preferred alternative. Alternatives 2 and 3 were dismissed from further consideration due to greater environmental impacts and failure to meet project objectives compared to the Proposed Project. The RTC certified the NCRT EIR in March 2019, selecting the Proposed Project identified in the EIR as their Preferred Alternative. Please refer to Section 5.0, *Project Alternatives*, of the NCRT EIR (Volume 2, RTC 2019) for further detail on the evaluation of alternatives.

This Environmental Assessment (EA) has been developed to meet CFLHD's obligations as the lead agency under the NEPA. This EA evaluates the Proposed Project selected by the RTC and incorporates by reference information and analysis from the NCRT EIR (RTC 2019). As stipulated by NEPA (40 CFR 1502.21), where NEPA documentation uses incorporation by reference, the incorporated part of the referenced document shall be briefly summarized or described. The analysis in this document concentrates on aspects of the project that could have a significant effect on the environment, and identifies feasible measures to mitigate (i.e., reduce or avoid) these impacts.

1.3 Project Funding

The Project has been divided into two phases and is receiving funds for design, engineering, environmental review, and construction from multiple sources, shown in Table 1-1.

Phase 1 includes the design, engineering, environmental review, and construction of 5.4 miles of the trail from Wilder Ranch to Panther/Yellowbank Beach and does not include parking lot improvements. Phase 1 is funded under the Federal Lands Access Program (FLAP) and by funds secured by RTC. Phase 2 includes the design, engineering, and environmental review for 2.1 miles of trail from Panther/Yellowbank Beach to Davenport and includes parking lot improvements. Funding for construction of Phase 2 will be the responsibility of the RTC and has not been secured. To provide a more conservative, worst case analyses of the physical effects, the analyses assume both phases would be constructed within the same 12-month timeframe. The Project phases are described in more detail in the *Chapter 2.0*, *Alternatives*.

Table 1-1 North Coast Rail Tail Project Funding Sources

•	•		•				
Project	Grants/ Public Funds	Land Trust of Santa Cruz County ^a	Miles				
Wilder Ranch to Panther/Yellowbank Beach (Phase 1)	\$813,000 ^c		5.4				
	\$6,295,000 ^d	\$3,655,000					
Panther/Yellowbank Beach to Davenport and parking lots (Phase 2) ^b	\$300,000°	\$700,000	2.1				
Segment 5 Total ^f	\$7,408,000	\$4,355,000	7.5				

^a Land Trust funds have been committed to the Proposed Project or a rail-with-trail scenario.

As shown in Table 1-1, federal funding makes up the bulk of funds for the Project. The \$6.3 million federal funding was awarded in spring of 2015 via a competitive process. The success of receiving the federal funding is largely attributed to the financial contribution from the Land Trust of Santa Cruz County.

FHWA FLAP Funding

The Federal Lands Access Program (FLAP) provides funds for projects on "access facilities." An access transportation facility is a public highway, road, bridge, trail, or transit system that is located on, is adjacent to, or provides access to federal lands for which title or maintenance responsibility is vested in a state, county, town, township, tribal, municipal, or local government. The FLAP supplements state and local resources for public roads, transit systems, and other transportation facilities, with an emphasis on high-use recreation sites and economic generators.

The proposed project was placed in the FLAP in 2015 with matching funds from the RTC, as detailed in Table 1-1. As the federal partner, CFLHD is responsible for Project design and compliance with federal requirements, including the preparation of this EA to satisfy NEPA. CFLHD is also responsible for contracting and construction administration for the project. The start of construction will be dependent upon funding availability.

The preliminary estimated cost of construction is approximately \$8,000,000 million (2019 dollars) for Phase 1 and \$7,000,000 million (2019 dollars) for Phase 2.

Santa Cruz County Measure D: Transportation Improvement Expenditure Plan

In November 2016, Measure D was approved by over two thirds of Santa Cruz County voters. The half-cent, 30-year sales tax measure includes funding for transportation projects that provide safer routes to schools for local students; maintain mobility and independence for seniors and those with disabilities; invest in bicycle and pedestrian pathways and bridges; repave roadways, repair potholes, and improve safety on local streets; ease congestion on major

^b Funding for Phase 2 is secured for design, engineering, and environmental review. It does not include construction of the 2.1-mile trail segment (Panther/Yellowbank Beach to Davenport) or parking lot improvements at Davenport Beach, Bonny Doon Beach, and Panther/Yellowbank Beach.

^c California Coastal Conservancy and RTC Measure D. The California Coastal Conservancy committed \$950,000, which was not all spent on Segment 5. Therefore, \$813,000 was spent on Segment 5, and the balance of the commitment totaling \$137,000 is provided through Measure D.

^d Federal Lands Access Program (FLAP) funding from the Federal Highway Administration Division

e Santa Cruz County Regional Transportation Commission – Regional Surface Transportation Program Exchange

^f The total does not include the entirety of Measure D funds that may be available to either match future grants or apply towards ongoing maintenance once facilities are built. The Measure D funds reflected cover expenses related to both Phases 1 and 2.

roadways; and reduce greenhouse gas emissions that causes global warming. The 2016 Measure D Transportation Improvement Expenditure Plan (Measure D Expenditure Plan) is available on the RTC website: https://sccrtc.org/wp-content/uploads/ExpenditurePlan-voterApproved_8Nov2016.pdf.

According to the Measure D Expenditure Plan, 17% of the revenues will be allocated for the Monterey Bay Sanctuary Scenic Trail, otherwise known as the Coastal Rail Trail, for people walking and bicycling along the coast in Santa Cruz County. Funds will be used for trail construction, maintenance, operation, management and drainage of the rail and trail corridor and will leverage other state and federal grants for completion of the trail network.

1.4 Proposed Project

The Project proposes the North Coast Rail Trail Project be developed along an existing rail corridor parallel to the coastline and Highway 1 in northern Santa Cruz County (**Figures 1-1 and 1-2**). The Project would provide access to federal lands in Santa Cruz County including BLM California Coastal National Monuments, BLM Coast Dairies and the National Oceanic Atmospheric Administration (NOAA) Monterey Bay National Marine Sanctuary.

The North Coast Rail Trail Project (Project) would be a new multi-use trail to be shared by bicyclists and pedestrians. It would extend approximately 7.5 miles along the rail line from the Wilder Ranch State Park parking lot on the south to the Davenport Beach parking area on the north. The Project would include a paved path with striping, parallel unpaved path and/or shoulder, fencing, and parking improvements with trail connections at three locations along the alignment. The Project does not include improvements to other existing spur trails or new spur trails to the bluffs and beaches.

The Project would place the new multi-use trail on the coastal side of the existing railroad tracks, consistent with the MBSST Master Plan (RTC 2014).

1.5 Project Location

The Project would be located in unincorporated northern Santa Cruz County along the Pacific Ocean coastline. The 7.5-mile-long Project area limits extend along the Santa Cruz Branch Rail Line corridor, from the Wilder Ranch State Park parking lot and existing trails on the south to the Davenport Beach parking lot on the north. The Project would align the trail on the coastal or southwesterly side of State Route 1 (Highway 1) and extend parallel to the highway and Pacific Ocean coastline.

The Project would be constructed predominantly on publicly-owned land, with the alignment within or adjacent to the RTC-owned rail corridor and through land owned by the California Department of Parks and Recreation (State Parks). A portion of the Proposed Project alignment would extend through State Parks land that is leased to farmers, and a small portion of the Proposed Project alignment would extend through private property at the southern end near Wilder Ranch. The three parking areas proposed for improvements would be developed on California Department of Transportation (Caltrans) ROW, RTC-owned land, and private property in Davenport.







5



Figure 1-2 North Coast Rail Trail Alignment: North (Davenport to Scaroni Road)

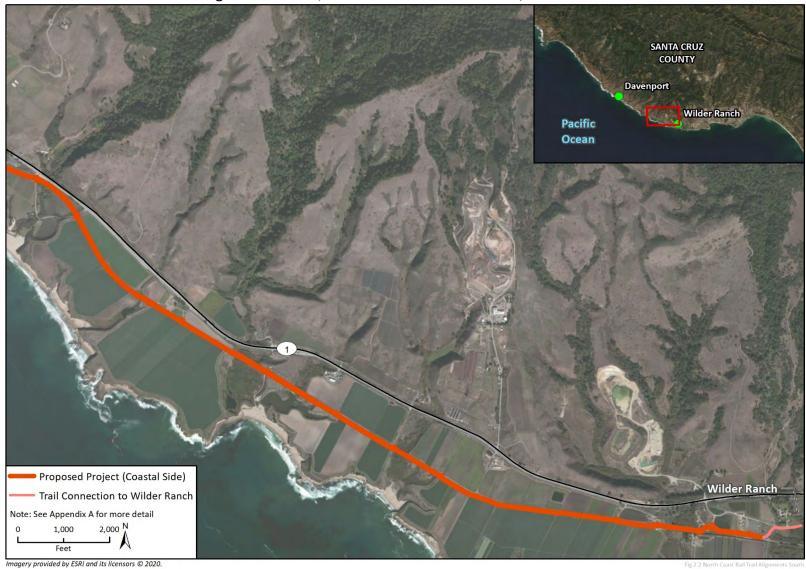


Figure 1-2 North Coast Rail Trail Alignment: South (Scaroni Road to Wilder Ranch)

The Project would extend through undeveloped open space and agricultural land. Some rural residences and agricultural support structures are also located along the alignment. The

unincorporated community of Davenport, with a population of approximately 400, is at the proposed northern terminus.

The entire alignment and three parking areas are in the Coastal Zone and are therefore subject to a California Coastal Commission federal consistency determination under the Coastal Zone Management Act.

1.6 Project Purpose, Need, and Objectives

The Project purpose is to provide an accessible bicycle/pedestrian path for active transportation, recreation, and environmental and cultural education along the existing rail corridor between Wilder Ranch State Park and Davenport, CA, consistent with the MBSST Network Master Plan (RTC 2014) and NCRT EIR (RTC 2019).

The trail is needed to provide the public with safe, non-motorized travel along the coast of Santa Cruz to access federal lands.

- There are gaps in the trails and bicycle/pedestrian network, including the California Coastal Trail resulting in a non-continuous trail network.
- The connectivity for bicyclists and pedestrians to access the coastal edge, beaches, and trails
 is limited.
- Currently, non-motorized users, in particular bicyclists, are forced to use the shoulders along Highway 1 posing considerable risk to the public. Highway 1 along the north coast of Santa Cruz County is a popular bicycling route for locals as well as tourists who want to experience the beauty of the coast and is part of the designated Pacific Coast Bicycle Route. However, high speed traffic, narrow shoulders, and limited sight distances can make cycling on Highway 1 challenging and a risk to public safety.

The Project objectives are based on and consistent with objectives and policies in the MBSST Network Master Plan (RTC 2014), as well as legal obligations associated with rail line purchase and funding sources, as discussed in the NCRT EIR (RTC 2019).

The Project objectives include the following:

- 1. Provide a continuous public trail along the Santa Cruz Branch Line railroad corridor and connecting spur trails in Santa Cruz County (Master Plan objective 1.1)
- 2. Provide an ADA-accessible trail, including parking areas with paths to the trail, where feasible
- 3. Develop the trail so future rail transportation service along the corridor is not precluded (Master Plan policy 1.2.4)
- 4. Maximize ocean views and scenic coastal vistas along a coastal alignment for experiencing and interpreting the Monterey Bay National Marine Sanctuary (sanctuary), and historical and agricultural landscapes (Master Plan policy 1.1.2 and 1.1.4, objective 2.1)
- 5. Maximize safety and serenity for experiencing and interpreting the sanctuary and landscapes by providing a trail separate from roadway vehicle traffic (Master Plan goal 1)

- 6. Minimize trail impacts to private lands, including agricultural, residential, and other land uses (Master Plan objective 1.5)
- 7. Minimize trail impacts to sensitive habitat areas and special-status plant and animal species (Master Plan objective 1.4, policy 1.4.1)
- 8. Utilize existing built trails, roadways, and other transportation facilities to the fullest extent possible (Master Plan objective 1.1, policy 1.1.3)
- 9. Utilize existing lands owned by various government entities, open space groups, and institutions to develop the trail (Master Plan objective 4.4)
- 10. Comply with requirements of approving state agencies, including Coastal Commission, Caltrans, and State Parks
- 11. Complete Project construction as soon as possible and as funding permits, maximize funding for the Project, and meet current funding obligations (Master Plan objective 4.6, policy 4.6.2 speak to maximizing funding).

Purpose and Need

Page intentionally left blank

CHAPTER 2: ALTERNATIVES

This section describes the proposed action and the project alternatives that were developed pursuant to NEPA to meet the project purpose and need while avoiding or minimizing environmental impacts. The alternatives evaluated in this EA include the No Action Alternative and the Action Alternative.

2.1 Alternatives

A No Action Alternative and one Action Alternative (the Proposed Project) are analyzed in this EA. The National Environmental Policy Act requires agencies to analyze the consequences of taking no action, which is represented by the No Action Alternative. In addition, the No Action Alternative provides a baseline for comparing the consequences of the Action Alternative.

Under both alternatives, the railroad tracks would remain in place and would not be improved. The northern portion of the Santa Cruz Branch Line between Santa Cruz and Davenport, including the Project corridor, is not currently used for regular freight or passenger services. Potential future use of the rail for freight or passenger service is not yet certain and cannot be precluded. The NCRT EIR (RTC 2019), Section 1.2.2, provides further discussion on the status of rail operation and maintenance. Rail service is not a distinguishing factor between the Proposed Project and No Action alternatives, as future rail use is equally likely to occur in the foreseeable future under both alternatives. Therefore, rail use is not the focus of the analysis. The focus is the difference in environmental impacts as they relate to constructing or not constructing the trail and parking improvements.

2.1.1 No Action Alternative

Under the No Action Alternative, the proposed activity would not take place.

The North Coast Rail Trail Project would not be constructed as planned along the Santa Cruz Branch Rail Line between Davenport and Wilder Ranch. There would be no new trail along the rail corridor, no fencing to separate trail users from the rail and in some locations from adjacent agricultural land.

There would be no parking improvements at Davenport Beach, Bonny Doon Beach, or Panther/Yellowbank Beach. It is expected these existing parking areas and other existing trails in the area (i.e., outside of and crossing through the project corridor) would continue to be used as they currently have been by people to access the beaches and coastal bluffs.

The rail corridor would remain "as is" with no planned development of recreation or other uses; and the RTC would operate and maintain the rail corridor in accordance with current policy and legal obligations.

2.1.2 Action Alternative (Proposed Project)

The Proposed Project consists of developing a multi-use trail that would include an asphalt paved path with unpaved gravel shoulders. In addition, three parking lots along Highway 1 would be improved providing visitor amenities and ADA access to the trail. Figure 2-1, located at the end of this chapter, includes graphics of the entire 7.5-mile alignment and parking areas.

2.1.2.1 Trail Alignment

The trail would be located on the coastal side of the existing railroad tracks, except for the short portion on the south end of the Project where the trail would utilize the existing sidetracks and Wilder Ranch maintenance road (Figure 2-1).

In some areas where the railroad tracks extend through a rail cut with slopes on either side, the trail would follow the higher grade on the coastal side to minimize cutting into the slope and minimize impacts to sensitive resources, and to provide coastal views. In areas where the trail alignment is shifted up onto the bluff, the proposed trail would utilize existing farm roads or be constructed on a new alignment.

At the south end of the trail alignment, the Proposed Project includes a trail connection to Wilder Ranch. The trail connection would extend alongside and on existing paths between the rail corridor and Coast Road, and then continue along the coastal side of Coast Road. In this location the trail would be constructed adjacent to and slightly lower than Coast Road. The alignment was determined in coordination with State Parks to be located entirely on fill (previously disturbed land) to minimize impacts. The trail delineation along Coast Road, further separating the trail from the roadway (e.g., context appropriate wooden fencing, bollards, curb), would be determined in coordination with State Parks and California Coastal Commission. At Wilder Creek, context appropriate signs would be placed to direct trail users to the trail. Refer to Figure 1-2.

2.1.2.2 Trail Width

The typical trail cross-section would be 16 feet wide. This differs from the NCRT EIR (RTC 2019), which presented a 20-foot-wide path. The trail width was reduced to further minimize impacts to sensitive environments. The trail components include:

- 12-foot-wide paved path with striping to separate north- and south-bound users
- 2-foot-wide unpaved shoulder on each side
- Safety fencing between the trail and tracks in locations where the rail and trail are on the same grade and there is no vegetated buffer
- Fencing in select locations to minimize trespass into active agricultural fields

Representative cross-sections of the Proposed Project are shown in **Figure 2-2a through 2-2c**. The 12-foot-paved path would be consistent throughout the length of the alignment except at the connection to Wilder Ranch. In this location, the trail would be a 10-foot-wide paved path.

To allow continued access for farm equipment in the southern portion of the project, the coastal side shoulder of the trail would be widened to 19-feet. Preliminary design includes widened shoulders in five separate locations. Final locations for the widened shoulder will be coordinated with California State Parks.

2.1.2.3 Parking Lots

Trail connections from and improvements to Davenport Beach, Bonny Doon Beach, and Panther/Yellowbank Beach would occur under the Proposed Project. The lots are located on the coastal side of Highway 1, in the Caltrans right-of-way. Figure 1-1 and Figure 1-2 illustrates these locations and details. The capacity for parking at each location was assessed in the Transportation Analysis provided in Appendix K of the NCRT EIR (RTC 2019).

Davenport Beach Lot and Highway 1 Crossing

The existing Davenport Beach parking area is unpaved and consists of gravel and compacted soils. It is located at the north end of the trail alignment. The northern portion of the lot is publicly-owned and under RTC and Caltrans jurisdiction, and the southern portion of the lot is privately-owned. The existing lot accommodates informal parking for approximately 110 parked vehicles.

Under the Proposed Project, the northern portion of the parking area would be improved with paving and 43 marked parking spaces, a restroom facility, trash/recycling containers, bike racks, benches, and path to the trail. The path would be compliant with the Americans with Disabilities Act (ADA) (**Figure 2-3**). The privately-owned southern portion of the existing parking area would remain unpaved and available for informal parking, as allowed by the land owner.

The restroom facility would likely be a prefabricated structure and would provide for ADA use. The facility may include flush toilets and sink that would connect to the Davenport water and wastewater systems.

The Proposed Project would also include improvements for crossing Highway 1/Ocean Street intersection, currently equipped with flashing yellow caution lights and vehicle speed reduction signage. The improvements would be determined in coordination with Caltrans and may include increased signage, striping, and lighting upgrades.

Bonny Doon Beach Lot

The existing Bonny Doon Beach parking area is paved and accommodates approximately 55 parked vehicles. It is located approximately 1.0 mile south of Davenport. The Proposed Project would include minor expansion of the paved area to accommodate bike racks and trash/recycling containers, but would not include additional parking spaces. A path to the trail would be formalized that may include timber encased steps or an asphalt path (**Figure 2-4**). This path would not be ADA-compliant.

Panther/Yellowbank Beach Lot

The existing Panther/Yellowbank parking area is an unpaved gravel and compacted soils lot that accommodates informal parking for approximately 160 parked vehicles. It is located approximately 2.0 mile south of Davenport. Improvements in this location would include paving and striping for 48 vehicles, a restroom facility, trash/recycling containers, bike racks, benches, and an ADA-accessible path to the trail (**Figure 2-5a and Figure 2-5b**). The restroom facility would be a pre-fabricated structure, with up to two ADA-accessible vault toilets. This alternative would also improve the turn into the parking lot from Highway 1. The improvements would be determined in coordination with Caltrans and may include a new left turn lane from the northbound direction.

Figure 2-2a North Coast Rail Trail Representative Cross-Section of Proposed Project

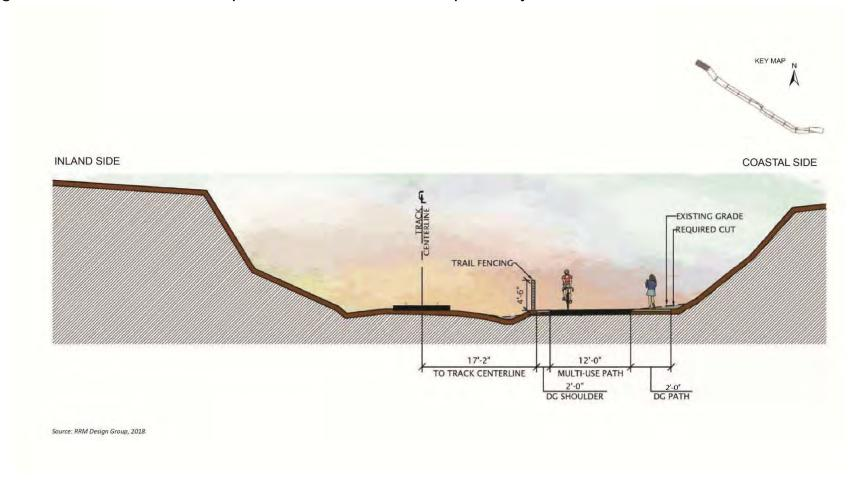


Figure 2-2b North Coast Rail Trail Representative Cross-Section of Proposed Project

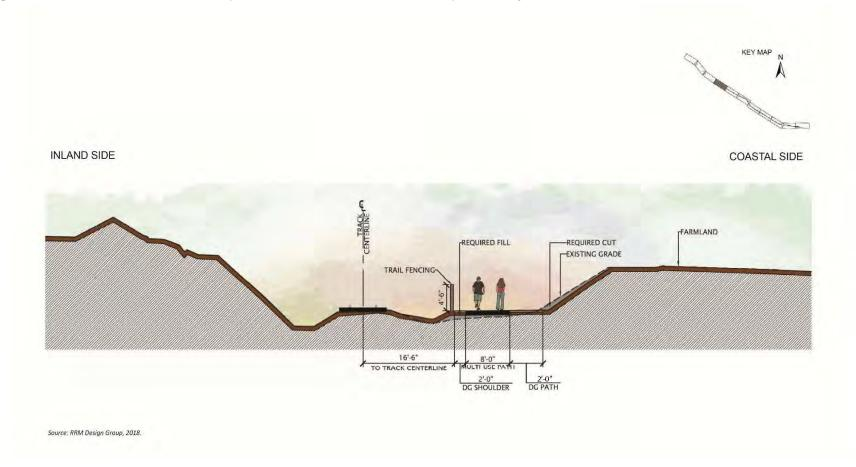


Figure 2-2c North Coast Rail Trail Representative Cross-Section of Proposed Project

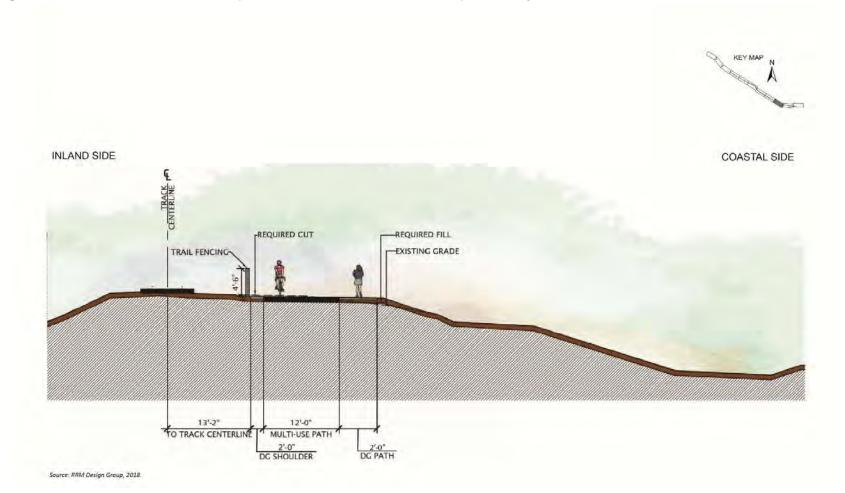


Figure 2-3 Davenport Beach Lot and Highway 1 Crossing

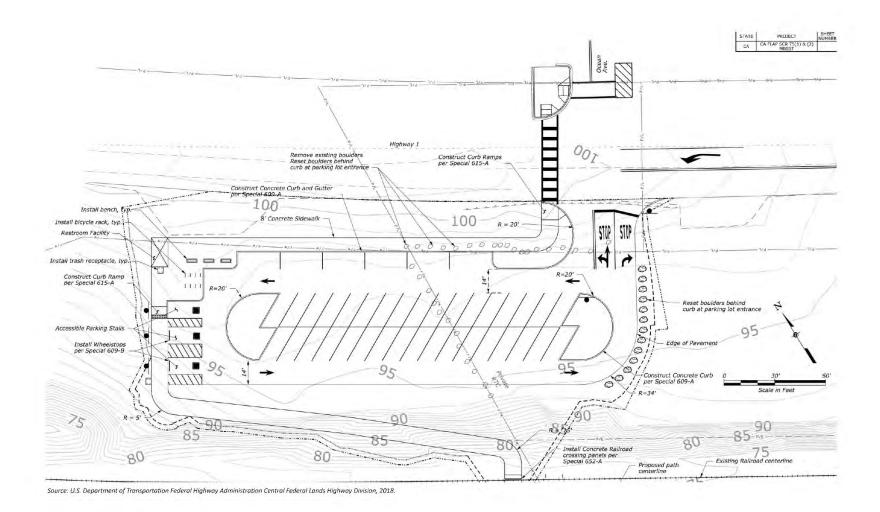


Figure 2-4 Bonny Doon Beach Lot

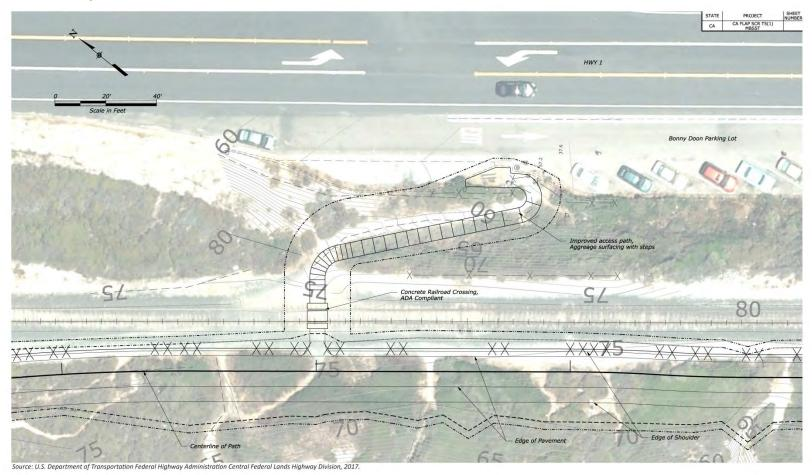
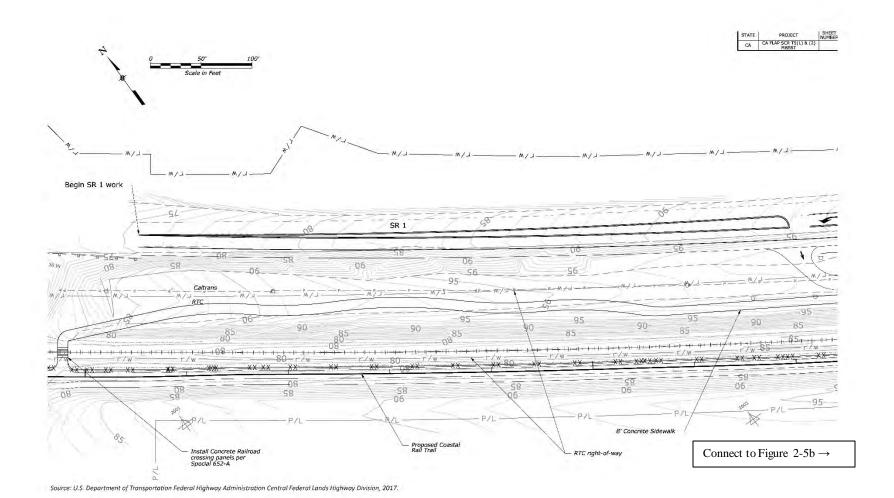
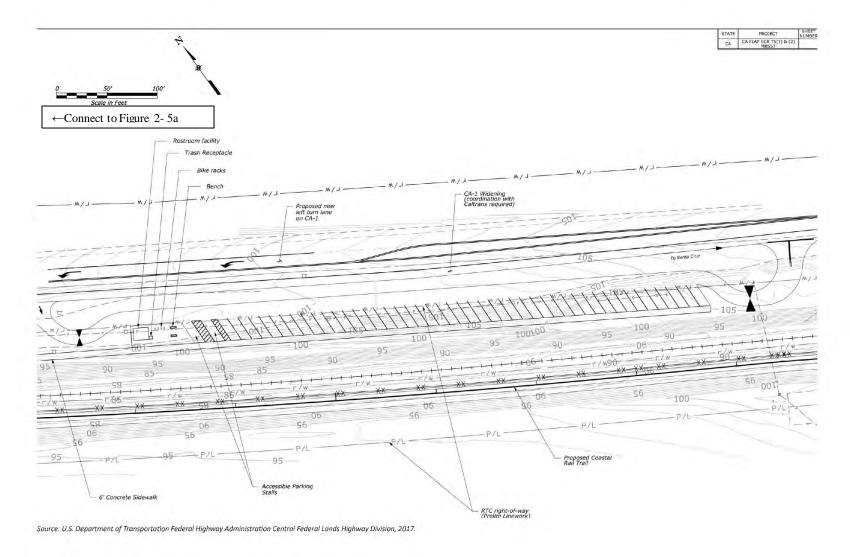


Figure 2-5a Panther/Yellowbank Beach Parking Lot



19

Figure 2-5b Panther/Yellowbank Beach Parking Lot



2.1.2.4 Trail Crossing

There are currently numerous crossing locations over the rail alignment along the 7.5-mile-long rail corridor, including 16 that are formal paved or unpaved roads for farm vehicles or personal vehicles, numerous informal trails used by pedestrian/bicyclists to access the coast, and two that are informal roads used by farmers. The Proposed Project would retain and formalize some crossings and close others as summarized in Table 2-1 and **Figure 2-6a and Figure 2-6b**. Typical crossings are shown in **Figure 2-7** and **Figure 2-8**.

The Proposed Project would establish or retain a total of 17 formal crossings, and close four existing formal crossing and six informal crossings. This plan would require collaboration between various stakeholders and therefore could be subject to change. Of the 10 crossings to be closed, six are informal crossings created by farmers to access operations or by pedestrians and bicyclists in order to access beaches, and four are formal California Public Utilities Commission (CPUC) crossings. For all farmer crossings proposed for closure, other adjacent crossings would be formalized to maintain farmer access. Of the 17 crossings to be established or retained, 12 are existing formal CPUC crossings and five are proposed new formal CPUC crossings. Formal crossings would be improved with the standard treatments for the Project (e.g., grading, pavement, concrete crossing panels, signage) in compliance with CPUC requirements.

The five proposed new formal CPUC crossings are located at:

- Davenport Parking lot trail connection;
- Bonny Doon Parking lot trail connection;
- Panther/Yellowbank Beach Parking lot trail connection;
- MP 25.05 in the southern agricultural portion of the project; and
- MP 24.19 near Wilder Ranch where the trail transitions from coastal to inland side of the railroad tracks.

The parking lot trail connection crossings and the trail crossing at MP 24.19 would become formalized pedestrian/bicycle (non-vehicular) crossings. The remaining crossings at MP 25.05 would become a formalized farm equipment crossing. To formalize non-vehicular crossings, a concrete crossing panel would be inserted between the tracks to facilitate traversing the tracks by bicyclists, and the signs and pavement markings would be updated.

At all formal crossings, there would be a break in the fencing that extends between the trail and the railroad tracks. Where farm equipment would be allowed access across the trail, there would be concrete pavement on the trail to minimize asphalt damage from the equipment. Additional design features, such as mud mats for the crossing approaches, may be incorporated to reduce the amount of dirt and debris being deposited on the trail.

2.1.2.1 Fencing

The Project would include the installation of fencing between the trail and agricultural lands at some locations where a natural or geographic barrier does not exist to prevent trail users from exiting the trail and entering agricultural land. In many locations, the trail and rail line would

Table 2-1 Summary of Existing Trail Crossings

Existing Rail Crossing				Nearest Crossing ^b
Mile Post		Crossing Type ²	Proposed Project	
30.97	Davenport Parking Lot	Informal Pedestrian	New Formal	
30.9	Private	Informal Pedestrian	Closing	310 N
30.6		Informal Pedestrian	Closing	1,860 S
30.25	Private	Formal CPUC	Improve	
30.21		Informal Pedestrian	Closing	190 N
29 . 88	Bonny Doon Beach Parking Lot	Informal Pe destrian	New Formal	
29.77		Informal Pedestrian	Closing	540 N
29.30	Pri va te	Formal CPUC	Improve	
29.00	Panther/Yellowbank Beach Parking Lot	Informal Pedestrian	New Formal	
28.60	Pri va te	Formal CPUC	Improve	
27.55	Private	Formal CPUC	Improving	
Privat	Private	Formal CPUC	Pre vi o u s ly Closed	
27.20	Scaroni Road North	Formal CPUC	Improving	
27.00	Scaroni Road South	Formal CPUC	Improving	
26.75	Pri va te	Formal CPUC	Closing	1,180 N
26.73	Private	Formal CPUC	Pre vi o u s ly Closed	
26.70	Private	Formal CPUC	Improving	
25.95	Pri va te	Formal CPUC	Improving	
25.83		Informal Farmer's	Closing	540 N
25.60	Private	Formal CPUC	Improving	
25.30	Wilder Ranch Park Private	Formal CPUC	Improving	
25.10	Wilder Ranch Park Private	Formal CPUC	Closing	800 S
25.05		No Existing	New Formal Vehicle	
25.00	Wilder Ranch Park Private	Formal CPUC	Closing	500 N
24.95		Informal Farmer's	Closing	750 S
24.80	Wilder Ranch Park Private	Formal CPUC	Improving	
24.20	Wilder Ranch Park Private	Formal CPUC	Closing	225 S
24.19	Wilder Ranch Park	No Existing	New Formal Pedestrian	
24.00	Wilder Ranch Park Private	Formal CPUC	Improving	

 $^{^{\}rm a}$ Existing crossing locations shown in Figure 2-6 a and b and Figure 2-1

^b For the trails that would be closed, this is the distance (feet) to the nearest trail crossing northward (N) or southward (S) from the crossing that would be closed.

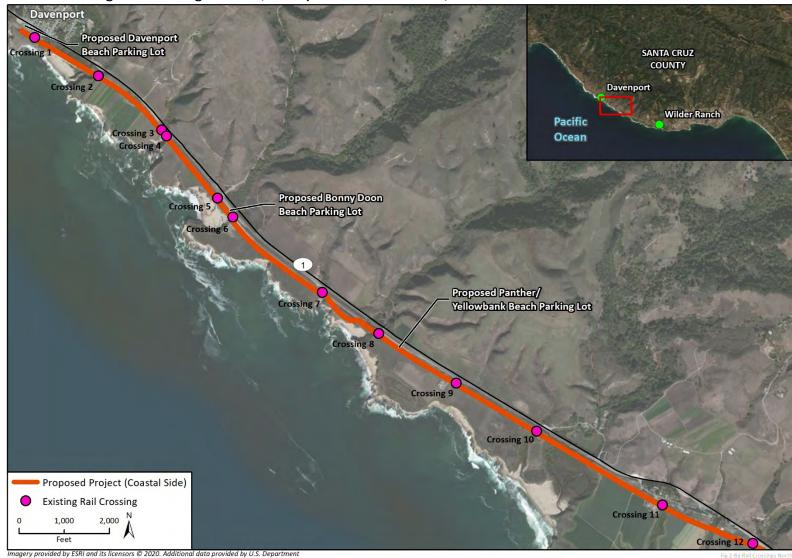


Figure 2-6a Existing Rail Crossings: North (Davenport to Scaroni Road)

of Transportation Federal Highway Administration Central Federal Lands Highway Division, 2018.

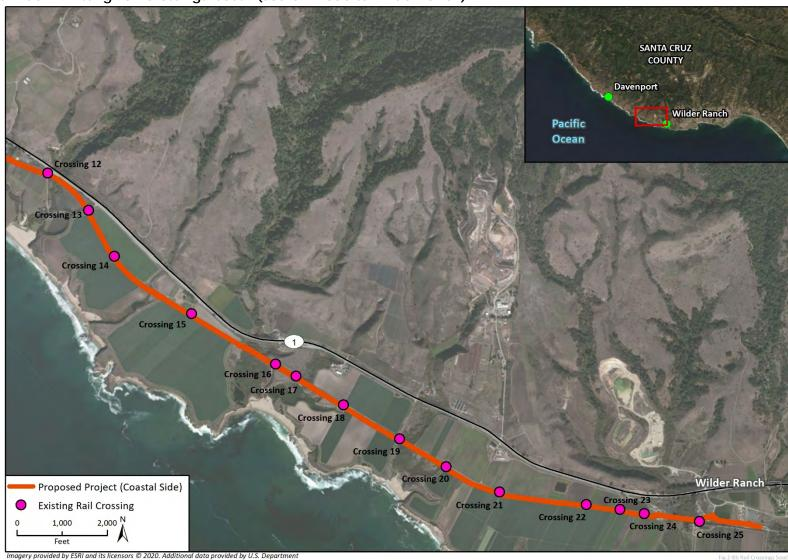


Figure 2-6b Existing Rail Crossings: South (Scaroni Road to Wilder Ranch)

of Transportation Federal Highway Administration Central Federal Lands Highway Division, 2018.

Figure 2-7 Typical Rail Crossing Public Road

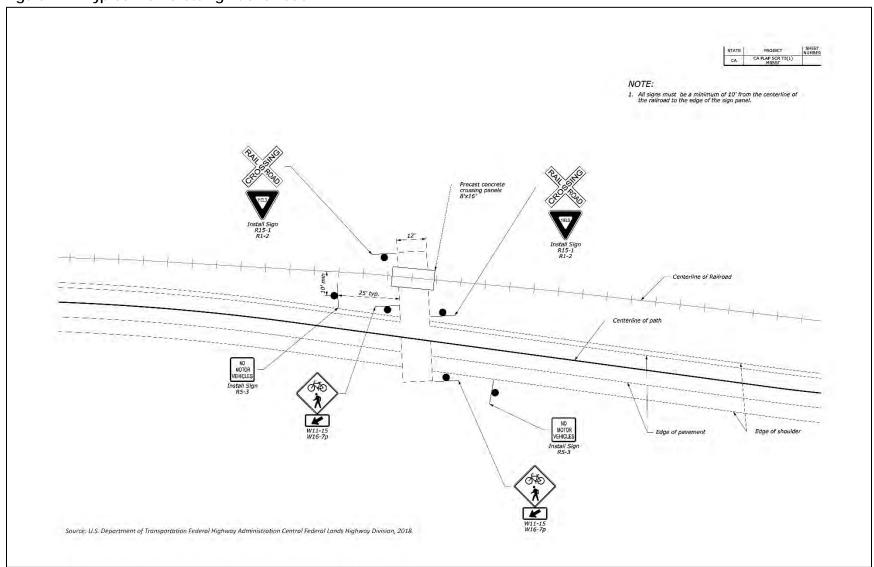
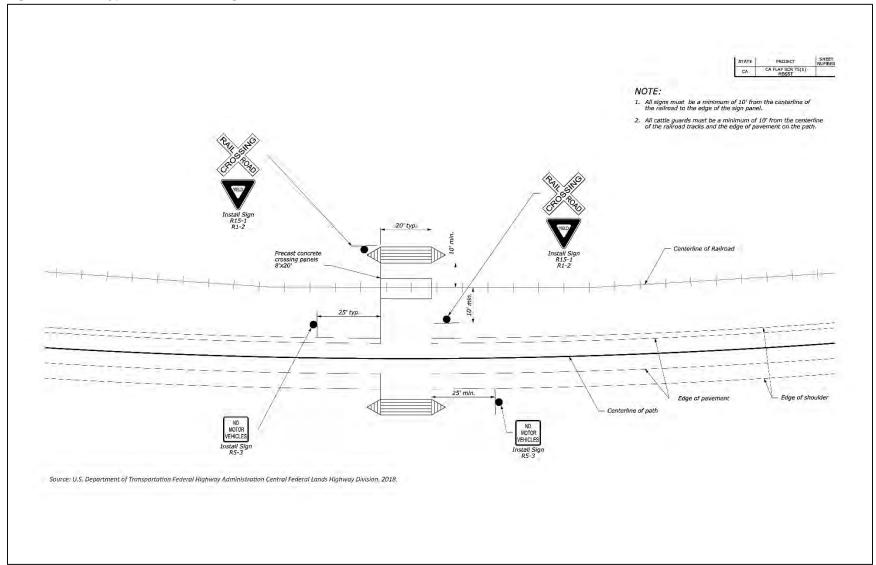


Figure 2-8 Typical Rail Crossing Private Road



be in the existing railway cut, and there is a physical barrier such as a slope and/or dense vegetation where pedestrians and bicyclists would not be able to exit the trail. In areas where a physical barrier exists, fencing would not be installed. In other locations where agricultural fields are no longer active and unobstructed views of the coast are possible, fencing may not be installed. Fencing may be installed along the trail edge for safety purposes in areas where there are steep slopes adjacent to the trail.

The Project would be designed to include fencing on the inland side of the trail to separate trail users and the railroad. In accordance with the Federal Railroad Administration guidelines, a 10-foot offset from the centerline of the railroad to the edge of the trail fencing would be placed where there is no natural or geographical barrier. The Federal Railroad Administration may allow an 8-foot-6-inch offset from the centerline of the railroad under some circumstances. In areas where a physical barrier exists, fencing would not be installed.

Fencing to separate trail users and the railroad would be implemented in a phased approach. Prior to operation of the rail line, and as part of the efforts to restore operation of the line, fencing would be installed where the topography allows for pedestrian access between the rail and the trail.

The fencing would be constructed using posts (4 feet 6 inches in height) and multiple (5-7) smooth wire strands, similar to what is shown in Figure 2-9. This fence type will accommodate wildlife passage.

2.1.2.1 Slope Stabilization

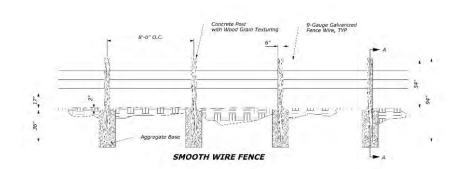
There are several locations where slope stabilization measures (e.g., a reinforced soil slope or other retaining structure) would be needed, as described below from north to south and shown in Figure 2-1.

The existing railway bench would need to be widened by cutting or filling where the bench is not wide enough to support the trail. In these locations, natural or reinforced soil fills or other retaining structures would be used, depending on the steepness of the existing slopes and any sensitive resources in the area. Where retaining structures are needed, walls may be constructed as soldier pile with timber lagging, mechanically stabilized earth, or segmental precast concrete wall systems with a façade with architectural treatments. Where walls or embankments can support it, native vegetation would be planted.

At the eroding bluff near Davenport (refer to Sheet 1 in Figure 2-1), three different construction techniques are being considered to support the trail: creating a slope using wire mesh baskets, constructing a retaining wall, or re-establishing the portion of the bluff that has eroded through the use of fill. For all three techniques, armoring with rip-rap or other erosion prevention techniques, would need to be established at the base of the slope to minimize or eliminate further erosion that would compromise the trail. For construction estimating purposes a large reinforced soil slope was assumed at this location. Total fill and excavation quantities for the entire project are shown in Table 2-2.

In the north portion of the alignment near Shark Fin Cove (refer to Sheets 1 and 2 in Figure 2-1), a combination of additional earthwork excavation, retaining walls, and embankment construction with fill to support the trail extending onto the adjacent farm road may be required.

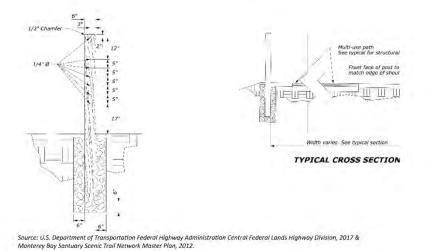
Figure 2-9 Fencing Design

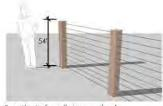




Note

- See plan sheets and fence summary for locations.
- Aggregate base is subsidiary to item 61901-0000 Fence (Cable Railing)
- Galvnanized fence wire used must meet ASTM A510 / A510M - 13 and ASTM A641 / A641M specifications





Smooth wire fence (between rail and trail or between trail and agricultural land)

At the cove on the north end of Panther/Yellowbank Beach (refer to Sheet 3 in Figure 2-1), the bench would need to be widened in an area of a very steep slope. Options being considered in this location include a retaining wall or building up the embankment with fill.

South of Bonny Doon Beach, a rail cut alignment is being considered that would require a rockery wall to retain the existing vegetated bluff for an approximate length of 125 feet. The exposed face of the wall would be a maximum of 8 feet.

2.1.2.2 Drainage

There are nine locations where the trail would cross an identified drainage. At these locations, a reinforced soil slope retaining structure would likely be constructed to support the trail (and, in some locations, the adjacent farm access road) and to avoid directly impacting the channels below. These locations are shown on the trail alignment graphics on Figure 2-1.

In general, stormwater would surface flow from the new paved trail to the adjacent unpaved pervious areas. To improve drainage along the proposed trail, culverts ranging in diameter from 18 inches to 30 inches would be installed and/or replaced at approximately 30 locations within ditches along the existing rail bench or placed perpendicular to the trail alignment to allow stormwater to pass beneath the trail bed.

2.1.2.3 Trail Amenities

The Proposed Project would include a variety of trail amenities in the form of benches, bike racks, informational and interpretative signs, restrooms, and trash/recycling containers.

Most of these trail amenities would be located in the three parking lots, as described above. Rest areas would be developed at strategic locations along the trail, approximately a half-mile to one mile apart depending on terrain and beach access locations. Rest areas would typically include a bench, bike rack, signage, and/or trash and recycling containers. There would be restroom facilities located at the Davenport Beach lot and the Panther/Yellowbank Beach lot, but not at the Bonny Doon Beach lot or along the trail.

The informational and educational signage would be placed at strategic locations along the trail and in the parking lots (e.g., near trail access points and crossings). In accordance with the MBSST Network Master Plan (RTC 2014), the exhibits would include information about the Monterey Bay National Marine Sanctuary, Natural Bridges State Marine Reserve, coastal resources and sensitive species (e.g., California red-legged frog); history of railroads and agriculture; and information related to trail use and stewardship (e.g., "leave no trace" education). Additionally, trail entrances would be posted with notices of ongoing agricultural activities stating that the trail user agrees to trail use at their own risk.

In order to retain the natural environment and to avoid light and glare impacts, there would be no lighting along the trail or at the parking lots. The two restroom facilities may have low level lighting. The highway crossing at Davenport would be lighted for safety, as described under Davenport Beach Lot and Highway 1 Crossing, above.

There would be no landscaping along the trail or in the parking lots. Areas disturbed by construction activities would be revegetated with native species.

Table 2-2 Preliminary Construction Estimates

Construction Information	Proposed Project	
Construction Duration	12 months	
Construction/Alignment Length ^b	7.31 miles	
Estimated Total Disturbance Area	38 acres	
Earthwork Quantities ^c		
Excavation	44,000 cubic yards	
Embankment Construction/Fill	30,550 cubic yards	
Estimated Import ^d		
Roadway Aggregate	12,000 cubic yards	
Asphalt	3,150 cubic yards	
Portland Concrete	290 cubic yards	
Estimated Export/Waste ^e	4,000 cubic yards	
Estimated Pavement		
Parking Lots ^f	5,400 square yards	
Trail ^g	49,800 square yards	
Excavation/Grading Depth	Up to 2 feet (typical)	
Fence Posts	Up to 6,700	

^{a g}Es ti mated quantities are based on preliminary design and subject to change.

The 5,400 square yards (sy) is the estimated new impervious surface for the new asphalt pavement at the Davenport Beach and Panther/Yellowbank Beach parking lots. There is no new pavement proposed at the Bonny Doon Beach lot. BThe 49,800 square yards and 43,500 square yards are the estimated new impervious surface for the new paved (asphalt) trail, rounded to the nearest 100 square yard.

Source: The construction information is provided by Federal Highway Administration's Central Federal Lands Highway Division based on current design and schedule.

2.1.3 Operation and Maintenance

2.1.3.1 Responsibility

The trail and parking lots would be operated and maintained by RTC, likely through a contract with a private firm, State Parks, County Public Works, County Parks and Recreation, or some combination thereof through formal agreements. Funding for maintenance is anticipated to be provided or secured by RTC, but may include other sources. Refer to Section 1.0, *Introduction*, of the North Coast Rail Trail EIR (RTC 2019) for additional detail. Once the operations and maintenance responsibility is determined, a Trail Manager would be identified and an Operations and Maintenance (O&M) Plan would be developed, based on the O&M Plan included in the MBSST Network Master Plan and additional mitigation measures identified herein. As such, the Project O&M Plan is anticipated to include components described herein.

^b The linear distance of the trail alignment varies slightly between the Proposed Project and Alternative 1, which has been reflected in these calculations. However, in general, the trail distance is identified as a pproximately 7.5 miles.

The excavation material would be used to construct embankment/fill, and no fill would be imported. For the Proposed Project, the current estimated earthwork quantities yield a volume of waste identified under "Estimated Export/Waste."

^d The import materials would be used for paving the trail, parking lots, and access paths from the lots to the trail. These estimates are independent of and have no direct correlation to the Earthwork Quantities identified a bove.

eThis includes the remaining excavation material that is not used for embankment construction/fill.

2.1.3.2 Hours and Closures

Signs would be installed to indicate that the trail is closed at night to support existing agriculture adjacent to the trail and protect the public from pesticide spraying necessary for the continued viability of agricultural use, and to discourage illegal camping. It is anticipated the restrooms and parking lots at trail access points would also be closed at night, possibly from 12:00 a.m. to 5:00 a.m. or from sunset to 8:00 a.m. consistent with State Parks hours. No gates are proposed at the parking lots as part of the Project. The exact hours of parking lot, restroom, and trail closure would be determined through coordination with State Parks, the Coastal Commission, and Caltrans, as well as through consultation with other affected property owners.

2.1.3.3 Trail Use and Restrictions

Following are rules and restrictions for trail use, as identified in the MBSST Network Master Plan and by applicable regulations.

- The ADA-accessible trail is intended for pedestrians and bicyclists. Although electric bicycles with a rating limited to 20 miles per hour would be allowed in accordance with California law (Assembly Bill 1096), motorized vehicles would not be allowed. Electronic skateboards with a rating limited to 20 miles per hour would be allowed as well. Depending on the volume of users, other speed limits may be imposed and indicated on posted signage.
- Dogs would be prohibited on the trail, consistent with current California State Parks Rules and Regulations (State Parks 2018).
- Equestrian use would be prohibited in accordance with State Park regulations limiting
 equestrian use on State Parks land to the inland side of Highway 1 north of Wilder Ranch
 State Park Cultural Complex (State Parks 2018).

2.1.3.4 Trail and Agricultural Operation Interface

The 7.5-mile alignment is adjacent to agricultural land for approximately 4.7 miles. Following are the planned methods for minimizing conflicts, as identified in the MBSST Master Plan.

- Trail entrances would be posted with notices of ongoing agricultural activities stating that the trail user agrees to trail use at their own risk.
- Trail users would be advised that agricultural operations will be occurring and may include pesticide spraying, agricultural dust and debris, and burning activities in accordance with state and local laws and ordinances.

2.1.3.5 Routine Trail Maintenance

General maintenance activities for the trail and parking lots is based on those in the Master Plan. Examples activities include trash collection, restroom cleaning, fence repair, and pavement replacement. Any repairs, tree and shrub trimming, and other activities in State Parks property would be conducted in coordination with State Parks or with written agreement.

Additionally, the trail corridor would be inspected for damage and signs of excessive coastal erosion and potential inundation following major storm events. If necessary, appropriate actions would be taken to minimize the risk to trail users. Such actions could include trail segment closure, structural improvements, or trail relocation, for which appropriate environmental review would be conducted.

2.1.4 Construction

In general, construction activities for the Proposed Project would include excavation of material sources, clearing and grubbing, grading, placement of crushed aggregate base and paved surface, revegetation, installation of signs, and other safety related features necessary to meet current design practice. A summary of construction information and assumptions based on the current design and schedule is provided in Table 2-2.

In general, construction activities would be within the 16-foot wide trail alignment, but there could be temporary disturbance up to 10 feet on either side of the alignment. In constrained or environmentally sensitive areas, including areas with active farmland and biologically sensitive areas, construction activities outside the 16-foot-wide trail corridor would be minimized to the extent feasible.

2.1.4.1 Timing and Duration

It is anticipated that design for the project will be completed in 2021. Construction of the Proposed Project could begin as early as 2021. The actual start of construction will be dependent upon funding availability. The estimated construction length is approximately 12 months. This period would accommodate construction of the entire alignment, including the trail and parking lots.

If the trail is constructed in phases due to funding constraints, Phase 1, the southern portion from Wilder Ranch to Panther/Yellowbank Beach (5.4 miles) would be constructed first and require approximately eight months. Phase 2, the northern portion from Panther/Yellowbank Beach to Davenport (2.1 miles), would be constructed subsequently and require approximately four months.

2.1.4.2 Utility Relocations and Installations

There are existing gas, electric, telecommunication, water, and sanitary sewer utilities in some locations within the rail corridor and in the project vicinity, including the City of Santa Cruz raw water pipeline that generally parallels Highway 1. Project construction may require relocation of these utilities, but not the City's water supply system. The CFLHD and RTC would coordinate with utility providers during final design.

Furthermore, new utility facilities may be constructed to service toilets at the Davenport parking area. It is anticipated that relocated utilities would be similar in type, appearance, width, and height to existing facilities, or as amended to conform to latest industry standards. New utilities would also likely be similar in type, appearance, and dimensions.

2.1.4.3 Construction Staging

Construction, equipment staging, and stockpiling would take place on existing disturbed areas along the rail corridor or in areas on State Park lands.

All equipment and materials would be stored, maintained, and refueled in designated portions of the staging areas in accordance with permit requirements. As such, there would be no staging in areas with sensitive biological resources or adjacent to drainages or wetlands. Furthermore, there would be no staging in areas with productive agricultural land.

2.2 Preferred Alternative

The benefits and impacts of the No Action Alternative and Proposed Project Alternative, as further discussed in Chapter 3, were analyzed and considered in the identification of a preferred alternative. Based on this analysis and the ability of each alternative to meet the purpose and need of the project, CFLHD has identified the Proposed Project as the Preferred Alternative. This determination is subject to public review and final selection of a Preferred Alternative will occur following the public review and comment period.

After the 30-day public comment period, all comments will be considered and CFLHD will select a Preferred Alternative. A final determination of the project's effects on the environment will be identified at that time. If it is determined the proposed action would not significantly impact the environment, a Finding of No Significant Impact will be issued in accordance with NEPA.

2.3 Alternatives Considered but Dismissed from Evaluation

As discussed in Section 1.2, *Project Background*, three other alternative alignments for the trail were considered in the NCRT EIR (RTC 2019). These alternatives were eliminated from further analysis due to level of environmental impact and/or failure to meet project objectives.

During the EA process, additional alignment options for the trail within the rail corridor were considered to further reduce impacts to sensitive habitats.

Boardwalk though Dune Habitat: Trail options within coastal dune habitat near Bonny Doon Beach were further considered. In the NCRT EIR (RTC 2019), construction of a boardwalk was considered through the dune habitat. In evaluating how the boardwalk might be constructed through this dune area, concerns arose over the potential direct and cumulative impact to the dune. Construction of a boardwalk would result in approximately 0.181 acres of permanent impacts; however, additional impact to the dune would occur as a result of future rail use that would remove sand from the tracks. The combined impact to the dune from the construction of the boardwalk and railroad use would be approximately 0.259 acres. This option would result in greater long-term impacts to the dune compared to the Proposed Project, in which the alignment remains in the rail cut with construction of a retaining structure. Although, sand would be removed from the tracks under the Proposed Project when the rail line is active, the long-term permanent impacts would be less. Therefore the option of building a boardwalk on dune habitat was dismissed from further evaluation.

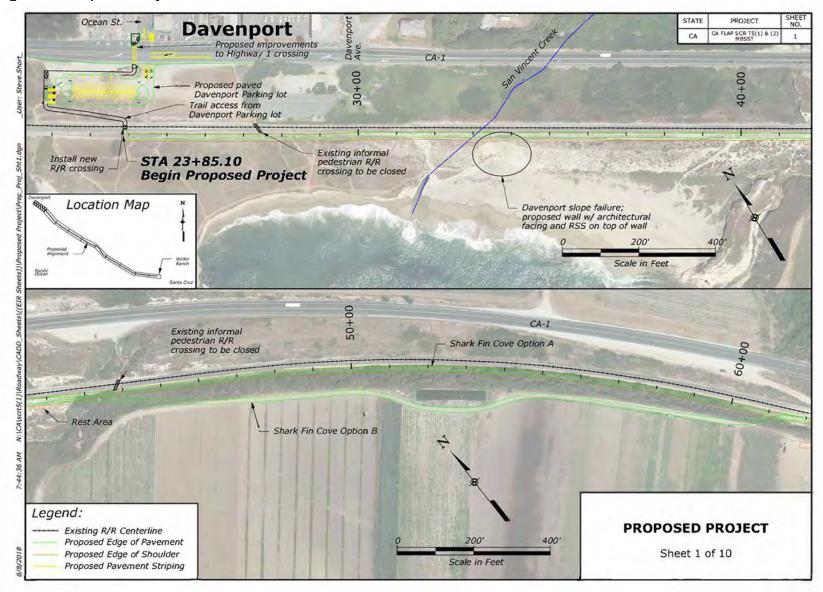
2.4 Permits and Approvals Needed

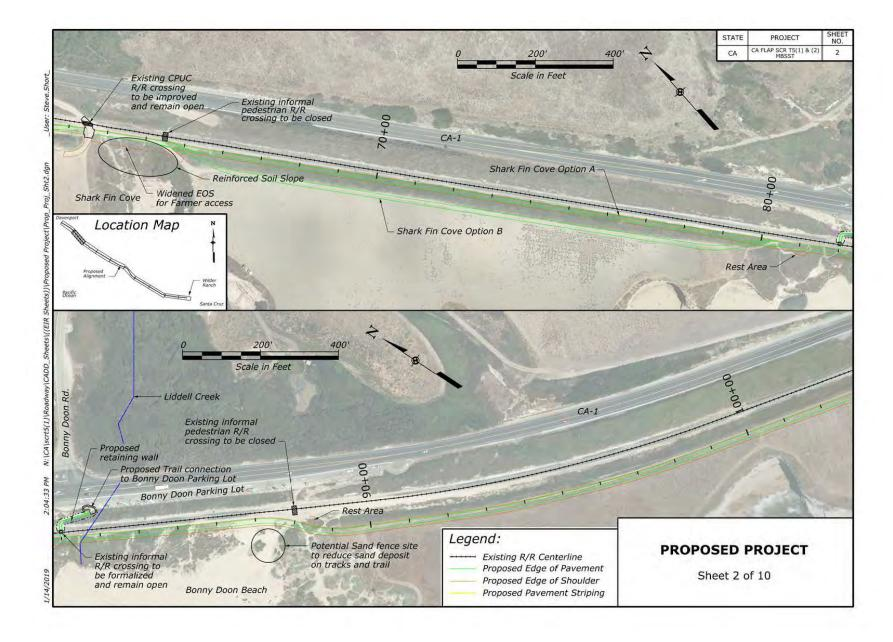
Table 3 summarizes the permits and approvals required prior to construction. The RTC will be responsible for obtaining state required permits in coordination with CFLHD. Federal permits will be acquired by CFLHD.

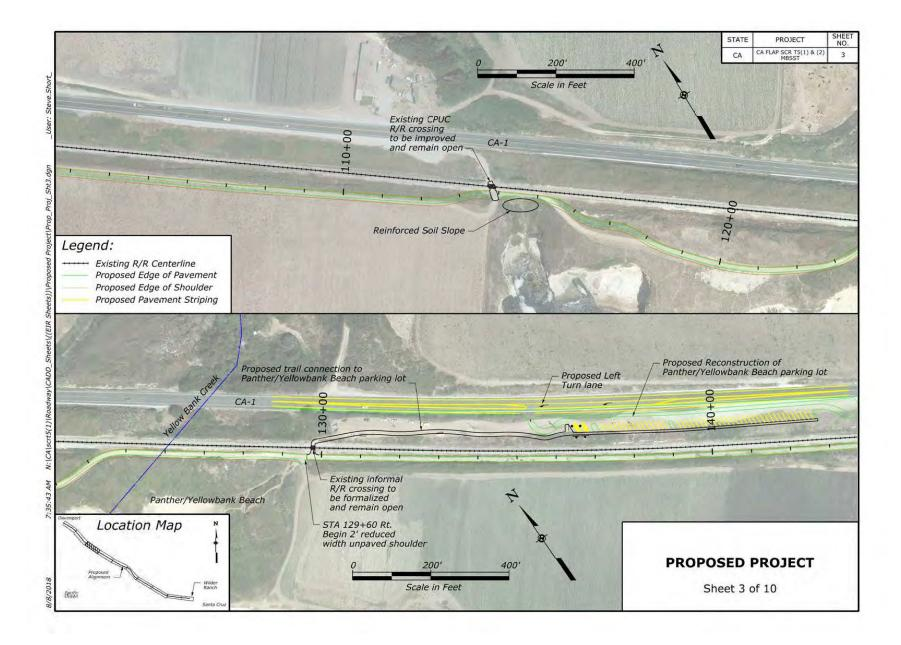
Table 2-3: Permits and Approvals

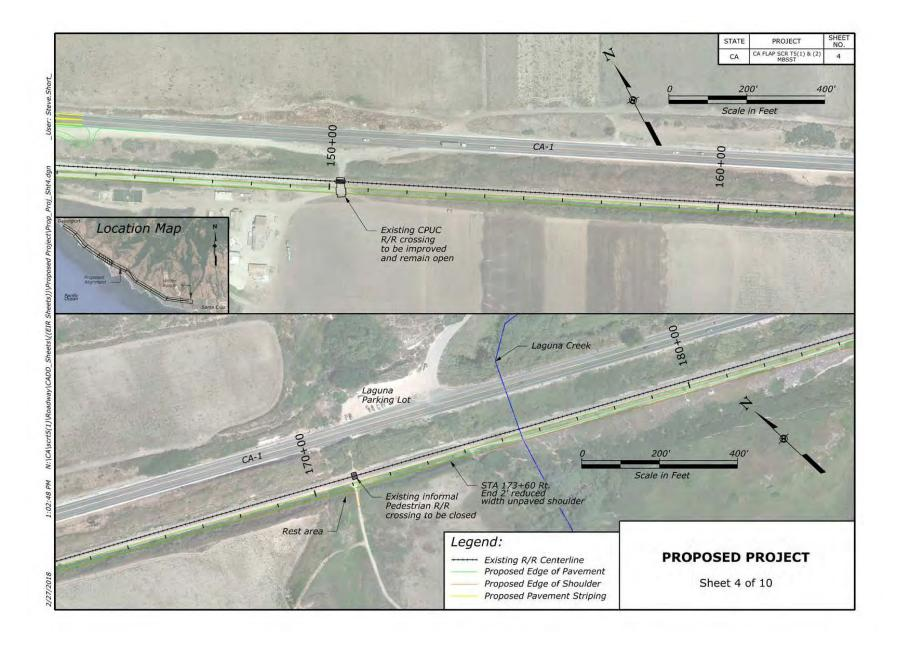
Agency	Permit/Approval
U.S. Army Corps of Engineers, San Francisco District	Nationwide 404 Permit for filling or dredging waters of the United States
U.S. Fish & Wildlife Service and National Marine Fisheries Service	Formal Endangered Species Act (ESA) Section 7 consultation for adverse effects to threatened and endangered species managed by the USFWS
	Informal ESA Section 7 consultation regarding effects to fish species managed by the National Marine Fisheries Service (NMFS)
California Coastal Commission	Consistency determination with the federally approved California Coastal Management Program, including the Coastal Act (PRC 30330, and 30400)
California Department of Fish and Wildlife	Section 1602 Streambed Alteration Agreement
California Office of Historic Preservation	Section 106 consultation for potential effects to historic resources
Central Coast Regional Water Quality Control Board	Section 401 Water Quality Certification for discharge of dredged or fill materials into waters of the United States
	Construction General Permit/Stormwater Pollution Prevention Plan for discharge of stormwater related to construction activities
California State Parks	Right of entry permit and possible easement or Operating Agreement
California Department of	Approval to construct in right-of-way and encroachment permit
Transportation	
California Public Utilities	New public rail crossing approval
Commission Rail Crossing Engineering Section	

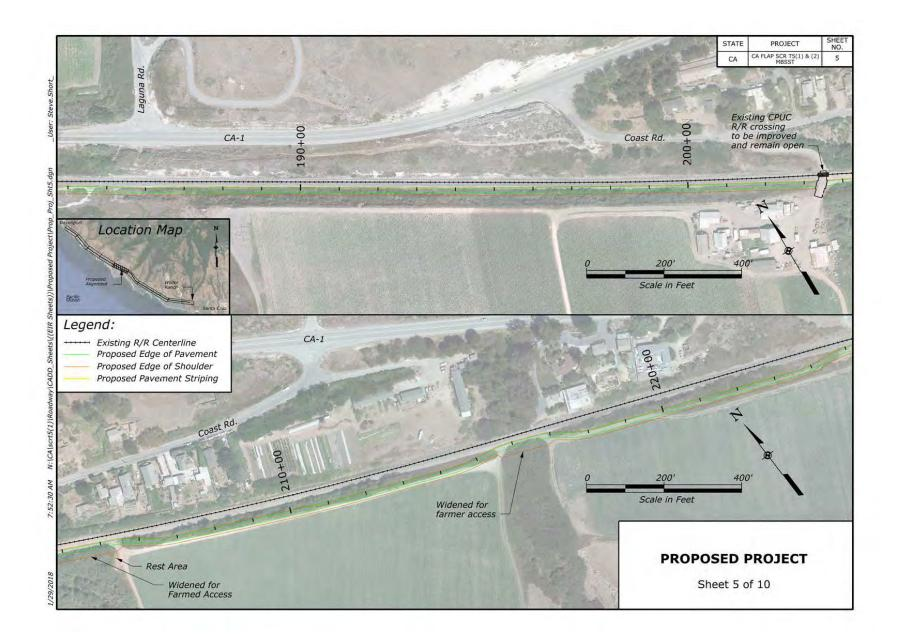
Figure 2-1 Proposed Project Alternative

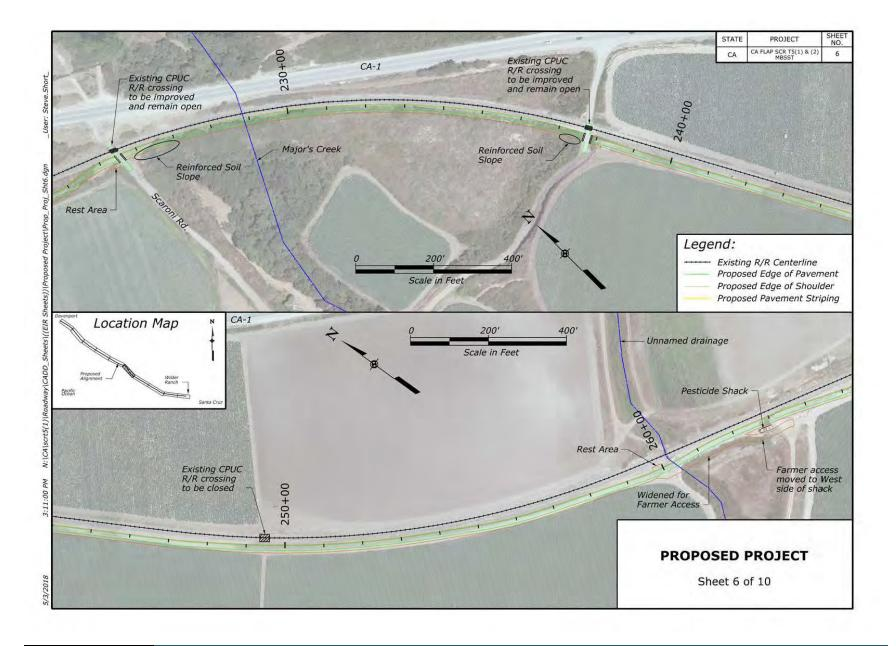


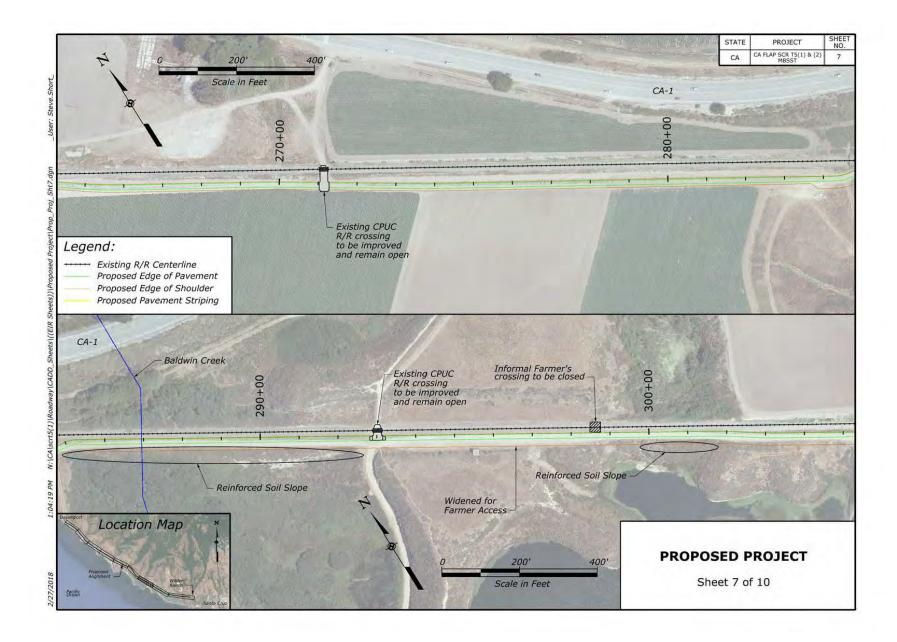


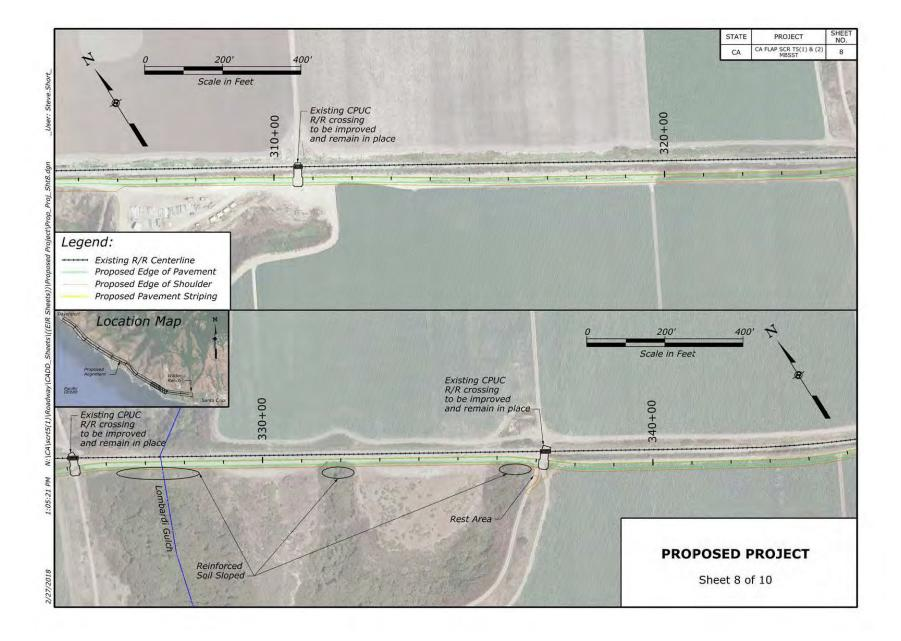


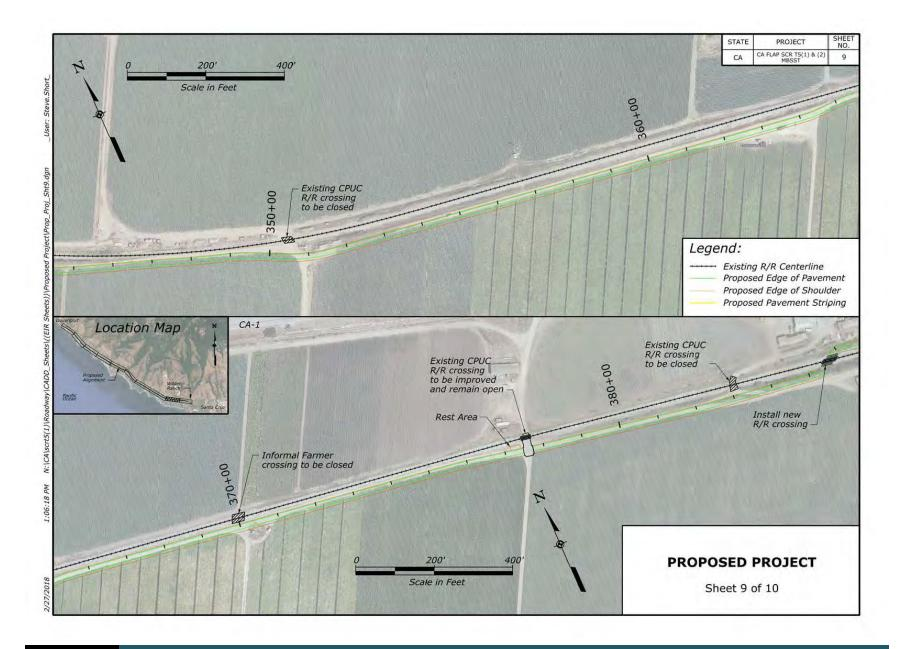


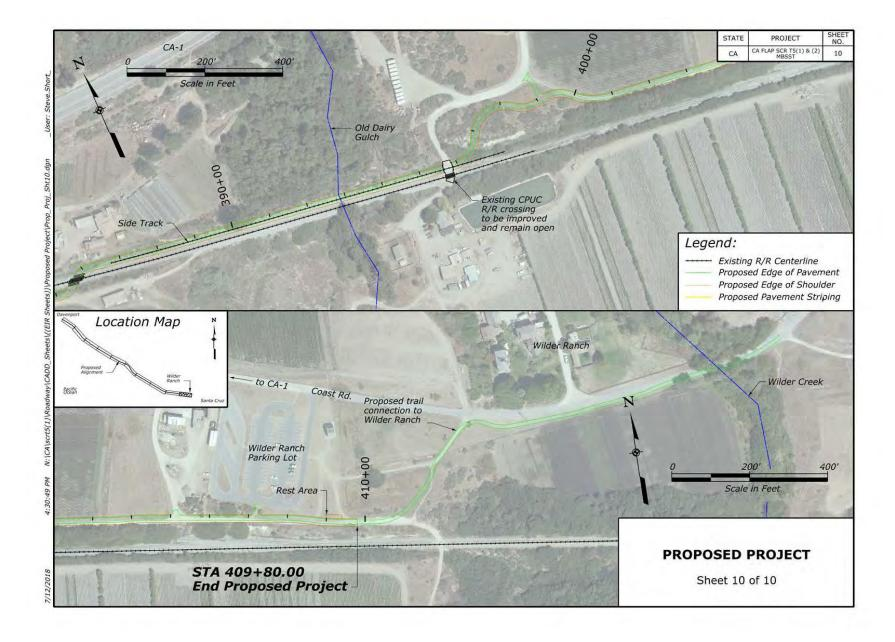












CHAPTER 3: Environmental Consequences

This chapter describes the resources that could be affected by the Action Alternative and an analysis of the impacts that are expected to result from its construction and implementation. The No Action Alternative is also analyzed as a baseline for comparison.

Under NEPA, an EA is used to determine if significant effects to the environment would result from the proposed actions. If yes, then an Environmental Impact Statement must be prepared; if no, then a Finding of No Significant Impact is prepared to document the decision of the NEPA lead agency. Under NEPA, significance is based on the context and intensity of an impact. Context refers to who and what would be affected by the action. Intensity refers to the severity of the impact. The Affected Environment sections prepared for each resource, below, describe the context. The Environmental Consequences sections analyze the intensity. Mitigation measures that may be necessary to reduce the level of impact for each resource are summarized in the resource section. Table 3-13.1 at the end of this chapter provides the detailed mitigation measures FHWA-CFLHD and the RTC have committed to implement. These measures are consistent with those identified in the North Coast Rail Trail Environmental Impact Report (NCRT EIR; RTC 2019) with the exception of BIO-8(b): Construct a Boardwalk in Coastal Dune Habitat. This measure has been removed as design changes to protect dune habitat have made it unnecessary (see Section 2.1.2.6 Slope Stabilization).

The analysis presented relies upon information and data presented in the NCRT EIR (RTC 2019). The analyses that follow incorporate a conservative worst-case scenario based on conceptual design of the Proposed Project. The level of impact reported in this EA is expected to decrease as design progresses.

A project area and individual study areas unique to each resource were defined in order to conduct the impact analyses that follow. For all resources, the project area is the construction limits of the Proposed Project, as described in Chapter 2 and depicted in Figure 2-1. Because the nature and extent of an impact differs by resource, individual study areas were defined to evaluate the existing condition and potential impact to each resource appropriately. For example, the study area for historic resources is a 50-foot wide corridor. The study area for recreation and visitor experience is defined by destinations that are served by the trail.

3.1 Resources with Negligible to No Impacts or Not Existing in the Project Area

The 1992 Regulations for Implementing the Procedural Provisions of NEPA direct federal agencies to "concentrate on the issues that are truly significant to the action in question" (40 Code of Federal Regulations [CFR] Part 1500.1(b)), "focus on significant environmental issues" (40 CFR Part 1502.1), and include "only brief discussion of other than significant issues" (40 CFR 1502.2(b)). Consideration and analysis was given to the resources listed below. The NCRT EIR (RTC 2019) impact evaluation was reviewed regarding the impact of the Proposed Project alignment on these resources. The resources either do not occur in the

project area or would have less than significant, negligible or no impacts as a result of the project. The EA includes a summary statement describing why impacts to these resources will not be analyzed further during the NEPA process.

3.1.1 Environmental Justice

FHWA projects must comply with Executive Order 12898 of February 11, 1994 titled *Federal Actions to Address Environmental Justice in Minority Populations and Low Income Populations*. This executive order strives to avoid, minimize, or mitigate disproportionately high and adverse human health and environmental effects on tribal governments, minority, or low-income populations. The actions proposed under this project are not expected to result in a disproportionately high adverse impact to any populations.

3.1.2 Air Quality

The Project corridor is located in the North Central Coast Air Basin, which is composed of Monterey, Santa Cruz, and San Benito counties. This air basin is in attainment or unclassifiable status for all federal ambient air quality standards (USEPA 2020). For state ambient air quality standards, the air basin is currently in nonattainment status for respirable particulate matter (PM_{10}), and transitional nonattainment status for ozone (CARB 2019). An area is designated transitional nonattainment if, during a single calendar year, the state standard is not exceeded more than three times at any monitoring location within the district.

Per the transportation conformity rule, trail projects are exempt from conformity with established air quality goals (40 CFR 93.126 exempt projects). Therefore, no further conformity analysis is required. No long-term air quality impacts are anticipated. The Proposed Project would not result in criteria pollutant emissions during construction or operation that would exceed Monterey Bay Area Resources District thresholds and violate any air quality standard or contribute substantially to an existing or projected air quality violation. Detailed analysis is presented in Section 3.3 of the NCRT EIR (RTC 2019).

Due to the linear nature of the Proposed Project and rural nature of the project area, very few existing receptors would be located within a few hundred feet of the active construction area or planned restroom facilities. The Proposed Project would maintain distance between planned construction activities and any sensitive receptors, and involve frequent cleaning of restroom tank facilities that would reduce potential emissions.

3.1.3 Floodplains

The Federal Emergency Management Agency (FEMA) establishes base flood heights for the 100-year flood zone. The 100-year flood zone is defined as the area that could be inundated by a flood that has a 1-percent probability of occurring in any given year, or once every 100 years. The proposed trail alignment is crossed by a 100-year flood hazard zone, referred to as Zone A, in five locations (FEMA 2018). Starting from the southern terminus of the Project alignment, the first two 100-year flood hazard zones are associated with unnamed streams, the third with Baldwin Creek, the fourth with Majors Creek, and the fifth with Laguna Creek. A very small area in the northernmost portion of the Project corridor is either directly adjacent to or slightly in a 100-year flood hazard zone, with defined base flood elevations ("Zone AE") associated with San Vicente Creek.

Proposed Project infrastructure with the potential to impede or redirect flood flows would be limited to the paved trail with associated trail bed fill material, where necessary, and stormwater culverts. These improvements would not substantially alter the drainage patterns in the 100-year floodplains. All of these 100-year floodplains are associated with drainages that are channeled into culverts beneath the Proposed Project alignment through tunnels drilled through the Santa Cruz Mudstone. All of the floodplains are already traversed by Highway 1 and the existing railroad bench. The addition of a paved trail with associated trail bed fill material, where necessary, would not substantially impede or redirect flood flows compared to existing conditions.

3.1.4 Land Use and Planning

The project alignment extends through agricultural, open space, and recreational lands owned and managed by the Santa Cruz RTC and California State Parks, with a small portion under private ownership. Although the Proposed Project is exempt from local land use planning policies and regulations because it is largely a Federally-funded and constructed project, implementation would generally support the goals, objectives, and policies identified in the Santa Cruz County General Plan and Local Coastal Plan (1994), Monterey Bay Sanctuary Scenic Trail Master Plan (RTC 2014), and Santa Cruz County North Coast Beaches Unified Plan (1990).

The Proposed Project would extend through open space and agricultural land, including dispersed rural residences, but it would not extend through nor physically divide an established community. The impacts that the Proposed Project would have on agricultural land use is discussed in Section 3.3, *Agricultural Resources*, of this EA.

3.1.5 Noise

23 CFR 772 provides procedures for preparing operational and construction noise studies and evaluating noise abatement considered for federal and federal-aid highway projects. Under 23 CFR 772.7, projects are categorized as Type I, Type II, or Type III projects. FHWA defines a Type I project as a proposed federal or federal-aid highway project for the construction of a highway on a new location, or the physical alteration of an existing highway that significantly changes either the horizontal or vertical alignment, or increases the number of through-traffic lanes. A Type II project is a noise barrier retrofit project that involves no changes to highway capacity or alignment. A Type III project is a project that does not meet the classifications of a Type I or Type II project.

This project is considered a Type III project because it is a trail project that would not alter the vertical or horizontal alignment of the existing roadway, and no additional traffic lanes would be provided. Therefore, the Proposed Project would not result in significant traffic noise impacts, and no long-term operational noise abatement is considered.

Land uses in the project area and vicinity are predominantly rural supporting agricultural and recreation. The main sources of noise are from vehicular traffic along Highway 1 and agricultural activities. The Proposed Project involves the construction of a bike trail and would not increase the capacity of a roadway. Overall the impacts associated with noise associated with the Proposed Project would be less than significant.

During construction, noise would be generated from the short-term use of equipment such as excavators, compressors, generators, and trucks, and diesel-powered earth-moving equipment, such as dump trucks and bulldozers, and back-up alarms on certain equipment. Best management practices would be implemented to reduce construction noise, such as, construction work will be limited to daytime hours (one-half hour after sunrise to one-half hour before sunset) and muffling equipment.

Operation of the Proposed Project would not expose people to or generate excessive noise levels. Operational noise along the proposed trail alignment may include the sound of trail users talking and maintenance workers collecting garbage or maintaining project features, but would be minimal and intermittent.

The project would generate local traffic and trail users which could increase ambient noise levels. However, traffic noise modeling as presented in *Section 3.11* of the NCRT EIR (RTC 2019) indicated that project related traffic would not be substantial and noise generated from trail use would be minimal.

3.1.6 Right-of-Way

The majority of the Proposed Project is within lands owned by Santa Cruz RTC and California State Parks. The Proposed Project alignment could require an easement or transfer of lands from California State Parks to the RTC. The Proposed Project may also require the RTC to acquire additional property along the Proposed alignment. Technical experts continue to investigate the boundaries of RTC's property ownership in the Proposed alignment. The acquisition of right-of-way as needed to construct the Proposed trail would be completed prior to construction. It should be noted that obtaining property rights after the NEPA process is typical for government projects.

3.1.7 Section 6(f) Properties

Section 6(f) of the Land and Water Conservation Act requires that the conversion of lands or facilities acquired with Land and Water Conservation Act funds be coordinated with the Department of Interior. Usually replacement in kind is required. No lands that meet these criteria were identified within the study area.

3.1.8 Utilities

The Proposed Project would involve the construction of restrooms which would include either waterless vault toilets or flush toilets. However, wastewater generated by the Proposed Project would not exceed existing capacity of receiving wastewater treatment facilities. Assuming that the Davenport Beach parking lot restroom is connected to the existing Davenport County Sanitation District (DCSD) wastewater infrastructure, wastewater would ultimately be disposed of at the DCSD wastewater treatment plant in Davenport. According to the NCRT EIR (RTC 2019), the Proposed Project would not exceed the treatment capacity of the applicable receiving facility. See Section 3.16 of the NCRT EIR (RTC 2019) for additional details.

Existing surface and subsurface utilities in the project area include active and abandoned railroad communication cables, signal and communication boxes, fiber-optic cables, water and sewer lines, telephone lines, agricultural irrigation lines, and a natural gas line. Conflicts with existing utilities will be minimized in design to the extent practicable.

Disruption of infrastructure and facility operations would be avoided in large part because the Proposed Project would not require extensive excavation activities. Coordination will continue with farmers and utility providers to ensure all conflicts are identified in design and any necessary utility relocations are scheduled to minimize potential service disruptions.

3.1.9 Wild and Scenic Rivers

No rivers officially designated as wild, scenic, or recreational exist within the project study area.

3.2 Aesthetic and Visual Resources

This section describes impacts to visual and aesthetic resources expected from implementation of the No Action and Proposed Project. Visual or aesthetic resources are generally defined as the natural and built features of the landscape that can be seen. The features, or visual resources, contribute to the public's experience and appreciation of the environment. The NCRT EIR (RTC 2019) evaluated the impacts of the Proposed Project on Scenic Vistas and Scenic Resources and found impacts to be less than significant and therefore will not be discussed further. The reader is referred to Section 3.1 in the NCRT EIR for a discussion of those aspects of the resource. The evaluation in the EA focuses on the impacts to visual character.

3.2.1 Regulatory Setting

NEPA establishes that the federal government use all practicable means to ensure for all Americans safe, healthful, productive, and aesthetically and culturally pleasing surroundings (42 United States Code [USC] 4331[b][2]). To further emphasize this point, in its implementation of NEPA (23 USC 109[h]), FHWA directs that final decisions on projects are to be made in the best overall public interest, taking into account adverse environmental impacts, including the destruction or disruption of aesthetic values.

3.2.2 Affected Environment

3.2.2.1 Visual Character

The Project area is located in unincorporated northern Santa Cruz County along the Pacific Ocean coastline. The trail alignment is a part of a rural coastal plain, that extends northward from the City of Santa Cruz in Santa Cruz County to the City of Half Moon Bay in San Mateo County. The trail corridor setting is characterized by agricultural fields, natural open space, and small unincorporated communities interspersed along Highway 1.

The 7.5-mile Project area is part of the Santa Cruz Branch Rail Line corridor, which is parallel to and southwest of Highway 1 between the unincorporated community of Davenport on the north and Wilder Ranch State Park on the south. Both built and natural features are contributing elements to the corridor's visual character. The corridor setting is characterized by agricultural fields, natural open space and rural residential structures. These foreground features are backed by dramatic views of the Pacific Ocean to the south and forested ridgelines to the north of the corridor. **Figure 3.2-2** through **Figure 3.2-5**

include photographs taken in December 2017 of existing conditions in the corridor, including important built and natural features. Figure 3.2-1a and Figure 3.2-1b show the locations where these photographs were taken.

Built features and modifications to the natural environment near the corridor include the railroad line itself, the graded railroad corridor, agricultural structures, paved and unpaved parking areas, Highway 1, and unpaved trails between the highway and coastal bluffs (hereinafter called coastal bluff trails). As described in Section 3.9, *Recreation*, these California Coastal Trails are part of the Coast Dairies property, which is part of Wilder Ranch State Park.

Portions of the corridor are below-grade with steep embankments on either side, especially at the Davenport parking lot (refer to Photograph 2) and Panther/Yellowbank Beach. Other portions of the corridor are raised above-grade on an embankment, such as at Davenport Beach and Bonny Doon Beach (refer to Photograph 4). The southern portion of the corridor (south of Scaroni Road) is largely at-grade with surrounding agricultural fields and natural open space (refer to photographs 6 and 7). Embankments bounding the rail corridor are covered with shrubs and ruderal vegetation, with occasional rock outcroppings. In addition, industrial structures at the Davenport Cement Plant, as well as other residential and commercial structures in the Davenport community, are prominent background features in the northern section of the corridor (see background of Photograph 4).

Several parking areas on the coastal side of Highway 1 provide public access to unpaved trails that cross the corridor and lead to coastal recreation areas in Wilder Ranch State Park and the Coast Dairies property, especially at Davenport, Bonny Doon Beach, Panther/Yellowbank Beach, Four Mile Beach, and Wilder Ranch State Park. While the parking lots at Bonny Doon Beach and Wilder Ranch State Park are paved (refer to Photograph 4), the other parking areas have an unpaved, compacted dirt surfaces (refer to Photograph 1).

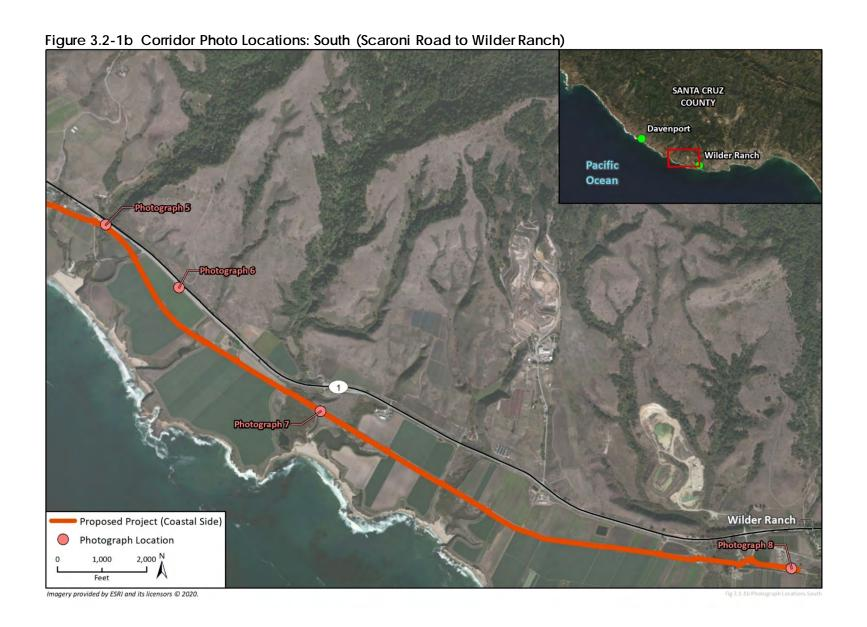
Highway 1, which generally has two lanes in the Project area, is located adjacent to the rail corridor for approximately three miles from Davenport to Coast Road, and within approximately 0.2 mile of the southern 2 miles of the corridor.

Natural features also strongly contribute to the corridor's visual character. The rail corridor is surrounded by a varied landscape of natural open space, coastal bluffs, beaches, and agricultural lands. The corridor has a high overall degree of visual quality because of its proximity to natural and agricultural resources.

3.2.3 Environmental Consequences

The assessment of impacts to scenic vistas, scenic resources, and visual character involves qualitative analysis that is inherently subjective in nature. Different viewers react to viewsheds and aesthetic conditions differently. Depending on the extent to which a project's presence would alter the perceived visual character and quality of the environment, a visual or aesthetic impact may occur.









Photograph 1. Unpaved parking lot at northern end of the proposed trail in Davenport, looking northwest from the shoulder of Highway 1



Photograph 2. Northern end of rail corridor below steep embankment, looking northwest

Figure 3.2-3 Corridor Photos: Shark Fin Cove to Bonny Doon Beach



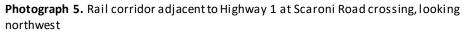
Photograph 3. Shark Fin Cove, looking southwest from rail corridor



Photograph 4. Bonny Doon Beach parking lot on Highway 1 looking northwest, with rail corridor above the embankment to the left



Figure 3.2-4 Corridor Photos: Scaroni Road toward Four Mile Beach





Photograph 6. Shoulder of Highway 1 southeast of Scaroni Road, looking west toward rail corridor

Figure 3.2-5 Corridor Photos: Four Mile Beach to Wilder Ranch State Park



Photograph 7. Rail corridor at crossing with unpaved trail to Four Mile Beach, looking northwest



Photograph 8. Southern end of Project alignment, looking south from parking lot at Wilder Ranch State Park

This analysis compares existing visual conditions in the vicinity of the Project area to those anticipated after implementation of the proposed trail. The Project area was observed and photographed along with its surrounding context.

To demonstrate the visual change caused by the Proposed Project, visual simulations were created at two viewpoints on the Project corridor: Bonny Doon Beach (Photograph 4 location on Figure 3.1-1a) and Highway 1 at Scaroni Road (Photograph 5 location on Figure 3.1-1b). The visual simulations are based on a computer-generated 3D model of the Proposed Project at each selected location.

The visual impact analysis also considers mitigating design guidelines in the MBSST Network Master Plan (RTC 2014) that would be incorporated into the trail alignments. Such design features include open visibility trail fencing; a uniform sign design and logo theme; and daily maintenance.

3.2.3.1 No Action Alternative

Under the No Action Alternative, the rail trail would not be constructed. The current visual character and quality of the rail corridor and surrounding lands, between Highway 1 and the coastline, would remain in current conditions. There would be no construction-related visual impacts. There would be no new trail or alterations to the parking areas that would alter scenic views. Thus, there would be no long-term impact to aesthetics within the study area under this alternative.

3.2.3.2 Proposed Project Alternative

During the anticipated 12-month construction period for the Proposed Project, activities associated with vegetation removal, grading, slope reinforcement, paving, and installation of trail amenities would affect visual character in the corridor. Temporary construction activities, where visible from public viewpoints, would degrade the scenic character of the Project corridor. Because of the temporary and short duration of construction, the impact on the visual character and quality of the rail corridor and surrounding area would be less than significant.

Visual Character and Quality

Once constructed and in use, the proposed parking lot improvements, trail, and slope stabilization would alter the visual character of the Project area over the long term.

The existing unpaved parking areas at Davenport Beach (Figure 3.1-2, Photograph 1) and Panther/Yellow bank Beach would be paved and include new trash/recycling containers, bike racks, benches, access path to the proposed trail, and restroom facility in a prefabricated structure. The asphalt pavement and restroom building in particular would change the visual character from an unpaved, informal/rustic parking area to a more formal lot with less rural character. These visual changes would be visible to users of the parking lot, motorists on the adjacent Highway 1, and residents, workers and visitors in Davenport. However, parking lot improvements would not substantially affect existing scenic views of coastal resources from Highway 1 at either location because new restroom facilities would minimally obstruct existing ocean views.

Installation of a new 7.5-mile trail on the coastal side of the rail line would have a minor effect on the visual character of the rail corridor and adjacent lands. The loss of vegetation in the corridor and addition of a paved trail would not substantially alter the corridor's appearance. In addition, as described in Section 2.1.2, *Action Alternative (Proposed Project)*, areas temporarily disturbed by construction activities would be revegetated with native species.

Fencing associated with the proposed trail would not substantially alter coastal and agricultural views across the Project corridor because of intervening topography and vegetation on the inland side of the existing rail line. In addition, fencing along the trail would be designed to allow open visibility of the surrounding landscape and designed to be context sensitive. Therefore, the proposed fencing would not substantially degrade visual quality.

Cut-and-fill and slope stabilization required for trail construction also would affect the corridor's visual character. The existing railway bench would need to be widened by cutting or filling to support the trail. In these locations, retaining walls or fill would be used, depending on the steepness of the existing slopes and any sensitive resources in the area. As described in Section 2.1.2, *Action Alternative (Proposed Project)*, walls would be designed to blend into the environment to the greatest extent feasible; and where walls or embankments are able to be vegetated, native vegetation would be planted. In some areas where the corridor extends through a cut (i.e., high slopes on either side), the trail would follow the higher grade on the coastal side when possible to minimize cutting into the slope and to provide coastal views. These design features for the rail bed and adjacent slopes would minimize visual changes from re-contouring of the existing grade.

At the eroding bluff near Davenport, slope stabilization would be visible from the coastal bluff trail in the area and from the beach itself. This stabilization would involve either a retaining wall or added fill on the embankment. The coastal armoring would introduce an artificial structure that alters the natural appearance of the bluffs facing Davenport Beach, which would be visible to beachgoers. Therefore, cut-and-fill and slope stabilization would have an adverse effect on visual character or quality.

The Proposed Project would also involve installation of trail amenities in the form of benches, bike racks, trash/recycling containers, and informational and interpretive signs. As described in Section 2.1.2, *Action Alternative (Proposed Project)*, most of these trail amenities would be located in the three parking lots. New signs would be installed both in the parking lots adjacent to Highway 1 and would not be large enough to obstruct existing scenic views of coastal resources or to substantially alter the existing visual character. Although trail users could deface trail amenities, temporarily degrading visual quality in the area, routine maintenance would reduce this impact. Therefore, trail amenities would not have a long-term adverse effect on visual character or quality.

The Proposed Project, including the new trail and relatively minor structural improvements, would in large part be visually compatible with the coastal bluff and agricultural character of the vicinity. However, armoring of the coastal bluff at Davenport Beach would alter its natural appearance. With mitigation, the impact of the Proposed Project would be less than significant.

3.2.4 Avoidance, Minimization, and/or Mitigation Measures

The following measure will be implemented to reduce the potential for aesthetic and visual resource impacts. The full description of the *Proposed Project* avoidance, minimization, and/or mitigation measures is provided in Table 3.13-1.

Mitigation Measure AES-3: Minimize Artificial Appearance of Coastal Armoring

3.3 Agricultural Resources

This section describes agricultural resources within the study area. The study area includes the construction limits of the Proposed Project (i.e., the project area).

3.3.1 Regulatory Setting

3.3.1.1 FEDERAL

Farmland Protection Policy Act

NEPA and the Farmland Protection Policy Act (FPPA, 7 United States Code [USC] 4201-4209; and its regulations, 7 CFR Part 658) require federal agencies, such as FHWA, to coordinate with NRCS if their activities may irreversibly convert farmland (directly or indirectly) to nonagricultural use. For purposes of the FPPA, farmland includes prime farmland, unique farmland, and land of statewide or local importance. Farmland subject to FPPA requirements does not have to be currently used for cropland; it can be forestland, pastureland, or cropland. The California Department of Conservation (CDC) Farmland Mapping and Monitoring Program (FMMP) defines and maps farmlands of statewide importance. Coordination with the NRCS for this project is on-going and will be completed prior to issuance of a decision document.

CFR Title 21 Part 112

There are numerous federal regulations outlining the responsibilities of agricultural producers to ensure food safety. The CFR Title 21 Part 112 outlines the standards for growing, harvesting, packing, and holding produce for human consumption. Key relevant provisions include the requirement that producers take appropriate measures to minimize the risk of serious adverse health consequences or death from the use of, or exposure to, covered produce (Section 112.11); that operators make visitors aware of policies and procedures to protect covered produce and food contact services from contamination by people and take all steps reasonably necessary to ensure that visitors comply with such policies and procedures, and make toilet and hand-washing facilities accessible to visitors (Section 112.33); and that operators provide personnel with adequate, readily accessible toilet facilities, including those readily accessible to growing areas during harvest activities, and that toilet facilities be designed, located, and maintained to prevent contamination of covered produce, food contact surfaces, and water distribution systems (Section 112.129).

Food Safety Modernization Act

The Food Safety Modernization Act (FSMA) of 2011 granted the Food and Drug Administration (FDA) new authorities to regulate the way foods are grown, harvested, and processed. Under FSMA, the FDA is mandated to establish science-based, minimum standards for the safe growing, harvesting, packing, and holding of produce on farms to minimize contamination that could cause serious adverse health consequences or death. On January 29, 2018, the United States Department of Agriculture (USDA) published Sect. 105 Standards for Produce Safety of the FSMA. This update to the FSMA sets standards for the food safety in production of ground crops. Farmers are required under this law to monitor water and soil quality, assess fields for the signs of domestic and wild animal intrusions, and take all necessary measures to identify and not harvest produce that is likely contaminated.

Organic Foods Production Act

The Organic Foods Production Act of 1990 authorized a National Organic Program to be housed within the USDA Agricultural Marketing Service (AMS). The National Organic Program is the regulatory program responsible for developing national standards for organically-produced agricultural products. The USDA organic seal is used to assure consumers that a product has met the organic standards established by the NOP.

3.3.1.2 STATE

California Land Conservation Act of 1965 (Williamson Act)

The California Land Conservation Act, better known as the Williamson Act, provides incentives to landowners through reduced property taxes to protect agricultural and open space land from conversion to other uses (CA Department of Conservation 2014).

Participation in this program is voluntary, requiring 100 contiguous acres of agricultural land under one or more ownerships to file an application for agricultural preserve status. After an agricultural preserve has been established, the land in the preserve is automatically restricted to agricultural and agriculturally compatible uses, and the landowners may enter into a Williamson Act land use contract. The land may also be subject to agricultural rezoning.

Williamson Act lands in the vicinity are located east of Highway 1, and therefore do not overlap with the Proposed Project alignment.

California Right to Farm Act

The California Right to Farm Act (California Civil Code Section 3482.5) details that a farming activity cannot be a public nuisance if all of the following factors are met:

- The activity is in support of the production of an agricultural commodity
- The agricultural activity is commercial in nature
- The activity is conducted "in a manner consistent with proper and accepted customs and standards as established and followed by similar agricultural operations in the same locality"
- The farming activity must have been in operation for at least three years
- The farming activity was not a nuisance at the time it began

The California Right to Farm Act does not require best management practices; rather it allows adherence to accepted customs and practices. In addition, the statute specifically states that the Act prevails over any contrary provision of a city or county ordinance or regulation, but does allow cities and counties to require disclosures be given to prospective home buyers that a dwelling is situated in near an agricultural operation.

California Organic Food and Farming Act

The California Organic Food and Farming Act (COFFA) was signed by the governor in 2016. COFFA updated California's State Organic Program (SOP) fee schedule and streamlined the organic registration process. The SOP supports the National Organic Program. COFFA ensures that SOP processes stay up to date and aligned with National Organic Program processes. By reducing the fees and paperwork associated with organic registration, COFFA supports organic farmers and facilitates growth of organic agriculture in California.

Pesticide Application

The California Department of Pesticide Regulation (DPR) is charged with protecting human health and the environment by regulating pesticide sales and use, and by fostering reducerisk pest management. DPR regulates pesticides under a comprehensive program that encompasses enforcement of pesticide use in agricultural and urban environments. DPR oversees a multi-tiered enforcement infrastructure and is vested by the U.S. Environmental Protection Agency with primary responsibility to enforce federal pesticide laws in California. DPR directs and oversees the County Agricultural Commissioner's office, which carries out and enforces pesticide and environmental laws and regulations locally, including enforcement for the Department of Consumer Affairs' Structural Pest Control Board. Many DPR programs stress a least-toxic approach to pest management and promote risk reduction through information, encouragement, incentives, and community-based problem solving (DPR 2013).

California Code of Regulations (CCR) Title 3 Section 6762(c) (Field Work during Pesticide Application) prohibits any person, other than the persons making the pesticide application, to enter or remain in a treated area of field during pesticide application. Furthermore, this section defines "exclusion zones" for application.

The California Food and Agriculture Code requires documentation and reporting of pesticide use for agricultural and non-agricultural use. Section 12972 requires that the use of any pesticide by any person be in such a manner as to prevent substantial drift into non-target areas. Article 15 of the Pesticide Contamination Prevention Act prohibits use of pesticides known to contaminate groundwater supplies, and includes specific provisions allowing the DPR to monitor groundwater contamination in rural agricultural areas.

State Parks Agricultural Leases

The State of California, acting by and through the Department of Parks and Recreation (CDPR), leases land to farmers in Santa Cruz County. Such leases allow farmers to engage in specified agricultural activities over a number of years. Farmers pay rent and fees to CDPR and agree to various responsibilities and conditions related to stewardship of the

land. In addition to terms stipulated by the lease agreement, additional standard practices have developed over time. Several practices related to protecting the public from pesticide exposure have been informally agreed-upon by leasing farmers, including the following:

- Establishment of buffers between public trails and agricultural lease lands sufficient to protect trail users
- Timing pesticide applications to prevent impacts to the recreating public in accordance with Department of Pesticide Regulation
- Display of temporary signs when spraying within areas leased from CDPR

3.3.2 Affected Environment

3.3.2.1 Overview of Agriculture in Santa Cruz County

Agriculture has historically played an important role in Santa Cruz County, and it continues to continue as a major economic sector. In 2016, Santa Cruz County's gross agricultural production totaled \$637.3 million (Santa Cruz County Agricultural Commissioner 2016). In 2013, agricultural activities directly and indirectly provided approximately 11,000 jobs in Santa Cruz County (Santa Cruz County Agricultural Commissioner 2013). Direct employment in agriculture amounts to 4.5 percent of all jobs in the County.

The California Department of Conservation identifies and designates important farmlands throughout the state as part of its Farmland Mapping and Monitoring Program (FMMP). The FMMP rating system classifies farmland as prime farmland, unique land, land of statewide or local importance, grazing land, urban and built-up land, and other land.

With regards to Important Farmland, Santa Cruz County has approximately 13,688 acres of Prime Farmland, 2,404 acres of Farmland of Statewide Importance, and 3,554 acres of Unique Farmland (DOC 2014). The majority of this Important Farmland is located in the southeast portion of the county, in the Pajaro River Valley surrounding Watsonville.

Santa Cruz County has a large concentration of organic farms. There are more than 100 organic growers in Santa Cruz County with over 4,000 acres in organic crops. These crops represent approximately 18 percent (6,859 acres) of total agricultural land and have an estimated value of over \$115.5 million (Santa Cruz County Agricultural Commissioner 2016).

3.3.2.2 Existing Farmland

The Proposed trail alignment runs adjacent to agricultural land for approximately 4.7 miles of the 7.5-mile length of the trail, or approximately 62.7 percent of the alignment. Crops produced along the alignment include pumpkins, berries, kiwis, artichokes, broccoli, cauliflower, peas, Brussels sprouts, celery, beets, leeks, citrus, radicchio, herbs and edible flowers (Swanton Berry Farm 2018; Jacobs Farm 2018; Rodoni Farms 2015). Farming occurs primarily on State Parks land under agricultural ground leases between the Department of Parks and Recreation and agricultural operators. Some farming also occurs within the RTC-owned rail corridor right-of-way (ROW) without agreement between the RTC and agricultural operators. Figure 3.3-1a and Figure 3.3-1b depicting the FMMP classifications near the Project corridor). Table 3.3-1 lists the acreage of each FMMP designation in the Proposed Project alignment. These demonstrate that land adjacent to the alignment is

primarily made up of FMMP- designated Other Land, followed by Farmland of Statewide Importance, Prime Farmland, and Grazing Land.

Some of these areas are within RTC-owned ROW and being farmed without a formal agreement by the RTC; the RTC, via the MBSST Master Plan and other agreements, intends to utilize this corridor for public benefit. Therefore, even portions of the Important Farmland that are actively farmed may not be feasibly farmed in the future.

Based on the analysis presented above, direct conversion of Important Farmland – whether including all designated Important Farmland or only those areas actively farmed – would not be considered substantial. Therefore, the impact of the Proposed Project would be **less than significant.**

Under NEPA, there is no mitigation required when an impact is found to be less than significant. In the NCRT EIR (RTC 2019), the RTC committed to mitigation due to the importance of this resource to the community. Mitigation Measure AG-1 would be implemented to offset the loss of Important Farmland that is actively farmed within the Proposed Project footprint. RTC would be responsible for implementing this mitigation measure.

Conflicts on Agricultural Operations

The Proposed Project alignment contains a total of 7.3 acres of Important Farmland.

Table 3.3-1 FMMP Designations in the Project Corridor

	•
	Acres
	Proposed Project
Designation	
Prime Farmland	2.3
Farmland of Statewide Importance	4.4
Unique Farmland	0.6
Farmland of Local Importance	0.0
Grazing Land	2.1
Urban and Built-Up Land	0.2
OtherLand	8.8
Total	18.4
Important Farmland Total	7.3

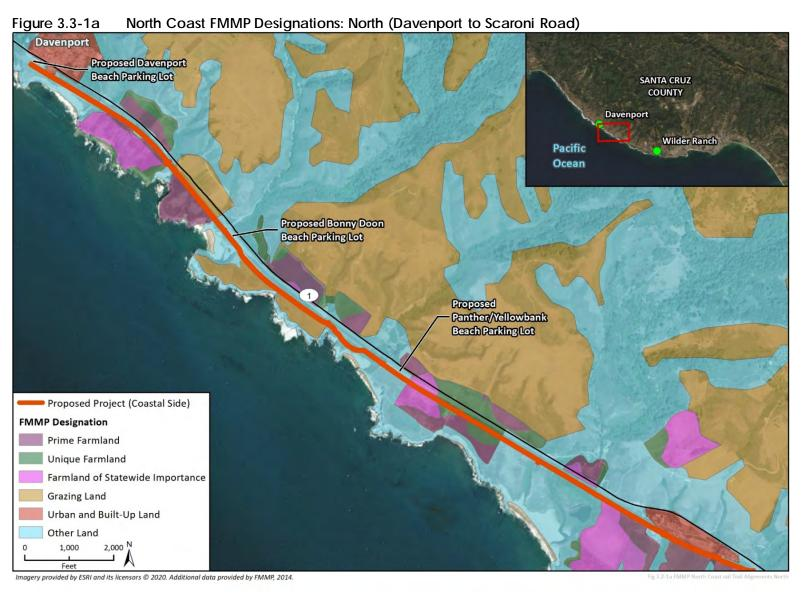
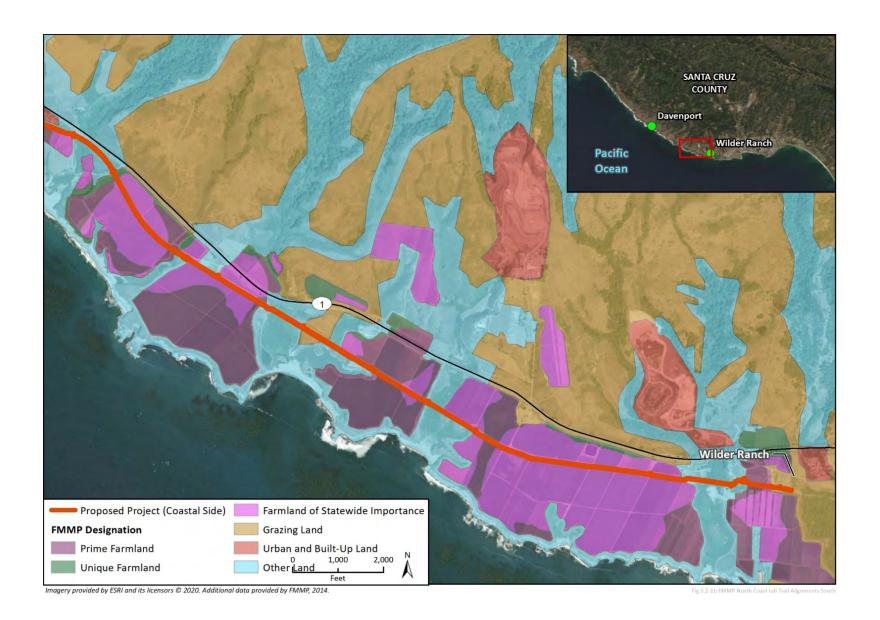


Figure 3.3-1b North Coast FMMP Designations: South (Scaroni Road to Wilder Ranch)



3.3.2.3 Farm Infrastructure

Farm infrastructure typically includes irrigation and drainage systems, farm access roads that often surround the farmed parcels, storage structures such as silos and barns, power distribution systems, and residences. Agricultural land adjacent to the Project corridor include all of these types of infrastructure, while some irrigation systems components (water lines and pump houses), farm access roads, and power lines are located in or immediately adjacent to the Project alignment itself.

Approximately 3.4 miles (47 percent) of the Proposed Project alignment is along existing farm roads adjacent to the rail line. In addition, numerous farm roads in the North Coast area cross the existing rail line. Existing agricultural roads in the Project vicinity are used by large farm equipment (ring rollers, land planes, plows, tractors, and pesticide trailers), farm trucks, and personal vehicles. According to the North Coast Farmers, farm vehicle trips at some existing rail crossings can exceed 300 trips per day (North Coast Farmers 2017).

3.3.2.4 Pesticide Use

Pesticides are an important component of integrated pest management programs used by agricultural operations, for both organic and conventional farming. The term pesticide covers a wide range of compounds including insecticides, fungicides, herbicides, rodenticides, plant growth regulators, and others. Properly applied, pesticides contribute to higher agricultural yields and improved product quality by controlling weeds, insects, and plant pathogens. All pesticides must be applied in accordance with the pesticide label. Specific regulations pertaining to pesticide application are provided in the NCRT EIR Section 3.2.1, *Regulatory Setting*.

Pesticide Use Records (PUR) for the North Coast area from November 2012 to November 2017 were obtained from the Agricultural Commissioner's office and are included in the NCRT EIR Appendix E (RTC 2019; Santa Cruz County Agricultural Commissioner 2017a). These records show that pesticides were applied 4,242 times over this five-year period, with approximately 95 percent of these being ground applications. Over half of pesticide applications between 2012 and 2017 occurred during the three-month period of July, August, and September, and 88 percent occurred between May and October. Over 140 different pesticides were applied during this period.

The only fumigant applied in the North Coast area during this period was Telone II, which comprises approximately 4.8 percent of the area's pesticide application between 2012 and 2017. Telone II is a multi-purpose liquid fumigant for pre-plant treatment of soil to control plant parasites and to help manage certain soil borne diseases in cropland (Dow AgroSciences 2012). Telone II's active ingredient is 1,3-dichloropropene (1,3-D), a restricted use pesticide due to high acute inhalation toxicity and carcinogenicity. Telone II is applied to brussels sprouts along the Project corridor during the late spring and early summer, March through June. The potential health effects of 1,3-D are discussed in Section 3.6, *Hazards and Hazardous Materials*, of this EA.

Pesticide exposure occurs through ingestion, inhalation, and dermal contact. Volatilization is the process in which a substance evaporates and disperses in vapor. Pesticide volatilization, or pesticide drift, is the movement of pesticide vapors through air. The extent of volatilization that occurs following application of a pesticide is influenced by the

properties of the pesticide, the properties of the soil, meteorological conditions, and agricultural methods (EPA 2017).

Pesticide drift can transfer pesticides off-site as droplets, dust, or vapors, leading to accidental exposure to people, animals, plants, and property. It is recommended that pesticide application be avoided during fog conditions (National Pesticide Information Center 2017). Fog conditions are conducive to pesticide drift, as vapor with pesticide can move offsite like fog or with fog and be deposited offsite (North Dakota State University 2017).

3.3.3 Environmental Consequences

3.3.3.1 No Action Alternative

Under the No Action Alternative, current agricultural practices along and adjacent to the rail corridor would continue, with no conversion of Important Farmland from active agriculture to non-agricultural use and thus no net loss of Important Farmland. Additionally, there would be no disruption to farm-related infrastructure from construction and no new or additional conflicts between agricultural operations and trail users. Any ongoing conflicts, between agricultural operations and people crossing the rail corridor and using the existing trails to access the beaches and coastal bluffs, are expected to continue similar to existing conditions. The impact to agricultural resources would be less than significant.

3.3.3.2 Proposed Project Alternative

Conversion of Farmland

The Proposed Project would include land clearing, grading, and construction of a 7.5-mile multi-use trail made up of a 12-foot wide paved path with a parallel unpaved path and shoulder. These improvements would directly convert 7.3 acres of Important Farmland in the Proposed Project alignment to a non-agricultural use.

In locations where the alignment would follow existing farm roads, construction of the proposed multi-use trail may necessitate the widening of an existing farm road or creation of a new farm road adjacent to the trail to provide continued access for farming equipment. While construction of new farm roads would reduce the land area available for planted crops, farm access roads are considered an agricultural use as they directly support agricultural operations. Therefore, conversion of planted crops to farm roads outside of the Proposed Project alignment would not constitute a conversion to non-agricultural use.

Indirect conversion of farmland could occur as a result of compliance with pesticide regulations. As a result of increased public access and the need to maintain applicable exclusion zones, some farmers may voluntarily avoid spraying pesticides or even cultivating the portions of their property closest to the trail. However, reduced crop yield and/or fallowing of a portion of the cropland would not be considered a conversion to non-agricultural use. For these reasons, secondary effects of farm road construction and pesticide exclusion zones are not included in the calculation of Important Farmland conversion.

While there is no identified numeric threshold for what is considered a substantial conversion of Important Farmland, 7.3 acres of conversion over 7.5 miles of total project disturbance would not meet the definition of substantial. The minimum mapping unit size for the FMMP is 10 acres. The Important Farmland within the Proposed Project footprint is therefore too small to be mapped by the FMMP if it was part of a single property or ownership. Furthermore, this amount of Important Farmland represents approximately 0.04 percent of Important Farmland in Santa Cruz County.

Due to the linear nature of the Proposed Project, the areas designated as Important Farmland are non-contiguous and widely dispersed along a 7.5-mile corridor. Specifically, the Important Farmland that is actively farmed (totaling 1.4 to 1.5 acres, as discussed below) is spread over five different parcels and RTC-owned public ROW. Approximately two thirds of this land is within RTC-owned ROW, with the remaining 0.5 acre dispersed among five different parcels. The most actively farmed land that would be converted on any single parcel is 0.3 acre. Thus, conversion of any single area of Important Farmland along this corridor would be insubstantial and would not create a financial hardship resulting in the loss of the entire operation.

Lastly, the intent of preserving Important Farmland is to retain areas with a soil quality, growing season, and moisture supply to allow for ongoing agricultural production. One consideration for the feasibility of new or ongoing agricultural production is current and future planned use of the land. Despite the FMMP-Important Farmland designation, the areas that would be converted to non-agricultural use are within an existing rail corridor and portions of the areas contain existing rail facilities, infrastructure, or agricultural access roads, and are therefore unlikely to be cultivated in the near future. Areas within the Proposed Project footprint that are both designated as Important Farmland and actively farmed are limited. Only 1.4 to 1.5 acres of the trail alignment designated as Important Farmland would be located where crops currently exist. The Proposed Project would therefore convert a maximum of 1.5 acres of land that is both used for agricultural production and designated Important Farmland.

Trail Users Effect on Agricultural Operations

The interface of trail users and agricultural operations could result in several types of land use conflicts, affecting both agricultural resources and trail users.

Construction-Related Conflicts

During construction of the Proposed Project, construction equipment and activities may disrupt agricultural operations. For example, construction vehicles and equipment staging could restrict access to farmland, if placed in or adjacent to existing farm access roads along the existing rail line. Particularly during harvest periods, when agricultural activity is at its peak, construction vehicles and personnel within or adjacent to active cropland may hamper these activities.

Mitigation is required to limit the extent of these construction phase conflicts.

Trespassing

Development adjacent to farmland can induce a range of adverse impacts on continued farm operations. Direct physical impacts could include vandalism to farm equipment and

theft of products, as well as soil compaction which can damage crop potential. Trespassing by trail users could occur.

The Proposed Project would include the installation of fencing along the coastal side of the trail, where there is no existing natural barrier between active agricultural fields and the multi-use trail. This would deter many would-be trespassers from entering farmland. However, some trespassing would occur. Nevertheless, given the presence of fencing, trespassing and associated direct impacts to farmland would be a relatively infrequent occurrence. Therefore, mitigation is required, to further reduce potential trespassing.

Littering

The Proposed Project could result in litter, particularly where insufficient numbers of trash/recycling receptacles are provided along the trail. Unintentional littering could occur if litter deposited by trail users in trash or recycling receptacles is carried by winds onto adjacent lands.

The Proposed Project would include trash and recycling containers at each of the three proposed parking lots, at both restroom facilities, and at each rest area, each of which would be emptied regularly in accordance with the required Operations and Maintenance (O&M) Plan. The presence of trash and recycling containers would limit littering to some extent. However, some litter, whether intentionally or unintentionally released, could enter adjacent farmland. Therefore, mitigation is required to remove litter released onto adjacent properties.

Food Safety

Dog and human waste entering agricultural lands is a concern. Both canine and human waste would have the potential to contaminate crops, resulting in safety and liability concerns. Although dogs are prohibited on the trail and fencing would be installed to prevent trespassing, there is a potential for defecation in areas with crops. Exposure of crops to fecal matter could result in contamination with foodborne pathogens such as E. coli, Listeria, and Salmonella. Specific growers linked to an outbreak of E. coli or other diseases could be held liable. This could lead to substantial economic hardship for farming operations that could lead to ending of a farm operation or shutting down a farm or portions of a farm due to regulatory violations (North Coast Farmers 2017). Therefore, mitigation is required to food safety-related impacts to the extent feasible.

Nuisance Complaints

Urban development adjacent to agriculture commonly results in nuisance-related complaints about existing farming operations. Typical nuisance complaints relate to dust, odors, noise, and pesticide spraying, and are most common from residential development adjacent to farmland. Given the extent of agriculture along the Proposed Project alignment (approximately 62.7 percent of the trail) and the potentially large number of trail users (described in Section 3.10, *Transportation and Circulation*), some nuisance complaints would be expected.

Because nuisance complaints are expected to occur due to the Proposed Project alignment adjacent to active agriculture, mitigation is required to limit complaints against North Coast farming operations.

Mitigating Project Design Features

As discussed above and in Section 2.1.2, *Action Alternative (Proposed Project)*, the Proposed Project contains several design features that would help minimize conflicts between trail users and agricultural operations. These include placement of fencing between active farmland and the multi-use trail where natural barriers do not exist, placement of trash/recycling receptacles along the trail alignment including in parking areas, and the prohibition of dogs and horses. In addition, the Proposed Project would include signage at trail entrances with notices of ongoing agricultural activities, stating that the trail user agrees to trail use at his or her own risk. Agricultural-themed displays would serve to educate the public about potential nuisances associated with active farming operations.

Finally, a Trail Manager would be identified by the RTC for this segment of the trail. The Trail Manager would be responsible for trash/recycling disposal, fence/barrier repair and replacement, and repair and replacement of signage. Funding for the Trail Manager and associated operations would be provided or secured by the RTC.

Disruption of Utilities and Relocation of Farm-Related Infrastructure

Each farm in the North Coast area maintains a system of on-site utilities needed for operations, such as irrigation systems (e.g., ditches, drains, pipelines, and wells) and power supplies. The Proposed Project could temporarily disrupt these utilities during construction activities, and may require the permanent relocation of utility infrastructure in some areas. Utility disruptions could adversely impact farm productivity.

Farm access roads also may be impacted by the Proposed Project. Approximately 3.4 miles of the Proposed Project alignment extends along existing farm roads. Another approximately 2.0 miles of the trail would be located in areas that are too narrow to accommodate both large farm equipment and the Proposed Project (North Coast Farmers 2017). In these areas, construction of a multi-use trail would eliminate existing farm access roads, thereby necessitating the creation of a new farm road adjacent to the trail to provide continued access for farming equipment. If new roads are not developed in a timely fashion, farm operators would have trouble accessing and tending to their crops.

There are many existing rail line crossings along the Proposed Project corridor that are used by farmers. Up to 10 crossings would be closed, six are informal crossings created by farmers to access operations or by pedestrians and bicyclists in order to access beaches, and four are formal CPUC crossings (see Table 2-1 in Chapter 2). The elimination of crossings would represent an inconvenience for farm workers, sometimes requiring longer travel distances to access property on the other side of the trail, and lengthening the time of each crossing as workers stop to look for pedestrians and bicyclists. In addition, some of the farm equipment crossing at these locations is wide and cumbersome, and would need adequate width to successfully cross in these areas. Increased travel times for farm workers and alterations to the width of trail crossings would be considered an adverse impact. This impact of the Proposed Project would be **less than significant with mitigation.**

Agriculture Operations Impact on Trail Users

The interface of trail users and agricultural operations could result in several types of land use conflicts, affecting both agricultural resources and trail users. The analysis below is focused on the potential impact of adjacent agricultural operations on trail users.

The Santa Cruz County Agricultural Commissioner's office is responsible for issuing pesticide spraying permits and regulating the use of pesticides and other agricultural chemicals. The existing regulations require a 100-foot exclusion zone between most pesticide applications and all persons other than appropriately trained and equipped pesticide handlers (CCR Title 3 Section 6762(c)). For the fumigant Telone II, application is prohibited within 100 feet of any occupied structure, and this buffer zone must be maintained for seven days following application (Santa Cruz County Agricultural Commissioner 2017b). The exclusion zones would ensure that pesticides used adjacent to the Proposed Project alignment not be applied within 100 feet of trail users.

Where the Proposed Project runs adjacent to active agricultural operations, the distance between the edge of the trail and active cropland would range between 0.0 feet where the trail directly abuts or would convert active farmland, to approximately 140 feet where the trail deviates from the rail line near Wilder Ranch State Park. For the purpose of this analysis, it is assumed that the smallest buffer distance between the edge of the trail and planted cropland would be 10 feet. At this distance, regardless of whether agricultural operators follow all restrictions on the pesticide label, trail users may be exposed to pesticides. The potential for exposure would increase in instances where trail users may trespass onto adjacent agricultural property after pesticides have been applied. The health effects of pesticide exposure are further discussed in Section 3.6, *Hazards and Hazardous Materials*.

Under the Proposed Project fencing would be installed between the trail and active agricultural areas (where natural barriers do not already exist). In addition, trail entrances would be posted with notices of ongoing agricultural activities stating that the trail user agrees to trail use at his/her own risk. These notices would advise trail users that agricultural operations will be occurring and may include pesticide spraying, agricultural dust and debris, and burning activities in accordance with state and local laws and ordinances. Mitigation measures would restrict access to agricultural areas and inform trail users of the likelihood of pesticide application on adjacent crops. In so doing, these measures would reduce pesticide exposure by restricting access and educating trail users about the need to perform typical agricultural functions. This impact of the Proposed Project would be less than significant with mitigation.

3.3.4 Avoidance, Minimization, and/or Mitigation Measures

The full description of the *Proposed Project* avoidance, minimization, and/or mitigation measures is provided in Table 3.13-1.

Mitigation Measure AG- 1: Implement Agricultural Land Conservation Measures

Mitigation Measure AG-3(a): Implement Measures to Reduce Construction-Related Conflicts with Agricultural Operations

Mitigation Measure AG-3(b): Install No Trespassing Signs Prior to Operation

Mitigation Measure AG-3(c): Regularly Remove Solid Waste and Litter during Operation

Mitigation Measure AG-3(d): Post Notices to Promote Food Safety prior to Operation

Mitigation Measure AG-3(e): Install Agricultural Interpretive Exhibits prior to Operation

Mitigation Measure AG-4(a): Relocate Farm Utilities Affected by Trail Construction

Mitigation Measure AG-4(b): Design and Maintain Trail Crossings to Accommodate Farm Equipment and Restrict Access

Mitigation Measure AG-5: Establish Pesticide Spray Notification Procedures and Install Temporary Warning Signage along Trail

3.4 Biological Resources

This section evaluates potential impacts relating to biological resources in and around the project biological study area. The Monterey Bay Sanctuary Scenic Trail study area is home to many special status species, as well as sensitive natural communities, federally designated critical habitat, and essential fish habitat all of which are discussed in this section. For purposes of this EA, special status species are considered the following:

- State species of special concern
- State rare, endangered, or watch list species
- State native plants, as designated and ranked by the California Native Plant Society
- State Fully Protected species
- Migratory birds
- Bald and golden eagles
- Marine mammals
- Species listed, proposed for listing, or candidates for listing under the state or federal Endangered Species Acts

This section includes an analysis of impacts to sensitive habitats, sensitive plants and wildlife and their associated habitats that may be impacted by the Proposed Project. The resources considered in this section were compiled through detailed review of available documentation of the project vicinity, outreach to regulatory agencies such as the USFWS and NMFS, field observations, and professional expertise.

3.4.1 Regulatory Setting

3.4.1.1 Bald and Golden Eagle Protection Act

The Bald and Golden Eagle Protection Act (16 U.S.C. 668–668c) prohibits the take of bald or golden eagles, including their parts, nests, or eggs. In terms of the act, "take" is defined as "pursue, shoot, shoot at, poison, wound, kill, capture, trap, collect, molest or disturb."

3.4.1.2 Federal Endangered Species Act

In 1973, the federal Endangered Species Act (FESA) was established for the protection of threatened and endangered species and their habitats. Under Section 7 of this act, federal

agencies are required to consult with the USFWS and NMFS to ensure that they are not undertaking, funding, permitting, or authorizing actions likely to jeopardize the continued existence of listed species or destroy or adversely modify designated critical habitat. Critical habitat is defined as geographic locations critical to the existence of a threatened or endangered species. Section 9 of the FESA prohibits the take of threatened or endangered species, which is defined as "harass, harm, pursue, hunt, shoot, wound, kill, trap, capture or collect or any attempt at such conduct."

3.4.1.3 Magnuson-Stevens Fisheries Conservation and Management Act

The Magnuson-Stevens Fisheries Conservation Management Act requires the identification and conservation of Essential Fish Habitat. The Essential Fish Habitat provisions of the act require heightened consideration of habitat for commercial fish species in resource management decisions. Essential Fish Habitat is defined as "those waters and substrates necessary to fish for spawning, breeding, feeding, or growth to maturity" (16 U.S.C. 1802(10)). Federal and state agencies, NMFS, and regional Fishery Management Councils work together to identify Essential Fish Habitat for each federally managed fish species and develop conservation measures to protect and enhance these habitats.

Under the act, fisheries management plans are also developed which can include identification of Habitat Areas of Particular Concern (HAPC). HAPCs are subsets of Essential Fish Habitat that are rare, particularly susceptible to human-induced degradation, especially ecologically important, or located in an environmentally stressed area. However, designated HAPC are not afforded additional regulatory protection under the act.

3.4.1.4 Migratory Bird Treaty Act

Pursuant to the Migratory Bird Treaty Act (MBTA) of 1918, federal law prohibits the taking of migratory birds, their nests, or their eggs (16 U.S.C., Section 703). In 1972, the MBTA was amended to include protection for migratory birds of prey (e.g., raptors). The USFWS enforces the MBTA (16 U.S.C. 703-711).

3.4.1.5 California Coastal Management Act

Article 5, Section 30240, of the California Coastal Management Act sets forth requirements for protection of environmentally sensitive habitats. Such habitats are to "be protected against any significant disruption of habitat values," and the use of such areas is limited to only those dependent on the resources. Any development in areas adjacent to environmentally sensitive habitat areas must be designed to avoid substantial degradation and be compatible with continuance of the habitat. For purposes of this section of the EA, environmentally sensitive habitats include those federally designated as critical habitat under the FESA, Essential Fish Habitat as defined by NMFS, and sensitive natural communities as defined by the California Department of Fish and Wildlife (CDFW).

3.4.1.6 California Endangered Species Act

The California Endangered Species Act (CESA) states that "all native species of fishes, amphibians, reptiles, birds, mammals, invertebrates, and plants, and their habitats, threatened with extinction and those experiencing a significant decline which, if not halted, would lead to a threatened or endangered designation, will be protected or

preserved" (CDFW 2014). Section 2081 of the CESA addresses the issuance of Incidental Take Permits from CDFW, which is required for projects that could result in the "take" of a state-listed threatened or endangered species. Under the CESA, "take" is defined as an activity that would directly or indirectly kill an individual of a species. A Section 2081 permit is issued when a project determination is consistent with the issued Biological Opinion — an opinion issued by the USFWS or NMFS during formal Section 7 consultation under the FESA. The CDFW is responsible for all state-listed plant and animal species under the CESA (Fish and Game Code Sections 2050–2116).

3.4.1.7 California Environmental Quality Act

CEQA Section 15380 independently defines "endangered" species as those whose survival and reproduction in the wild are in immediate jeopardy, and "rare" as species that could become endangered in the future if their habitat is degraded. A project that would substantially impact rare or endangered species, or their habitat, would be considered a significant effect on the environment under CEQA.

3.4.1.8 California Fish and Game Code 3511, 4700, 5050, and 5515

The State of California attempted to protect species considered rare or facing possible extinction by enacting California Fish and Game Code Sections 3511, 4700, 5050, and 5515 in the 1960s. This legislation designated fish, mammal, amphibian, and reptile species as "Fully Protected" by the state. The taking or possessing of fully protected species is prohibited under the regulations unless a license or permit is obtained for research or relocation.

3.4.1.9 Native Plant Protection Act

The Native Plant Protection Act (CFGC Section 1900–1913) was enacted by the State of California in 1977. The act defines native plants and ranks species based on each species vulnerability, assigning a California Native Plant Society (CNPS) rank as follows:

- 1A—Presumed extirpated in California and either rare or extinct elsewhere
- 1b—Rare, threatened, or endangered in California or elsewhere
- 2a—Presumed extirpated in California, but common elsewhere
- 2b—Rare, threatened, or endangered in California, but common elsewhere
- 3—Plants where more information is required (Review List)
- 4—Limited distribution (Watch List)

3.4.1.10 Unlawful Take or Destruction of Nest or Eggs

Sections 3503, 3503.5, and 3800 of the California Fish and Game Code specifically protect nests and eggs of birds of prey. The code prohibits the "take, possession, or destruction of birds, their nests, or eggs." Any disturbance that provokes birds to abandon their nests or interferes with reproductive behavior is considered a "take." Birds protected include all migratory, non-game birds except for English sparrows or starlings. Section 3513 of the California Fish and Game Code duplicates the federal protection of migratory birds and prohibits taking and possession of any migratory nongame bird as designated in the Migratory Bird Treaty Act.

3.4.2 Affected Environment

3.4.2.1 Existing Biological and Physical Conditions

The proposed project is located on the California Pacific coast, and traverses rural, agricultural land, natural coastal mesas, and coastal bluffs. The action area is located in the Central California Foothills and Coastal Mountains and the Coastal Range ecoregions (Griffith, G.E., et. al., 2016). The action area is bounded to the north by the San Mateo Coastal Hills, the Santa Cruz Mountains to the east, the Monterey Bay Plains and Terraces to the south, and the Pacific Ocean to the west. The primary distinguishing characteristic of this ecoregion is its Mediterranean climate of hot dry summers and cool moist winters. The action area is characterized by coastal scrub vegetation, containing high and low marine terraces, cropland, sand dunes, and beaches.

Within the action area, the study area used for evaluation of biological resources encompasses approximately 344 acres of variable habitats ranging from undisturbed natural communities to highly disturbed ruderal communities. Fifteen predominant habitat types were identified in the study area and are summarized in Table 3-4.1.

The Project study area is situated along a series of flattened terraces abutting the Pacific Ocean at the base of the coastal foothills making up the Santa Cruz Hydrologic Area (HA) and Davenport Hydrologic Sub-Area (HSA) of the Big Basin Watershed (Refer to Section 3.7, Hydrology and Water Quality, and 3.11, Wetlands and Other Waters of the U.S.). This portion of the Pacific Ocean is part of the Monterey Bay National Marine Sanctuary, as well as the Natural Bridges State Marine Reserve south of Four Mile Beach.

The North Coast area is characterized by rural residential development, agriculture, and open space with areas of naturalized vegetation typical of the northern Santa Cruz County coastline. A series of named and unnamed streams originate in the immediate coastal foothills and support dense riparian vegetation in wide arroyos and coastal canyons. Other significant natural vegetation communities of the region include coastal scrub, willow scrub, emergent wetlands, coast live oak forest, coniferous forest, coastal dune, coastal prairie, and non-native grassland.

The project area supports a mosaic of unique habitat types and biological resources. The Project corridor traverses elevated coastal terraces and bluffs, extending between a series of sandy beaches and rocky, and intertidal landforms defined by sheer mudstone cliffs, sea stacks, and exposed reef.

The steeps slopes and naturalized areas along the edges of coastal terraces primarily support native coastal scrub, and the nearly vertical embankments along the rail corridor contain a patchwork of dense, arroyo willow and poison oak scrub. As the Project corridor extends south of Davenport, many coastal terraces formerly in agricultural production are fallow currently and have developed naturalized vegetation types similar to surrounding undisturbed coastal bluffs, open space, and the steep vegetated embankments forming the rail corridor.

The action area is located in the greater San Francisco Coastal South watershed (Hydrologic Unit Code [HUC] 18050006), and the San Vicente Creek-Frontal Pacific Ocean subwatershed

(HUC 180500060304). Numerous streams cross the study area in densely vegetated arroyos supporting coastal lagoons, anadromous fisheries, and valuable wildlife movement corridors. These include several perennial named creeks such as San Vincente, Liddell, Laguna, Majors, Baldwin, and Wilder Creeks. Surface waters within the watershed also include unnamed, intermittent streams. All of which flow from the Santa Cruz Mountains westerly towards the Pacific Ocean. Surface hydrology within the action area is influenced by direct precipitation, stream and river flows, sheet flows, and surface runoff from surrounding areas.

Approaching Wilder Ranch State Park at the southern terminus of the study area, the Project corridor moves further inland from the coast and the surrounding landscape divides into expansive agricultural parcels.

Research of the study area and project vicinity revealed the potential for four federal-listed plant species to occur in the vicinity of the action area. Additionally, two federal-listed animal species were determined to have the potential to be affected by the proposed action, California red-legged frog (*Rana draytonii*), listed as threatened, and the San Francisco garter snake (*Thamnophis sirtalis tetrataenia*), listed as endangered. The action area is also located within California red-legged frog designated critical habitat as part of the Santa Cruz Unit (SCZ-1). Finally, two federal-listed marine and anadromous species were determined to have the potential to be affected by the proposed action, the Central California Coast (CCC) coho salmon (*Oncorhynchus kisutch*), listed as endangered and the CCC steelhead (*Oncorhynchus mykiss*), listed as endangered. Critical habitat for both species is also located in the action area.

3.4.2.2 Desktop Research and Field Surveys

To obtain baseline knowledge of the biological resources along the Project corridor, qualified biologists reviewed existing information and conducted field surveys of the study area. An official species list was received through USFWS's Information for Planning and Consultation (IPaC) online system on April 15, 2016. Technical assistance with the NMFS occurred on July 14, 2016, through a phone call with Bill Stevens, Acting Central Coast Supervisor for NOAA, to discuss the threatened or endangered species that may occur in the project vicinity. To further obtain species information, study methods consisted of a reviewing agency recovery plans, agency websites, species distribution data, Geographic Information Systems (GIS) USFWS critical habitat data, as well as a site visit. Biologists also reviewed the California Natural Diversity Database (CNDDB) for the Santa Cruz USGS 7.5-minute quadrangle.

The initial project site visits were conducted on May 31 to June 2, 2016, and June 27 to 28, 2016, by Jacobs's biologists. The purpose of the field surveys included an overall assessment of habitat conditions for federal ESA-listed species and special status species, wetland delineations, and California Native Plant Society plant surveys. The results of these surveys were documented within the *Biological Assessments for the Monterey Bay Sanctuary Scenic Trail CA FLAP SCR T5 (1) Santa Cruz County, California* (FHWA-CFLHD 2020a and 2020b) and the *Biological Evaluation for the Monterey Bay Sanctuary Scenic Trail CA FLAP SCR T5 (1) Santa Cruz County, California* (FHWA-CFLHD 2020c) reports. Subsequently, during the NCRT EIR process, additional field surveys of the study area were completed during winter 2017 and spring 2018 by biologists with Ecosystems West Consulting Group. These biologists reviewed these previous studies and information

sources for the project area prior to conducting their winter 2017 and spring 2018 field surveys. The biologists also reviewed available scientific and technical literature regarding natural resources in and near the survey area and action area. Finally, a review of available geospatial data, aerial photographs, and topographic maps of the survey area and action area was completed.

The biologists walked the Project corridor and examined both the Proposed Project and alternative trail alignments, utilizing the intuitive control method for rare plant surveys, and focusing on known and potential habitat for sensitive wildlife resources. The biologists noted the presence of sensitive natural resources, potential habitat and habitat features, and wildlife sign in field journals and documented occurrences using resource-grade GPS with sub-meter accuracy and with photo-documentation.

During the May and June 2018 surveys, a qualified plant ecologist identified all vascular plant species in identifiable condition to species or infraspecific taxon, regardless of their regulatory status. The timing of the assessment was adequate for identification of the special-status plant species listed in Appendix G.2a of the NCRT EIR (RTC 2019).

Following the field surveys, the biologists characterized and mapped all habitat types occurring on the site. Classification of the habitat types on the site is based on field observations and the generalized plant community classification schemes (Sawyer and Keeler-Wolf 2009, CDFW 2018, Holland 1986).

Vegetation and Habitats

The associated vegetative cover in this region is primarily comprised of chaparral and oak woodlands; while grasslands occur in some low elevations and patches of pine are found at high elevations (Griffith, et al., 2016). Dominant vegetation communities and land cover types within the action area include the following: willow thickets, disturbed agriculture fields, coastal scrub, and coast live oak forest. The dense stands of willow, predominantly arroyo willow (*Salix lasiolepis*), dominate approximately 40 percent of the action area. The understory varies between wetlands dominated by cattails (*Typha latifolia*) and upland areas dominated by Himalayan blackberry (*Rubus armeniacus*), poison oak (*Toxicodendron diversilobum*), nasturtium (*Tropaeolum majus*), and miscellaneous forbs. Other trees and shrubs include wax myrtle (*Morella californica*), red willow (*Salix laevigata*), elderberry (*Sambucus sp.*), and Monterey cypress (*Hesperocyparis macrocarpa*). Much of the ground in the project area is also void of vegetation due to the presence of the existing railroad as well as roads used for agricultural access.

Agricultural lands also make up approximately 40 percent of the action area. This land cover type is extremely disturbed, altered or denuded. Species present on agricultural lands included row crops, and predominantly weedy species such as mustards (*Brassica sp.*), oat grass (*Avena sp.*), velvet grass (*Holcus lanatus*), bristly ox-tongue (*Helminthotheca echioides*), and burclover (*Medicago polymorpha*). During field surveys, some agricultural fields were freshly tilled and herbicides had recently been applied.

The coastal scrub community makes up less than 10 percent of the vegetation in the action area and is heavily dominated by poison oak and coyote brush (*Baccharis pilularis*). In many locations, the poison oak and blackberry communities are so dense they create an

impenetrable wall. In areas not dominated by poison oak and blackberry, species composition was similar to coastal shrub communities. Species observed in these areas included coastal sage scrub (*Artemesia californica*), coyote brush, lizard tail (*Eriophyllum staechadifolium*), and bush lupine (*Lupinus arboreus*). Coast live oak (*Quercus agrifolia*) stands were located in a few draws along the action area, but do not make up a significant portion of the vegetation community.

Research of the study area and project vicinity revealed the potential for four federal-listed plant species to occur in the vicinity of the action area. However, no special-status plant species were observed in 2018 during focused rare plant surveys.

Vegetation classification was based on A Manual of California Vegetation, Second Edition (Sawyer et al. 2009) and Preliminary Descriptions of the Terrestrial Communities of California (Holland 1986); but has been modified as needed to accurately describe the existing habitats observed on-site, including habitat types not presented in the literature (e.g., ruderal) and areas not supporting naturally occurring vegetation (e.g., sandy beach, developed/landscaped). A total of 208 species of vascular plants were observed within the Study Area. A complete species list of plants encountered during the focused special-status plant surveys is presented in Appendix A. Of these species, 94 are identified as native to the Study Area, while the remaining 114 species are considered either introduced or naturalized. No special-status plant species were observed in 2018 during focused rare plant surveys.

Fifteen predominant habitat types were identified in the study area (Table 3.4-1). Appendix B contains Figures 3.4-1a through 3.4-1f that illustrate the extent of habitat types and terrestrial vegetation communities in the study area. Table 3.4-1 shows acreages for each of these communities within the study area. A detailed description of each habitat type is provided in Section 3.4 of the NCRT EIR (RTC 2019).

Table 3.4-1 Habitat Types in the North Coast Rail Trail Study Area

Habitat Type	Study Area (acres)
Coa stal Scrub ^a	61.02
Coast Live Oak Forest	1.58
Arroyo Willow Scrub	15.54
Arroyo Willow Riparian Forest	23.84
Pal ustrine Emergent Wetland	5.15
Aquatic	1.30
Coastal Dune	1.71
Sandy Beach/Mudstone	7.50
Non-native Grassland	8.93
Non-native Forest	2.71
Iceplant	0.73
Agriculture	77.65
Fallow Agriculture	32.98
Developed/Landscaped	59.85
Ruderal	43.59

Habitat Type	Study Area (acres)			
Total	344.08			
^a There are five distinct vegetation alliances within this habitat type.				

Wildlife and Special Status Wildlife Species

Wildlife species that are known or have the potential to occur within or near the study area are summarized below. Details on occurrence information, life history, and in-depth details are provided within this project's detailed BA for USFWS regulated species (FHWA-CFLHD 2020a), NMFS regulated species (FHWA-CFLHD 2020b) and the BE for special status species (FHWA-CFLHD 2020c) as well as the NCRT EIR (RTC 2019) documentation referenced within this EA.

Consultation with the USFWS and NMFS identified 22 federally listed species that may occur in the action area. See Appendix C for a description of these species and their habitats. Based on current distribution, habitat requirements and detailed analysis of the study area, it was determined that four of these 22 species — the California red-legged frog (*Rana draytonii*), the San Francisco garter snake (*Thamnophis sirtalis tetrataenia*), the CCC Coho Salmon (*Oncorhynchus kisutch*), and the CCC Steelhead (*Oncorhynchus mykiss*) — have the potential to use the habitat of the study area or be affected by the proposed action. Table 3.4-2 provides a summary of the four federally protected species that were identified as potentially occurring in the action area along with their habitat requirements.

Table 3.4-2: Federal ESA Listed Species with Potential to Occur within the Study Area

Species Name	Status	Habitat/Range	Critical Habitat	Potential to be Affected by Proposed Project?
		Amphibians		
California red-legged frog <i>Rana</i> <i>draytonii</i>	Threate ned	Found at elevations up to 1,500 feet in Mediterranean climatic zones. Requires aquatic, riparian, and upland habitat areas for different life events. Breeds primarily in aquatic habitat deeper than 2 feet with shrubby riparian or emergent vegetation; specifically found in deep pools, backwaters in streams and creeks, ponds, marshes, sag ponds, dune ponds, and lagoons. 1,2 The species has been documented within the action area.	The entire action area is within critical habitat.	Yes. Suitable habitat is present and this species is known to occur within the action area.

Species Name	Status	Habitat/Range	Critical Habitat	Potential to be Affected by Proposed Project?			
Fish							
CCC Coho Salmon, ESU Oncorhynch us kisutch	Endang ered	CCC coho salmon spend the first half of their life cycle rearing and feeding in streams and small freshwater tributaries. Spawning habitat includes small streams with stable gravel substrates. The remainder of their life cycle is spent foraging in estuarine and marine waters of the Pacific Ocean.	Yes. Critical habitat within the action area includes accessible reaches of all rivers (including estuarine areas and tributaries) between Punta Gorda and San Lorenzo River in California.	Yes. The species has been identified in San Vincent Creek.			
CCC Steelhead, DPS Oncorhynch us mykiss	Threate ned	CCC steelhead are found along the entire Pacific Coast. Deep low-velocity pools in streams are important wintering habitats. Spawning habitat consists of gravel substrates free of excessive silt.	Yes. Critical habitat within the action area includes San Vicente Creek, Liddell Creek, Laguna Creek, Majors Creek, and Baldwin Creek.	Yes. Species has been identified in San Vicente Creek, Liddell Creek, Laguna Creek, Majors Creek, and Baldwin Creek.			
		Reptiles					
San Francisco garter snake Thamnophis sirtalis tetrataenia	Endang ered	Most commonly occur in the vicinity of persistent water (mainly ponds, lakes, marshes, and sloughs), although they may also occur along temporary ponds and seasonal waterbodies. Areas with dense emergent vegetation adjacent to these waterbodies are preferred. ³	Critical habitat has not been designated for the species.	Yes. Suitable habitat may exist along project area in aquatic habitats. Records indicate the closest species occurrence is approximately 6 miles north of the northern end of the project area limits.			

References:

Marine fish and invertebrate species will be addressed in a separate National Marine Fisheries Services Biological Assessment, along with any marine mammals and reptiles. ¹ (USFWS, 2002), ² (USFWS, 2010b), ³ (USFWS, 1985).

Additionally, based on the desktop review, which included a review of recorded occurrences, known range, and habitat requirements of each species, it was determined that eight State of California species subject to the CESA have potential to occur in the project area and were further evaluated for the project.

State of California Listed Species

American Peregrine Falcon (Falco peregrinus anatum) – CDFW Fully Protected Species

- Bank Swallow (Riparia riparia) California State Threatened
- Coho Salmon, Central California Coast evolutionarily significant unit (ESU)
 (Oncorhynchus kisutch) Federally Endangered, California State Endangered¹
- Golden Eagle (Aquila chrysaetos) CDFW Fully Protected Species and Watch List
- San Francisco Garter Snake (*Thannophis sirtalis tetrataenia*) Federally Endangered,
 California State Endangered²
- Townsend's Big-eared Bat (Corynorhinus townsendii) California State Candidate Threatened, CDFW Species of Special Concern
- Tricolored Blackbird (Agelaius tricolor) California State Candidate, CDFW Species of Special Concern
- White-tailed Kite (Elanus leucurus) CDFW Fully Protected Species

Finally, in addition to the Federally and state of California listed species described above, nine CDFW and fifteen CNPS special-status species have potential to occur in the project area. These species and the potential effects from the proposed project are described in the Biological Evaluation (CNPS 2018, FHWA-CFLHD 2020c).

CDFW Species

- American Badger (Taxidea taxus) CDFW Species of Special Concern
- Black Swift (*Cypseloides niger*) CDFW Species of Special Concern
- Burrowing Owl (Athene cunicularia) CDFW Species of Special Concern
- Cooper's Hawk (Accipiter cooperii) CDFW Watch List
- Foothill Yellow-legged Frog (Rana boylii) CDFW Species of Special Concern
- Monterey Dusky-footed Woodrat (Neotoma macrotis luciana) CDFW Species of Special Concern
- Osprey (Pandion haliaetus) CDFW Watch List
- Saltmarsh Common Yellowthroat (Geothlypis trichas sinuosa) CDFW Species of Special Concern
- Western Pond Turtle (Emys marmorata) CDFW Species of Special Concern

CNPS Species

■ Brewer's calandrinia (*Calandrinia breweri*) – 4.2

- California bottle-brush grass (Elymus californicus)
- Choris' popcornflower (Plagiobothrys chorisianus var. chorisianus) 1B.2
- Johnny-nip (Castilleja ambigua var. ambigua) 4.2
- Kellogg's horkelia (Horkelia cuneata var. sericea) 1B.1

.

¹ This species is briefly addressed in this document due to its CESAlisting, but is analyzed further in a separate BA prepared and submitted to the NMFS due to its federal ESA listing.

² This species is briefly addressed in this document due to its CESA listing, but is analyzed further in a separate BA prepared and submitted to the USFWS due to its federal ESA listing.

- Marsh microseris (*Microseris paludosa*) 1B.2
- Northern curly-leaved monardella (*Monardella sinuate ssp. nigrescens*) 1B.2
- Point Reyes horkelia (*Horkelia marinensis*) 1B.2
- San Francisco campion (Silene verecunda ssp. verecunda) 1B.2
- Santa Cruz microseris (*Stebbinsoseris decipiens*) 1B.2
- Vernal pool bent grass (*Agrostis lacuna-vernalis*) 1B.1

To document potential invertebrates that may occur in the study area, the biologists identified potential habitat, if present, in, or immediately adjacent to the trail alignments during the reconnaissance surveys. On March 18, 2018, Dr. Richard Arnold, entomologist, visited three locations, identified during the earlier surveys, to survey for Ohlone tiger beetle (*Cicindela ohlone*). Dirt roads and trails, grassy areas, and areas with sparse brush cover were surveyed by hiking and visual observation to search for both adults and larvae of the Ohlone tiger beetle. The survey was conducted when both life stages were active at a nearby known occurrence location (Moore Creek Open Space).

To document potential fish species that may occur in the study area, based on distribution information of tidewater goby, coho salmon and steelhead, a fisheries biologist evaluated the occupied creeks that intersect the trail alignments to determine if the project had the potential to impact these species or their habitat. Potential and known sensitive amphibian and reptile habitat was evaluated to determine if suitable habitat features were present.

For CRLF, the biologists identified and mapped known and potential aquatic features near the trail alignments, evaluated the surroundings for upland and dispersal habitat, and documented observations of all CRLF life stages.

For bird species, avian biologists conducted a bird survey to determine which birds might utilize the Project corridor, made a bird list of all bird species observed (Appendix G.4 of the NCRT EIR (RTC 2019)), noted breeding behavior, and documented nest sites. Additionally, the trail alignments were assessed for potential burrowing owl (*Athene cunicularia*) and bank swallow (*Riparia riparia*) habitat, and the 2016 nest site of American peregrine falcon (*Falco peregrinus anatum*) (FHWA-CFLHD 2020c) was evaluated for nest fidelity. For the western snowy plover (*Charadrius nivosus nivosus*), biologists spoke with C. Eyester, avian ecologist, to obtain up to date occurrence and breeding information (Eyester 2018). A comprehensive breeding bird survey was not conducted because nest sites for most avian species are dynamic and nest locations vary from year to year.

Finally, the assessment included an evaluation of potential habitat for sensitive mammals. For San Francisco dusky-footed woodrat (*Neotoma fuscipes annectens*), the trail alignments examined for houses, woodrat sign, and activity; and all observations were documented using GPS. With regard to bat roost habitat, trees were examined and documented for bat roost features, such as senescent limbs, hollows, crevices, holes, and furrowed bark or sign, such as guano. Biologists consulted P. Heady, bat biologist, to determine which species would be likely to occur within potential habitat along the alignments (Pers. Comm. 2018). Wildlife movement along the alignment was assessed by looking for and documenting observations of individuals and sign including trails, tracks, and/or scat.

Critical Habitat and Essential Fish Habitat

Critical habitat is designated for the following species within the study area:

CCC Coho Salmon

Critical habitat for CCC coho salmon has been designated as accessible reaches of all rivers (including estuarine areas and tributaries) between Punta Gorda and San Lorenzo River in California including two San Francisco Bay streams: Arroyo Corte Madera del Presidio and Corte Madera Creek (64 FR 24049) (NMFS 1999). These areas include coho habitat necessary for growth and development to adulthood (NMFS 1999). The essential features of coho salmon critical habitat include: adequate; (1) substrate, (2) water quality, (3) water quantity, (4) water temperature, (5) water velocity, (6) cover/shelter, (7) food, (8) riparian vegetation, (9) space, and (10) safe passage conditions (NMFS 1999).

All the coastal streams within the action area are considered critical habitat for CCC coho salmon. Table 3.4-3 provides the critical habitat segments and habitat quality for streams within the study area.

CCC Steelhead

In designating critical habitat, NMFS considers the following requirements of the species: (1) Space for individual and population growth, and for normal behavior; (2) food, water, air, light, minerals, or other nutritional or physiological requirements; (3) cover or shelter; (4) sites for breeding, reproduction, or rearing offspring; and, generally, (5) habitats that are protected from disturbance or are representative of the historic geographical and ecological distributions of this species. NMFS designated critical habitat for the CCC steelhead DPS in 2005, which includes approximately 1,465 miles of stream habitat in central coastal California, and an additional 386 square miles of estuarine habitat in San Pablo and San Francisco Bays (70 FR 52488) (NMFS 2011).

Table 3.4-3: CCC Coho and Steelhead Critical Habitat Segment Locations and Quality in the Action Area

Stream Name	Stream Segment Number	Stream Segment Length*	Known Occurrence	Spawning Habitat	Rearing Habitat	Migration Habitat
San Vicente Creek	1	2.69 mi	Yes	Yes; good	Yes; good	Yes; good
Liddell Creek	1	0.37 mi	Yes	Yes; fair	Yes; poor	Yes; good
Laguna Creek	1	0.69 mi	Yes	No	Yes; good	Yes; good
Majors Creek	1	0.50 mi	Yes	Yes; poor	Yes; fair	Yes; good
Baldwin Creek	2	0.94 mi	Yes	Yes; poor	Yes; poor	Yes; good
Wilder Creek	1	4.58 mi	Yes	Yes; good	Yes; good	Yes; good

CalFish, 2012

^{*} The stream segment length applies to stream segments traversing the action area, and does not reflect the length of the stream segment within the project action area.

California Red-Legged Frog (CRLF)

The USFWS designated critical habitat for the CRLF on April 13, 2006 (71 FR 19244), and a revised designation to the critical habitat was published on March 17, 2010 (75 FR 12816) (USFWS, 2010). Overall, approximately 1,636,609 acres of land within 48 geographical units was designated as critical habitat for the species (USFWS 2010). The entire action area lies within designated critical habitat for CRLF (SCZ-1, Santa Cruz, 6,712 acres). Appendix D provides figures displaying the known and potential habitat for CRLF in the vicinity of the action area.

The physical or biological features defined for the CRLF were derived from its biological needs. The area designated as revised critical habitat provides aquatic habitat for breeding and nonbreeding activities and upland habitat for shelter, foraging, predator avoidance, and dispersal across its range.

According to the USFWS *Revised Designation of Critical Habitat for the California Red-Legged Frog* (USFWS 2010h):

SCZ-1 contains the features that are essential for the conservation of the species. The unit also contains aquatic habitat for breeding and nonbreeding activities (PCE1 and PCE 2), and upland habitat for foraging and dispersal activities (PCE3 and PCE4). SCZ-1 provides connectivity between occupied sites along the coast and farther inland. In addition, it contains high-quality habitat, indicated by high density of extant occurrences, permanent and ephemeral aquatic habitat suitable for breeding, and accessible upland areas for dispersal, shelter, and food. The unit represents one of two areas designated for critical habitat in Santa Cruz County and is the northern extent of the central coast recovery unit. The unit consists of Federal (226 ac (92 ha)), State (20,562 ac (8,321 ha)), and private (51,460 ac (20,825 ha)) lands.

Essential Fish Habitat

The MSA (P.L. 94-256 or 10 U.S.C. 1801 et seq.) and the implementing regulations (50 CFR § 600.92(j)) defines EFH as "those waters and substrate necessary to fish for spawning, breeding, feeding, or growth to maturity." The Pacific Fisheries Management Council (PFMC) has designated EFH for the Pacific salmon fishery, federally managed ground fishes, and coastal pelagic fisheries. Small portions of the action area include delineated EFH for the Pacific salmon fishery, including the coho salmon. The geographic extent of EFH for the Pacific salmon fishery includes all habitats historically and currently occupied by stocks of salmon in and off the coast of Washington, Oregon and California, and the marine waters off of Alaska (PFMC, 2016a).

Small portions of the action area include Pacific coastline waters, designated as EFH for the Pacific coast groundfish (PCG), coastal pelagic species, (CPS) and highly migratory species (HMS) (NMFS, 2016b; NMFS, 2016c; NMFS, 2016d). EFH for the Pacific coast groundfish includes approximately 90 species, and is defined in Amendment 19 to the Pacific Coast Groundfish Fishery Management Plan (PFMC 2016c). Based on the EFH definition for the PCG, small portions of the action area may encompass PCG EFH. CPS and HMS are primarily associated with deeper waters near coastal areas, and open ocean waters, and are

not likely to occur in the action area, or be impacted by the proposed project (PFMC 2016b; PFMC 2016d).

3.4.3 Environmental Consequences

This discussion is organized to first address general elements of the Proposed Project that could directly and indirectly affect all special status species permanently and/or during construction. Species-specific effects analyses are then addressed based on species categories. For example, all anadromous / marine species would be affected by the project in a similar manner and therefore are discussed together.

The Proposed Action Alternative effects discussed below are a summary of the analysis completed for this project including technical reports, the NCRT EIR analysis as well as the wildlife biological assessments (FHWA-CFLHD 2020a and 2020b) and the biological evaluation (FHWA-CFLHD 2020c) prepared for this project. For a more detailed analysis of impacts and effects, refer to these reports.

3.4.3.1 No Action Alternative

Under the No Action Alternative, the trail would not be constructed in or adjacent to sensitive natural communities such as Coastal Act Environmentally Sensitive Habitat Areas (ESHA, palustrine emergent wetlands, or aquatic/riverine habitats). Thus, there would be no construction-related impacts or direct adverse effects from use of the new trail to listed species and their habitat. There would also be no impact to wildlife movement. However, there would be continued use of the parking areas and existing trails located near and extending through the Project corridor, as well as the corridor itself, to access the coastal bluffs and beaches. This continued use could result in minor adverse effects to habitat, wetlands, and species therein, which would be similar to existing conditions. Thus, the impact to biological resources would be less than significant.

3.4.3.2 Proposed Project Alternative

Vegetation and Habitats

Implementation of the Proposed Project would result in removal and trimming of plants and habitat in the project area. Much of these impacts would be short-term as temporarily impacted areas would be revegetated with non-invasive plant species appropriate for the project area. Temporary BMPs would be installed as discussed below to minimize erosion and protect receiving waters from sedimentation and pollutant introduction. Any necessary BMPs would remain in place until sufficient vegetation cover has established and permanent stabilization of temporarily impacted areas occurs. The utilization of a Stormwater Pollution Prevention Plan and associated stormwater BMPs, would protect freshwater, estuarine, and marine communities from the erosion and sediment potential that exists from vegetation removal and ground-disturbing activities when soil is exposed and subject to erosive forces. Impacts to these communities would also further be minimized by the maintenance of unimpeded flow during construction activities, to allow passage of aquatic species during construction. Proposed construction does not include inwater work within streams and these waters would remain separated from the construction limits at all times to protect both water quality and aquatic species within these habitats.

The short-term loss of vegetation would constitute a temporary habitat loss to those that may use that habitat for nesting or foraging. Permanent impacts would constitute a permanent habitat loss and would result from placement of the permanent trail, roadway crossings, parking areas and associated features. Because the new trail would be constructed to closely match the existing alignment of the railroad, a majority of impacts occur in landscaped/developed, ruderal, and agriculture (active and fallow) lands. Sensitive habitats have been identified and impacts to these habitats were avoided and minimized to the greatest extent possible. For purposes of analysis in this EA, the entire project construction limits were assumed to be temporarily impacted because specific contractor means and methods and location of material staging are not known in preliminary design. Actual impacts would likely be less. Impacts would be highly localized within the construction limits. The anticipated permanent and temporary impacts by habitat type is summarized in Table 3.4-4, below.

Wildlife and Special Status Wildlife Species

In addition to above discussed vegetation removal and associated habitat impacts, short-term impacts may also be associated with noise and disturbance during construction activities as some wildlife may be deterred from utilizing the project area. This could include reduction in nesting, foraging/hunting, roosting, or breeding in or near the project area, and the presence of noise may affect some species in adjacent habitats or in overflight. Specific discussions on special status species and the effects of the Proposed Action Alternative are provided below.

In accordance with Section 7 of the ESA, the FHWA-CFLHD prepared two Biological Assessments (BA), an Essential Fish Habitat Assessment (EFH-A), and a Biological Evaluation (BE) dated February 2020. The BA's and EFH-A were submitted to the USFWS and NMFS to initiate consultation with these agencies for anticipated impacts to species under their purview. Concurrence with the effect determinations was provided by the NMFS in a letter dated March 11, 2020. Consultation with the USFWS in ongoing. Copies of this agency correspondence is saved in Appendix F. Based on the Proposed Project impacts and effects, the effect determination for each species is included in the Table 3.4-5 below.

CCC Coho Salmon and CCC Steelhead and Critical Habitat

Potential direct effects are not anticipated since construction of the proposed project would not occur in flowing intermittent or perennial streams. However, construction activities would occur in the vicinity of these streams that provide habitat for CCC coho salmon and steelhead. Construction of the multi-use trail and other improvements would result in vegetation removal and soil disturbance.

The direct release of sediment or chemical-laden runoff into areas that are occupied by CCC coho salmon and steelhead may create displacement or degrade available habitats. Sediment and increased turbidity from construction activities could increase the concentration of fine sediments in spawning streams which could impede egg hatching, feeding, migration, or general use. Hazardous materials and chemicals in the form of gasoline, engine oil, lubricants, or other fluids used during construction activities could also potentially enter these creeks as a result of seepage or accidental spills. Accidental discharge of hazardous materials and chemicals could potentially affect fish that may be

present in the Action Area by increasing physiological stress, altering primary and secondary production, disrupting prey, and causing direct mortality. To avoid these

Table 3.4-4: Project impacts by habitat type from the proposed action.

Habitat Type	Permanent Disturbance (acres), includes existing disturbed areas	Temporary Disturbance Estimate (acres)
Coastal Scrub	4.619	1.574
Coast Live Oak Forest	0.362	0.055
Arroyo Willow Scrub	2.848	0.582
Arroyo Willow Riparian Forest	0.621	0.304
Palustrine Emergent Wetland	0.333	0.194
Aquatics	0	0
Iceplant	0	0
Coastal Dune ¹	0.230	0.022
Sandy Beach/Mudstone	0.011	0.196
Non-native Grassland	0.679	0.169
Non-native Forest	0.001	0.004
Agriculture	1.366	0.532
Fallow Agriculture	0.956	0.233
Developed/Landscaped	14.770	4.546
Ruderal	3.330	0.558
Total	30.126	8.879

Ilmpacts to Dune Habitat were proposed in the NCRT EIR to be mitigated through implementation of Mitigation Measure BIO-8(b): Construct a Boardwalk in Coastal Dune Habitat. However subsequent design iterations have realigned the trail alignment so it remains in the rail cut rather than above the rail cut on the coastal side (between Stations 86+00 and 90+00, as shown in Figure 2-1, Sheet 2 of 10, bottom). This change in alignment negates the requirement for Mitigation Measure BIO-8(b). The trail realignment would permanently affect the same total acreage of coastal dune (0.08 acres), while reducing impacts to coastal scrub (*Toxicodendron diversilobum* Alliance) from 0.06 acres to 0.05 acres. Moreover, the majority of coastal dune habitat identified within the rail corridor adjacent to the tracks is comprised of unconsolidated, aeolian sand deposits lacking vegetation. These un-vegetated areas do not meet the CDFW sensitive habitat requirement because theylack cover by dominant vegetation Alliances and/or Associations. In addition, keeping the trail in the rail cut would not require construction of a boardwalk which could prove difficult due to unpredictable dune morphology. Overall, the change in impacts would be negligible or slightlyless than the initial trail alignment.

Table 3.4-5: Federal ESA-Listed Species that May Occur within Study Area and Anticipated Effect Determination

Species Name	Status	Effect Determination
Central California Coast Coho Salmon	Endangered	May affect but is not likely to adversely affect
Oncorhynchus kisutch	Critical habitat present May affect but is not likely to adver	
Central California Coast Steelhead	Threatened	May affect but is not likely to adversely affect
Oncorhynchus mykiss	Critical habitat present May affect but is not likely to advers	
California red-legged frog	Threatened	May affect, is likely to adversely affect.
Rana draytonii	Critical habitat (Santa Cruz Unit-1).	May affect, is likely to adversely affect
San Francisco garter snake Thamnophis sirtalis tetrataenia	Endangered	May affect but is not likely to adversely affect

potential impacts to aquatic habitats during construction, best management practices (BMPs) will be installed and maintained to reduce sediment and chemical-laden runoff introductions, properly manage the storage and handling of construction materials, and maintain good housekeeping of the construction site. All BMPs would be managed in accordance with the National Pollutant Discharge Elimination System (NPDES) Stormwater Pollution Prevention Plan (SWPPP) prepared in accordance with the Construction General Permit issued for the state of California. Stormwater BMPs would help to minimize potential effects to aquatic species, and associated suitable habitat, that may be present in the project vicinity. Therefore, the overall effects of potential increased sediment and turbidity as well as potential chemical introductions from construction equipment are anticipated to be discountable and would not modify the habitat characteristics within the action area.

Additionally, due to the distance between planned construction activities and intermittent or perennial streams where coho or steelhead may occur, the dense riparian vegetation surrounding the streams, as well as halting work adjacent to streams between November 1 and May 1, direct effects resulting from discharges are highly unlikely and therefore discountable.

Table 3.4-6 shows the difference in elevation between the existing named, perennial creek outlets, and the proposed trail surface. In most locations, the difference between the proposed trail surface and the creek outlet is greater than 50 feet.

Table 3.4-6: Difference Between Elevation of Existing Stream Outlet and Proposed Trail Elevation

Road Stationing	Creek Name	Creek Outlet Elevation (Feet)	Trail Elevation (Feet)	Elevation Difference (Feet)
32+50	San Vicente Creek	10	67	57
82+00	Liddell Creek	16	75	59
126+00	Yellow Bank Creek	13	73	60
175+50	Laguna Creek	15*	68	53
226+50	Majors Creek	25*	81	56
286+00	Baldwin Creek	20*	54	34

^{*} Outlet locations were estimated based on aerial imagery and outlet elevations were taken from google earth and/or extrapolated from available survey.

The project may result in indirect effects to water quality and stream habitat due to chemical runoff, erosion, and sedimentation from vegetation removal, trail construction, earth disturbing activities, paving operations, temporary road diversion construction and removal, roadway embankment stabilization, and channel/floodplain restoration efforts. The project may result in indirect effects to water quality and stream habitat due to erosion and sedimentation from soil and ground disturbance. Sedimentation can fill deep pool habitats in streams and decrease invertebrate prey base. Sediment also affects primary productivity and invertebrate production that may affect salmonid fry growth, survival, and dispersal. Excessive sediment can also reduce egg development and survival.

Indirect effects may also occur due to vegetation removal within the project area. Removal of riparian vegetation increases erosion rates and subsequently causes sedimentation to downstream receiving waters. Loosening soils from trail construction and placing fills has the potential to introduce sediment into waterways. Removal of vegetation and construction-related ground disturbance in the project area may increase sediment transport to streams and rivers following construction if vegetation is not restored or the disturbed areas are not stabilized with BMPs. BMPs such as temporary soil stabilization and hydroseeding will be implemented to stabilize constructed cut and fill slopes.

The proposed project would increase impervious surfaces within the action area by approximately 11 acres. An increase of impervious surfaces, along with associated soil disturbance can result in the following effects: reduced water infiltration, increased runoff,

erosion, loss of riparian vegetation, undercut banks, and stream channel widening during a flash discharge pattern (e.g., rapid increase in flows during storm events). Increases in impervious surfaces may also lead to greater erosion of adjacent paved trail slopes, or outflow points, thereby increasing sediment discharge into waterways after completion of the project. Impervious surfaces can also collect pollutants such as pesticides, herbicides, fertilizers, gasoline, and other petroleum products, which may discharge into adjacent drainages, wetlands, and riparian areas. These chemicals can contaminate waters and impact aquatic conditions necessary for steelhead and salmon survival.

Changes in water infiltration, runoff effects, stream bank undercutting and channel widening are expected to be minimal due to the distance between the trail construction and intermittent or perennial streams where coho or steelhead may occur. Additionally, a majority of the surrounding lands are vegetated and therefore the increase to runoff rates should be negligible. Additionally, these effects will be minimized through adherence to required sediment control measures, any project permits requirements, and revegetating impacted areas as stipulated in the project specific SWPPP.

The removal of riparian vegetation may increase water temperature, decrease invertebrate forage abundance, decrease stream bank stability, and degrade potential habitat. However, revegetation of disturbed vegetation would reduce the severity of these effects in the long-term. Overall, the indirect effects of the proposed project would be localized and temporary and would not permanently modify the habitat characteristics within the action area.

Based on the above analysis, the proposed project may affect, but is not likely to adversely affect the CCC coho salmon and the CCC steelhead.

While the proposed project could result in temporary impacts to water quality, adherence to the project avoidance and minimization measures would minimize these effects. Therefore, the proposed project may affect, but is not likely to adversely affect critical habitat for the CCC coho salmon and the CCC steelhead. Additionally, EFH within the action area may experience short-term effects, however, the project is not anticipated to modify or degrade any EFH components.

California Red-Legged Frog (CRLF)

Based on the information that CRLFs have been documented in the action area, construction activities could cause direct effects to CRLFs. Direct effects to CRLFs include take from construction activities through harm and harassment from construction equipment and personnel, runoff and sediment introduction, degradation or loss of habitat and associated displacement, and harassment due to increased noise, vibration, and visual disturbances. The proposed project may result in impacts to CRLFs and critical habitat from the construction of the trail and repair and installation of culverts.

An increased presence of personnel and construction equipment would increase the likelihood that CRLFs, that may be present in the project limits, would incur injury from people or equipment. CRLFs found within the action area will be relocated according to project-specific avoidance and minimization measures. Relocation efforts aim to reduce potential direct take of individuals discovered by moving them off site, but may result in direct impacts to individuals by causing stress from being handled.

The loss or degradation of CRLF habitat may occur due to vegetation removal and the installation of the trail which would likely alter existing conditions and habitats. Wetlands, riparian areas, and uplands in the action area that provide habitat for CRLF would be permanently and temporarily impacted by trail construction and culvert replacement. While the replacement of culverts would create temporary habitat disturbance, this work would restore the function of the culverts and remove potential barriers to CRLF passage and dispersal. These improvements would also increase the potential that various habitats or microhabitats are linked and are more easily accessible.

Avoidance and minimization measures, mitigation efforts, and best management practices (BMPs) that aim to reduce habitat degradation and loss are discussed in detail in Section 3.4.4, *Avoidance, Minimization, and/or Mitigation Measures*. These measures would reduce potential of direct effects to the species and help to mitigate the loss of habitat. However, CRLFs are still expected to incur impacts from vegetation removal and habitat alteration activities.

CRLFs may also be impacted from the direct introduction of chemical-laden runoff and sediment into wetland habitats from construction. CRLFs are extremely sensitive to chemicals, and could incur impacts from hazardous construction materials directly released into occupied wetlands or aquatic habitats. Additionally, introduced sediment from construction erosion could affect water quality of CRLF habitat and encourage relocation or result in direct harm or mortality to individuals present. Avoidance and minimization measures will aim to reduce sediment and chemical runoff impacts to the species. With these measures in place, impacts from sediment and chemical-laden runoff are expected to be negligible and insignificant.

Construction would result in increased noise, vibration, and visual disturbances due to the presence of construction equipment and personnel. These disturbances could encourage CRLFs to leave habitat within the action area. Important life events, such as migration, dispersal, foraging, breeding, and egg-laying may be altered from these disturbances. CRLFs are expected to incur impacts from these disturbances. However, to help minimize the potential for take, the project will adhere to numerous avoidance and minimization measures which are outlined in Section 3.4.4, *Avoidance, Minimization, and/or Mitigation Measures*.

CRLFs may be indirectly impacted within wetland or aquatic habitats downgradient of project activities from the introduction of chemical-laden runoff and/or sediment after construction is completed. CRLFs are extremely sensitive to chemicals, and could incur impacts from materials released into waterways that carry runoff into habitat areas. The addition of impervious surfaces from the trail construction could affect water quality of CRLF habitat and encourage relocation or result in harm to individuals present. Additional impervious surfaces can increase stormwater flow into adjacent habitats and lead to greater sedimentation and increased discharges.

Because the proposed project has the potential to result in take to CRLFs, it is anticipated that the project may affect, and is likely to adversely affect the CRLF.

Based on the scope of the proposed project, permanent and temporary impacts to CRLF critical habitat are unavoidable. Implementation of mitigation and minimization measures reduce the severity of these impacts. Because the project would permanently and temporarily affect physical and biological features of CRLF critical habitat, it is anticipated that the project may affect, and is likely to adversely affect CRLF critical habitat.

San Francisco Garter Snake

While it is unlikely that the SFGS occurs within the action area, potentially suitable habitat is present and the species has been documented approximately six miles north of the Project Area. The Proposed Project could cause direct effects to SFGSs through harm and harassment from construction equipment, runoff and sediment introduction, degradation or loss of habitat and associated displacement, and harassment due to increased noise, vibrational, and visual disturbances.

Habitat loss and a reduction in habitat quality are the primary threats to SFGS' and its recovery (USFWS 2006). The loss or degradation of potential SFGS habitat may occur due to vegetation removal and the installation of the trail which would likely alter existing conditions and habitats. If present, construction activity in wetland or aquatic habitats would cause the species to disperse from these areas and potentially seek out less desirable habitats. Increased human activity and the use of construction equipment would create noise, visual, and vibratory impacts which could directly impact the species through harassment, harm, and displacement. However, any loss of potential habitat is expected to be insignificant due to the action area being located south of the species historical range. Although suitable habitat may be present within the action area, it is not likely occupied by the species.

Mortality or displacement of prey species related to construction can additionally affect the species. As was previously discussed, CRLFs have been documented in the action area and the species would likely be affected by the proposed project. Because CRLFs are the primary prey for SFGSs, direct effects to CRLFs could also affect SFGSs if they are present.

SFGSs may also be indirectly impacted within wetland or aquatic habitats downgradient of project activities from the introduction of chemical-laden runoff and/or sediment after construction is completed. The species may also be indirectly affected through the temporal loss of habitat. To help mitigate for the loss, temporarily impacted areas will be restored and reclaimed with native vegetation. Additionally, avoidance and minimization measures that aim to reduce sediment and chemical runoff impacts to wetland habitat will be implemented and maintained post-construction. With these measures in place, indirect impacts from sediment and chemical-laden runoff are expected to be negligible.

Based on the available information, it is inferred that the likelihood of occurrence for the SFGS in the action area is low and consequently, potential effects to the SFGS are considered to be discountable. As a result, it is anticipated that the project may affect, but is not likely to adversely affect the SFGS.

State of California Listed Species

Data from USFWS, the California Natural Diversity Database (CNDDB), and the California Native Plant Society (CNPS) were reviewed and evaluated to identify CESA listed and CDFW special-status plant and wildlife species that occur or have the potential to occur in

the Project Area (CDFW CNDDB 2018, FHWA-CFLHD 2020c). As a result of the data searches, a total of 24 wildlife species, 63 plant species, and six natural communities were considered for analysis. These species were evaluated for presence of required habitat (including soils, climate, disturbance, plant communities, etc.) within the project area, as well as reported location occurrences within the project vicinity and region. Appendix E provides a summary of these species including a description of the species habitat requirement, the presence of suitable habitat, closest occurrence, potential to be impacted by the project, and a determination finding. For species that are CESA listed and CDFW special-status species the analysis indicates that there may be project related affects, however, the project is not anticipated to result in any take of a species. Overall, the impacts to state-listed species would be less than significant with mitigation measures.

3.4.4 Avoidance, Minimization, and/or Mitigation Measures

The following measures will be implemented to reduce potential impacts to biological resources. The full description of the *Proposed Project* avoidance, minimization, and/or mitigation measures is provided in Table 3.13-1.

Mitigation Measure AG-3(c): Regularly Remove Solid Waste and Litter during Operation

Mitigation Measure BIO-9(b): Develop and Implement Wetland Mitigation and Monitoring Plan

Mitigation Measure BIO-2: Conduct Biological Monitoring for CRLF and Other Sensitive Wildlife Species

Mitigation Measure BIO-4: Conduct Breeding Bird Survey and Identify Protective Buffers prior to Construction

Mitigation Measure BIO-5: Implement Measures to Protect Roosting Bats during Construction

Mitigation Measure BIO-6: Implement Dusky-Footed Woodrat Protection Measures During Construction

Mitigation Measure BIO-8(a): Minimize Construction in Sensitive Habitats

Mitigation Measure BIO-8(c): Develop Project-specific Biological Resources Mitigation and Management Plan for Impacts to Biological Resources Resulting from Trail Construction and Operation

Mitigation Measure BIO-8(d): Implement Best Management Practices during Construction

 $\label{lem:mitigation} \textit{Measure BIO-9(a): Minimize Construction-related Activities in Palustrine Emergent Wetlands and Aquatic/Riverine Habitats$

3.5 Cultural Resources

This section describes impacts expected to cultural resources, including historical, archeological, and paleontological resources. Historic built-environment resources may include engineering structures, buildings, objects, and monuments. Archaeological sites include prehistoric and historic evidence of past human occupation of the landscape,

including village sites, shell middens, tool and food processing sites, privies, and refuse deposits. If a project would result in the alteration or destruction any of these resources, impacts to cultural resource may result.

3.5.1 Regulatory Setting

3.5.1.1 Federal

National Environmental Policy Act

NEPA establishes that the federal government use all practicable means to "assure for all Americans . . . culturally pleasing surroundings," and "preserve important historic, cultural, and natural aspects of our national heritage . . . "(42 United States Code [USC] 4331[b][2]).

National Historic Preservation Act

The National Historic Preservation Act (NHPA) of 1966, as amended (54 USC 300101 - 307108), and its implementing regulations, Protection of Historic Properties (36 CFR 800), requires federal agencies to take into account the effects of their actions on historic properties for any federal undertaking. Historic properties are defined as those that are included in the National Register of Historic Places (NRHP) or that meet specific criteria (are "eligible") for listing in the NRHP, which is the official list of America's historic places worthy of preservation. An effect on a historic property is "an alteration to the characteristics of a historic property qualifying it for inclusion or eligibility for the NRHP" (36 CFR 800.16).

3.5.2 Affected Environment

3.5.2.1 History

Prehistory

Santa Cruz County is in the Monterey Bay area, a cultural-historical geographic region that spans the central California coastline from Big Sur northward to just south of San Francisco Bay. This region generally corresponds to southern Costanoan language groups.

Archaeological sites dating to the Paleoindian and Millingstone periods (3500 B.C. or earlier) in the Monterey Bay area are rare and the components are poorly defined. Sites from these periods have been identified, however, north of Santa Cruz in Scotts Valley and at Elkhorn Slough, and include crescent-shaped flaked tools, long-stemmed projectile points, cobble/core tools, and milling slabs and handstones. Archaeological evidence of the Late and Protohistoric periods (A.D. 1200-1769) is poorly represented in the Monterey Bay area, although sites dating to this period have been identified in the Santa Cruz Mountains and inside Santa Cruz city limits. Sites dating to these periods include schist, clamshell, and abalone disc beads; small side-notched projectile points; hopper and bedrock mortars; milling slabs; pestles; and handstones.

For over a quarter century, Native American settlement and subsistence patterns in the Monterey Bay area have been understood in terms of a forager-collector model, which suggests that small mobile foraging groups characterized Monterey Bay area settlement before 2,000 years ago. Foragers were eventually displaced by "collectors," who occupied year-round or semi-permanent residential sites and did not relocate residential sites to seasonal resource patches. More recently, however, the validity of the forager-collector

model for understanding the subsistence and settlement practices from the Monterey Bay Area has been questioned, and Native American settlement-subsistence patterns in the region are a research issue that future archaeological research may help to clarify (Jones 2014).

History

The current project site is located in what was once known as Rancho de Matadero, owned by Mission Santa Cruz until secularization. Sometime in the 1830s, the ranch was split into several smaller ranchos, including Rancho Refugio, which encompassed the southern end of the current project site. Rancho Refugio came under the control of Jose Bolcoff, who was the first to begin dairy ranching on Refugio lands. After Alta California came under the control of the United States, the Bolcoff family began selling off portions of the rancho to American immigrants and had sold the entire rancho by 1859. The Wilder family began buying portions of the rancho and became the sole owners by the mid-1870s. The Wilder family owned the ranch until 1969 when it was transferred to the California State Parks System (Allen et al. 2012).

Santa Cruz's early economy was centered largely on logging, lime production, and tanneries. In response to these growing industries, the City's population grew quickly in the latter half of the 19th century (City of Santa Cruz 2011 2018). In the latter half of the century, Santa Cruz's economy shifted to tourism, a result of railroad access to the area beginning in the 1870s (City of Santa Cruz 2011). One of these early systems was the Santa Cruz Railroad, organized by a group of businessmen from Santa Cruz, Soquel, and Aptos in 1873. The rail line was developed to connect to the Southern Pacific's railhead in Pajaro, after the larger company refused to develop a connecting line to Santa Cruz (Lehmann 2000). The Santa Cruz Railroad was one of three early lines developed in Santa Cruz County in the 1870s, all of which were narrow gauge and subject to the same environmental factors that affected roadways through the region, including flooding and landslides.

Between 1905 and 1907, a subsidiary of the Southern Pacific Railroad known as the Coast Line Railway developed the Davenport Branch Line. This 12-mile long line was developed primarily to deprive the competing Ocean Shore Railway Company of freight traffic from the recently developed Santa Cruz Portland Cement Company in Davenport, approximately nine miles north of Santa Cruz (Robertson 1998). The Ocean Shore Railway Company envisioned a railway connecting San Francisco and Santa Cruz and began construction of the North Coast Railway in 1905. In developing their lines between Santa Cruz and Davenport, the Ocean Shore and Coast Line companies collaborated to design and build trestles that crossed the numerous streams. Understanding that cement was going to be the primary freight source for the railroads, engineers determined wood trestles alone could not handle the weight, and "decided to build temporary trestles at each stream crossing and then immediately fill them in. The fill material was readily available from the huge cuts necessary to level out the grade on either side of each valley" (Lydon 2018). Two sets of tracks (one for each railway) were then set atop the earthen embankments, or ramparts, and tunnels were created on the north side of each valley that allowed water to be conveyed around the trestles and out to sea.

The 1906 San Francisco earthquake resulted in substantial damage to the northern segment of the North Coast Railway and delayed its completion and Ocean Shore Railway was sold in 1923. The Coast Line Railway completed their line in 1907, executing a contract to transport cement from the Santa Cruz Portland Cement Company's Davenport plant. The Santa Cruz Portland Cement Company purportedly provided upwards of 10,000 barrels of cement per day towards the rebuilding effort following the earthquake (Leachman and Prybylski 2017). In addition to supporting the reconstruction of the San Francisco Bay Area, the Davenport Cement Plant contributed some 750 million barrels of cement toward the development of the Panama Canal (Robertson 1998). By 1910, the Davenport Cement Plant was the largest in California and the second largest in the country, producing as much as 1.4 million barrels that year alone (Leachman and Prybylski 2017). Although the Coast Line Railway provided some passenger service between Davenport and Santa Cruz, its primary purpose was the transport of freight from the Davenport Cement Plant (Hunter 2004:8).

Supported by the Davenport Branch Line, the Davenport Cement Plant remained extremely productive throughout the twentieth century. Leachman and Prybylski note that it "contributed cement to the building of prominent structures like the Golden Gate Bridge across San Francisco Bay and the O'Shaughnessy Dam that created the Hetch Hetchy reservoir; it helped rebuild the dry docks at Pearl Harbor after they were attacked in 1941; it utilized a special blend of cement to construct California's aqueducts, the largest system of its kind in the world; and it was awarded the Pan American Exposition gold medal for its part in the construction of the Panama Canal" (Leachman and Prybylski 2017). Rail remained the primary means of transporting this freight throughout this period.

In 1917, the Coast Line Railway was transferred to the Southern Pacific Railroad Company, which operated the Davenport Branch Line until the Southern Pacific merged with Union Pacific Railroad in 1996. The line continued to transfer freight from the Davenport Cement Plant, with three freight trains per week traversing between Davenport and Watsonville, until the Davenport Cement Plant was eventually decommissioned in 2010 (RTC 1997, 2012).

In 2012, the RTC acquired the 32-mile Santa Cruz Branch Lines, which collectively include the Davenport Branch Line (from Davenport to Santa Cruz) and the Santa Cruz Branch Line (from Santa Cruz to Watsonville). The line has not had regular use since the Davenport Cement Plant closed in 2010. The line has been used for rail car storage and special event excursions. The substantially decreased use has resulted in portions of the line becoming covered by sand, water, and vegetation in areas. In June 2018, the RTC entered into an agreement with a new operator to provide rail operations on the Santa Cruz Branch Rail Line and to serve as the common carrier on this line as designated by the Surface Transportation Board (STB). Based on the 2018 Unified Corridor Study, the Santa Cruz Branch Rail Line will remain in public ownership for public transit use by maintaining the rail way tracks and allowing freight and excursion service (RTC 2018).

3.5.2.2 Current Conditions

The cultural resources identified in this section are based on existing literature and information, including Phase I Cultural Resources Study (Jacobs 2017), records search from the Northwest Information Center (NWIC) at Sonoma State University, additional field survey in 2018, and information provided by the California Department of Parks and Recreation.

This resulted in the identification of six resources within the Project corridor: three prehistoric archaeological sites (CA-SCR-10, CA-SCR-56, and CA-SCR-58), and four historicera built-environment resources, including Town of Davenport (P-44-000379), a historic-era pump house (MT-1), the former Davenport Branch Line, and Wilder Ranch Old Coast Road (FHWA 2017; Treffers 2018; California Department of Parks and Recreation 2020). The Proposed Project trail alignment is located next to one additional cultural resource, the Wilder Ranch cultural preserve (P-44-000480), but does not extend into the boundaries of the resource. The historic-era pump house (MT-1) was evaluated for listing in the National Register of Historic Place (NRHP) and recommended not eligible (Jacobs 2017). The remaining cultural resources within the Project corridor are discussed further below.

Prehistoric Archaeological Sites (CA-SCR-10, CA-SCR-56, and CA-SCR-58)

Archaeological sites CA-SCR-56 and CA-SCR-58 within the Project corridor have not been evaluated for listing in the NRHP but are assumed to be eligible. Archaeological site CA-SCR-10 has been previously identified as occurring within the Project corridor. Further evaluation of this site however has determined that this resource does not to extend into the Project area (Jacobs 2017), and therefore is not discussed further.

Town of Davenport (P-44-000379)

The recorded boundary of the Town of Davenport (P-44-000379) is intersected by the Project corridor. However, although the resource boundary extends southwest of Highway 1, the Town is located northeast of Highway 1, outside of the Project corridor. According to documentation on file with NWIC, the town is potentially a historic district that includes some buildings along the northeast side of Highway 1 (Jacobs 2017). Therefore, for the purposes of this project, the Town of Davenport has been assumed to be eligible for listing in the NRHP based on the NWIC documentation and its association with the nearby Santa Cruz Portland Cement Company.

Davenport Branch Line

The former Davenport Branch Line, which extends through the Project corridor, was identified as an historic-era built-environment resource. Therefore, an Historic Resources Evaluation was conducted to determine eligibility for listing in the NRHP and CRHR (Treffers 2018). As a result of the historic resources evaluation, described below, the Davenport Branch Line was determined eligible for listing, and was recorded and evaluated on California Department of Parks and Recreation 523 series forms. The Davenport Branch Line name is used herein to refer to this built-environment resource. The rail line was developed independently of the Santa Cruz Branch Line, which operated between Watsonville and Santa Cruz. Although the Union Pacific eventually dropped the Davenport Branch Line and only used the Santa Cruz Branch Line to refer to the entire rail line between Davenport and Watsonville, the Davenport Branch Line name more accurately describes this resource within its historic context.

The recorded segment of the Davenport Branch Line runs the length of the Project corridor and follows an approximate northwest-southwest alignment from Davenport at its northern end to a point approximately 1.0 mile west of the corporate boundary on the western edge of the City of Santa Cruz.

The segment of the Davenport Branch Line in the Project corridor appears eligible for listing by NRHP under Criteria A and C for its direct association with the Santa Cruz Portland Cement Company in Davenport and its embodiment of a unique construction method relating to its earthen trestle embankments (Treffers 2018). The Davenport Branch Line was specifically developed by a subsidiary of the Southern Pacific Company to serve the then-recently developed Davenport Cement Plant. It was the primary transportation method for moving freight from the plant, which provided cement for the rebuilding of San Francisco following the 1906 earthquake, the Panama Canal, the Golden Gate Bridge, and many other notable projects. In addition, the construction of the trestles and earthen embankments represents a unique method of construction that is characteristic of the early twentieth century.

Although the Davenport Branch Line has been subject to regular maintenance that has resulted in the replacement of original ties, rails, and ballast, these changes appear to be in kind and have not resulted in a loss of integrity. The segment still retains its original alignment, grading, and many other features such as the earthen embankments. It also retains integrity of location, design, setting, workmanship, feeling, and association. Those features that are considered and convey the historical significance of the segment include its alignment, grading, ballast, ties, rail, earthen embankments and overall setting, including limited adjacent agricultural development and unobstructed views of the Pacific Ocean. The Historic Resources Evaluation, North Coast Rail Trail Project, concluded that the approximately 7.5-mile segment of the Davenport Branch Line is eligible for federal register listing (Treffers 2018) (Refer to NCRT EIR 2019, Appendix H).

Wilder Ranch Old Coast Road

The Wilder Ranch Old Coast Road is a linear historic feature newly recorded by State Parks. The feature is found within the Project area at the terminus of the Project alignment at Wilder Ranch and passes in front of the Wilder Ranch Cultural Preserve. The road is still in use by State Parks staff for maintenance vehicles and by bicyclists and pedestrians.

The coast road in the first half of the last century started as a wagon road and has been gradually paved over time. During times when ranching and agriculture were introduced to the northern portion of Santa Cruz County, Old Coast Road was used by residents and travelers similar to its use today. The following is an excerpt from the Santa Cruz Sentinel by Gary Griggs, January 1, 2011.

Mission Street extension marks the beginning of the Old Coast Road. It headed north from Swift Street past the packing sheds and the old Wrigley's building to Moore Creek, where it angled uphill and crossed over the creek. It continued inland a ways and then turned north and essentially followed the present Highway 1 path for about half a mile. At this point, just past the horse stables, there is a driveway that turns off on the right side. This was the old highway, which then swung north and ran along the base of the hill. The old road then turned towards the coast and crossed the present Highway 1 right where the bike path enters Wilder Ranch today. As you pass around the gate and start down toward the ranch buildings you are on the Old Coast Road with the white center line still visible. You can follow the original route as it crosses Wilder Creek and then goes right in front of the old ranch houses. The road heads back up the hill to join Highway 1 where vehicles enter the state park today. It then turned north to follow the present highway alignment.

The portion of the historic road that is within Wilder Ranch State Park, south of Highway 1, appears to be on the original alignment and is now paved. The bridge that crosses Wilder Creek is also noted as a component of the Old Coast Road. The road has been paved and maintained over time and as such, the integrity of the design, materials, and workmanship on the road has been compromised over time, but the road retains integrity of location, setting, some aspects of workmanship, feeling, and association. Therefore, for the purposes of this project, the Old Coast Road has been assumed to be eligible for listing in the NRHP.

3.5.3 Environmental Consequences

3.5.3.1 No Action Alternative

Under the No Action Alternative, there would be no construction-related ground disturbance that could result in adverse effects to undiscovered buried archaeological, historical, or human remains. There would be no adverse effects from introducing fencing and trail use adjacent to a known historical resource, including the Davenport Branch Rail Line and the Town of Davenport. The resource would continue to convey the reasons for its significance for its direct association with the Santa Cruz Portland Cement Company in Davenport and its embodiment of a unique construction method. Therefore, the impacts to cultural resources would be less than significant.

3.5.3.2 Proposed Project Alternative

The Proposed Project could adversely affect historic structures and archeological sites within the Project corridor.

Historic Structures

Town of Davenport (P-44-000379)

Although the resource boundary on file with NWIC extends into the Project corridor, all of the buildings and structures associated with the town are located on the northeast (inland) side of Highway 1. None of these buildings would be directly altered in any way as part of the Proposed Project. Improvements associated with the Proposed Project in the immediate vicinity of the town would be limited to one crossing and parking lot improvements on the southwest (coastal) side of Highway 1. Therefore, the Proposed Project would not result in a change of setting, and would not result in an adverse impact to the Town of Davenport.

Davenport Branch Line

The approximately 7.5-mile segment of the Davenport Branch Line is eligible for federal, state, and local designation (Treffers 2018). Although the segment has been subject to regular maintenance that has resulted in the replacement of original ties, rails, and ballast, these changes appear to be in-kind and have not resulted in a loss of integrity. The resource continues to convey the reasons for its significance for its direct association with the Santa Cruz Portland Cement Company in Davenport and its embodiment of a unique construction method.

Within the Project corridor, the Proposed Project would include the installation of fencing between the trail and agricultural lands at some locations where a natural or geographic

barrier does not exist to prevent trail users from exiting the trail and entering agricultural land. Fence would also be installed in location where steep slopes exists for the protection of trail users. Fencing between the trail and the rail line would also be installed in a phased approach, when the rail line becomes active. The placement of a trail and fencing within the Project corridor introduce a new visual feature and use that would alter the setting of the Davenport Branch Line.

The prominence of the new trail and fencing would be limited due to their size, scale, and materials and it is not anticipated that their installation would visually obscure or directly demolish or remove the physical elements of the Davenport Branch Line. However, the introduction of these new features would be a clearly modern intervention to the rural and largely undeveloped landscape, a character defining feature of the historical resource.

The Proposed Project would also install historic and educational interpretive exhibits along the trail at strategic locations offering a variety of information. The intent of these exhibits is to educate visitors and residents about current issues and stewardship, and to take advantage of the unique opportunity offered by the trail network to physically connect the communities in Santa Cruz County to one another and create ties to its culture and history (RTC 2014). The installation of these exhibits would similarly introduce an additional modern element to the setting.

More importantly, though, the interpretive exhibits would highlight and reinforce the historical significance of the rail line, as experienced by trail users, as the exhibits would provide insight into the history of the rail line, its construction and design, and association with the Santa Cruz Portland Cement Company - historical associations that are not inherently conveyed through the physical features of the Davenport Branch Line.

The Proposed Project has been designed in a manner that avoids altering to a large degree the attributes of the rail line that convey its historical significance and that justify its eligibility for inclusion in the NRHP. Minor improvements to the rail line would be made at proposed rail crossings (see Table 2.1) that would include installation of concrete panels with potential for some work along the rail embankment to stabilize rail ties. The actions under the Proposed Project would negligibly affect the rail line and alter the immediate surroundings of the resource but would not alter the NRHP eligibility of the resource. The physical features that convey the historical significance of the Davenport Branch Line would remain intact, including the alignment, grading, ballast, ties, rail, and earthen embankments.

Wilder Ranch Old Coast Road

The Proposed multi-use trail would be constructed adjacent to and lower than the Old Coast Road for approximately 460 feet (See Figure 2-1 Sheet 10). At the terminus of the Proposed trail alignment, the trail would transition from being adjacent to the agricultural field to the road. There will be no alteration of the road except an asphalt apron would be placed to allow for trail users to exit or enter the trail near the entrance to the Wilder Ranch Cultural Preserve. In addition, signage may be placed at the bridge crossing Wilder Creek to direct bicyclists entering Wilder Ranch from the south along the Coast Road to exit the roadway and use Proposed trail. The Proposed Project would not diminish the feeling or setting that the resource occurs within or the character defining features of the Old Coast

Road. Therefore, the Proposed Project would not result in an adverse impact to the Old Coast Road.

Archeological Resources

Two prehistoric archaeological sites (CA-SCR-56, and CA-SCR-58) are located in or directly adjacent to the Project alignment and are assumed eligible for listing on the NRHP. Based on the NWIC records search results, CA-SCR-58 is within the footprint of the Proposed Project, and CA-SCR-56 is directly adjacent to the Proposed Project alignment.

Construction of the Proposed Project would result in ground disturbance that could disturb buried archaeological sites. Once constructed and in use, there would be increased traffic and human activity that could result in ground disturbance at each archaeological site. The Proposed Project construction limits are outside of the boundary of CA-SCR-58, therefore there will be no impact to this resource. Construction in the vicinity of CA-SCR-56 has limited potential to impact the resource. Based on information from State Parks archeologist, the artifacts in this area are dispersed and unlikely to be disturbed by the Proposed Project (Hyklema, 2019).

The impact of the Proposed Project would be less than significant. Implementation of Mitigation Measures described below, would reduce the impact to unknown potential subsurface historical resources or unique archaeological resources. Any archaeological work conducted in accordance with the mitigation below on State Parks Lands would require an Archaeological Investigation Permit and will be done in consultation with the State Parks archaeologist.

It is anticipated that the Proposed Project would have no adverse effect to the historic properties including archeological sites, the Town of Davenport, the Davenport Branch Rail Line; and Wilder Ranch Old Coast Road, therefore, impacts to historic properties would be **less than significant with mitigation**.

3.5.4 Avoidance, Minimization, and/or Mitigation Measures

The following measures will be implemented to reduce potential impacts to historic properties. The full description of the *Proposed Project* avoidance, minimization, and/or mitigation measures is provided in Table 3.13-1. Mitigation measure CR-3 relates to paleontological resources and is included in Section 3.8, *Paleontological Resources*, of this EA.

Mitigation Measure CR-1(a): Install Historical Interpretive Exhibits prior to Trail Use

Mitigation Measure CR-2(a): Archaeological Capping at the existing prehistoric archaeological sites prior to Project Construction

Mitigation Measure CR-2(b): Conduct Archaeological Monitoring During Construction

Mitigation Measure CR-4: Stop Work if Unanticipated Discovery of Human Remains

Mitigation Measure TCR-1: Conduct Native American Monitoring During Construction

3.5.5 SHPO Concurrence

The request for concurrence on eligibility and effect determinations will be submitted to the California State Historic Preservation Office along with copies of cultural reports prepared for this Project. Coordination with SHPO is ongoing and will be completed prior to initiation of construction.

3.6 Hazards and Hazardous Materials

This section analyzes the impacts associated with exposure to hazards and hazardous materials, including those related to hazardous materials use and development on contaminated sites. The potential risks of roadway accidents involving hazardous materials related to the project and the risk of increased recreational use in wildland fire hazard areas were found to be less than significant in the NCRT EIR (RTC 2019). Therefore, these issues are not discussed further in this environmental assessment.

3.6.1 Regulatory Setting

Hazardous materials, including hazardous substances and wastes, are regulated by many state and federal laws. Statutes govern the generation, treatment, storage, transport and disposal of hazardous materials, substances, and waste, as well as the investigation and mitigation of waste releases, air and water quality, human health and land use.

3.6.1.1 Federal

United States Environmental Protection Agency

USEPA is responsible for enforcement and implementation of federal laws and regulations pertaining to hazardous materials. Federal regulations are codified primarily in Title 40 of the Federal Code of Regulations. The primary legislation includes the Resource Conservation and Recovery Act of 1976 (RCRA) and the Comprehensive Environmental Response, Compensation and Liability Act of 1980 (CERCLA), as amended by the Superfund Amendments and Reauthorization Act (SARA) and the Emergency Planning and Community Right-to-Know (SARA Title III). These laws and associated regulations include specific requirements for facilities that generate, use, store, treat, transport, or dispose of hazardous materials.

The Federal Insecticide, Fungicide, and Rodenticide Act (FIFRA) of 1947 assigned responsibility for regulating pesticides to the United States Department of Agriculture, but the Federal Environmental Pesticide Control Act (FEPCA) was passed in 1972 and transferred this responsibility to USEPA. FIFRA established registration requirements for all pesticides and initiated a rigorous testing procedure that all pesticides must undergo in order to be permitted for use. FIFRA ensures that the use of a permitted pesticide "will not generally cause unreasonable adverse effects on the environment." FIFRA defines the term 'unreasonable adverse effects on the environment' to, in part, mean "any unreasonable risk to man or the environment, taking into account the economic, social, and environmental costs and benefits of the use of any pesticide" (USEPA 2017b).

Other federal Laws include:

- Community Environmental Response Facilitation Act (CERFA) of 1992
- Clean Water Act

- Clean Air Act
- Safe Drinking Water Act
- Occupational Safety and Health Act (OSHA)
- Toxic Substance Control Act (TSCA)

In addition to the acts listed above, Executive Order (EO) 12088, Federal Compliance with Pollution Control Standards, mandates that necessary actions be taken to prevent and control environmental pollution when federal activities or federal facilities are involved.

3.6.1.2 State

Primary state agencies with jurisdiction over hazardous chemical materials management are the California Environmental Protection Agency (CalEPA), Department of Toxic Substances Control (DTSC), and the State Water Resources Control Board (SWRCB). DTSC and SWRCB are departments under CalEPA. Other state agencies involved in hazardous materials management include Department of Industrial Relations (state OSHA implementation), CalOES, DPR, and Caltrans. The CHP and Caltrans are the enforcement agencies for hazardous materials transportation regulations. Hazardous materials and waste transporters are responsible for complying with all applicable packaging, labeling, and shipping regulations.

California Environmental Protection Agency

CalEPA has broad jurisdiction over hazardous materials management in the state. Under CalEPA, the DTSC has primary regulatory responsibility for hazardous waste management and cleanup. Along with the DTSC, the SWRCB is responsible for implementing regulations pertaining to management of soil and groundwater investigation and cleanup. SWRCB regulations are contained in Title 27 of the California Code of Regulations (CCR). Title 22 of the CCR contains additional state regulations applicable to hazardous materials. Title 26 of the CCR compiles those sections or titles of the CCR applicable to hazardous materials.

In January 1996, CalEPA adopted regulations implementing a "Unified Hazardous Waste and Hazardous Materials Management Regulatory Program" (Unified Program). The six program elements of the Unified Program are hazardous waste generators and hazardous waste on-site treatment, underground storage tanks, above-ground storage tanks, hazardous material release response plans and inventories, risk management and prevention program, and Uniform Fire Code hazardous materials management plans (HMMP) and inventories. The program is implemented at the local level by a local agency—the Certified Unified Program Agency (CUPA). The CUPA is responsible for consolidating the administration of the six program elements within its jurisdiction. The CUPA that has jurisdiction over the Project site is the Santa Cruz County Environmental Health Services.

California Department of Toxic Substances Control (DTSC)

DTSC regulates hazardous waste in California primarily under the authority of the federal RCRA, and the California Health and Safety Code. Under RCRA, DTSC has the authority to implement permitting, inspection, compliance, and corrective action programs to ensure that people who manage hazardous waste follow state and federal requirements. As such,

management of hazardous waste in the County is regulated by the DTSC, and enforced by the County Environmental Health Services, to ensure compliance with state and federal requirements pertaining to hazardous waste.

California law provides the general framework for regulation of hazardous wastes by the Hazardous Waste Control Act, passed in 1972. DTSC is the state's lead agency in implementing the Act. Enforcement of regulations has been delegated to local jurisdictions that enter into agreements with DTSC for the generation, transport, and disposal of hazardous materials under the authority of the Act.

California Department of Pesticide Regulation

The DPR monitors the use of pesticides through evaluation and registration of pesticide products before sale or use in California. DPR also evaluates health impacts of pesticides through risk assessment and illness surveillance. DPR conducts comprehensive assessments of pesticide risks to all populations from exposure via air, water, and food, and in the home and workplace. All reported pesticide-related illnesses are investigated and DPR uses this data to evaluate its regulatory program and to refine applicable safety rules. DPR additionally monitors potential health and environmental impacts of previously registered pesticides, helping find ways to prevent future contamination.

3.6.2 Affected Environment

3.6.2.1 Hazards Associated with Adjacent Agriculture

The 7.5-mile-long Project corridor runs adjacent to agriculture for approximately 4.7 miles of the length of the trail, or approximately 63 percent of the alignment. A variety of chemicals are used and stored on agricultural properties along the corridor, including pesticides, herbicides, and nutrients. The potential hazards associated with these chemicals are described below.

Agricultural Pesticides

The County of Santa Cruz County Office of the Agricultural Commissioner (Agricultural Commissioner's office) retains a registry of pesticides used on individual agricultural parcels in the County. Pesticide Use Records (PUR) for the North Coast area from November 2012 to November 2017 are included in Appendix E of the NCRT EIR (RTC 2019). PURs for the North Coast area show that pesticides were applied 4,242 times from November 2012 to November 2017, with approximately 95 percent of these occurring by ground application. Over half of pesticide applications between 2012 and 2017 occurred during the three-month period of July, August, and September, and 88 percent occurred between May and October. Over 140 different pesticides were applied during this period.

In addition to being applied on crops in and adjacent to the Project corridor, pesticides are stored on agricultural properties along the alignment.

Historical agricultural operations in the Project vicinity likely used organophosphate and/or organochlorine pesticides, and residual amounts of these chemicals could exist in surficial soils along the Project corridor.

Symptoms of acute exposure to organophosphate may include numbness, tingling sensations, incoordination, headache, dizziness, tremor, nausea, abdominal cramps, sweating, blurred visions, difficulty breathing or respiratory depression, and slow

heartbeat. Very high doses may result in unconsciousness, incontinence, and convulsions or fatality. Some organophosphates may cause delayed symptoms beginning one to four weeks after an acute exposure, which may or may not have produced immediate effects (USEPA).

Symptoms of acute exposure to organochlorines may include headache, dizziness, nausea, vomiting, tremors, confusion, and hyperesthesia and paresthesia of face and extremities. Organochlorines are absorbed from the gut, by the lungs, and across the skin in varying degrees. Severe poisonings of organochlorines can result in convulsions, respiratory depression, or coma (USEPA 2013).

The only fumigant currently used in the North Coast area is Telone II, which is used to control nematodes, insects, and disease organisms in soil. The active ingredient in Telone II is 1,3-Dichloroproene (1,3-D). 1,3-D is sprayed on the ground or injected into the soil. In soil, the product can exist as a gas or a liquid, with a half-life of up to 69 days. 1,3-D evaporates quickly when discharged to surface water, with an estimated half-life of 50 hours. Human exposure is most likely to occur through the air, following the compound entering the atmosphere after its application to soils. Exposure poses health risks to humans, although the risks are not yet fully understood and estimates of human health impacts rely on animal studies (US EPA 2008).

Acute or short-term inhalation exposure to high concentrations of 1,3-D may cause upper respiratory symptoms, eye irritation, dizziness, and runny nose. Chronic or subchronic (moderate) exposure may be toxic to some organs, including the liver, bladder, kidney, and lungs. 1,3-D is considered to be a likely carcinogen to humans, for both inhalation and oral exposure. Carcinogenicity is considered to be the most critical public health concern associated with 1,3-D. The difference in exposure risks between children and adults is undetermined (CalEPA 2006). It should be noted that there have been no complaints to the Agricultural Commissioner regarding Telone II in the North Coast area (Sanford 2018).

In 2015, DPR completed a scientific study of the inhalation risks of 1,3-D. Based on this research, DPR implemented limits on 1,3-D in 2017. The restrictions limit public exposure throughout the state to 1,3-D, due to the risks that were determined for instances of nearby, prolonged exposure. For trail users passing by a field that was treated with 1,3-D, the degree of exposure would be characterized as short-term/acute ambient exposure. CalEPA's study of 1,3-D did not determine this degree of exposure to be a health risk for adults or children.

3.6.2.2 Hazards Associated with Historical Rail Uses

The Project corridor primarily aligns with the Santa Cruz Branch Rail Line corridor. This rail line was established in 1905. Potential hazards associated with historical rail uses include the presence of residual chemicals and the potential presence of asbestos and lead.

Residual Chemicals

Some historic railroad operations involved the use of chemicals that may result in present-day contamination. The most commonly reported contamination along rail lines comes from metals, pesticides (e.g., lead arsenate), and constituents of oil or fuel (petroleum products).

These chemicals have been associated with railroad operations. Arsenic in the soil along a rail right-of-way (ROW) may come from old railroad ties dipped in an arsenic solution, arsenic weed-control sprays, and arsenic-laced slag used as railroad bed fill. However, arsenic is also a naturally-occurring substance, so arsenic present in the soil may be partially or entirely resulting from background concentrations. Lubricating oil and diesel that dripped from the trains are likely sources of the petroleum product contaminants found along rail lines.

Additionally, the creosote used to protect the wooden railroad ties from decay is known to contain polynuclear aromatic hydrocarbons (PAHs). Some PAHs are known to be human carcinogens. With regard to the potential for creosote to leach into adjacent soil and groundwater, creosote is generally not a mobile compound. Therefore, the likelihood of creosote traveling far from a source area is considered low.

Additional sources of contaminants associated with the rail line may include arsenic from pesticides, heavy metals for wood preservatives, and lead or mercury from fuel combustion or leaking gauges (Greene-Roisel and Fogt 2004; Rails-to-Trails Conservancy 2004).

In 1997 A Phase 1 Preliminary Site Assessment (ESA) was conducted to support the RTC's purchase of the Santa Cruz Branch Rail Line. This assessment was conducted for 31.6 miles of the Davenport and Santa Cruz Branch Lines, collectively referred to as the Santa Cruz Branch Rail Line (Geomatrix 1997). The assessment encompassed the 7.5 miles of the Proposed Project from Davenport south to Wilder Ranch State Park (milepost 31.1 to milepost 23.6). It included site reconnaissance, review of historical documents, background research and interviews, and an environmental regulatory file review. Findings from that reconnaissance included:

- No known rail derailments or spills within the proposed project limits; and,
- On-site features that are within the proposed project limits that potentially could affect environmental conditions were identified from the historical review. These features include an engine house and potential underground storage tank (UST) at MP 26.69. No other potential environmental features were observed during field reconnaissance. Based on the findings of the preliminary site assessment, it was recommended that a Phase II investigative program be performed to evaluate whether historical features at the engine house and potential UST at milepost 26.69 affect environmental conditions within the project limits.

Phase II investigations and human health risk assessment consisted of advancing soil borings to collect soil samples at targeted and systematic locations along the Branch Line identified in the 1997 Phase I report and during site reconnaissance in 2005 and 2009. The analytical results for soil samples collected were compared to screening level criteria to evaluate whether environmental impacts were present along the Branch Line corridor (AMEC Geomatrix 2009).

_

³ Naturally-occurring arsenic is typically present at concentrations greater than risk-based screening criteria, which are derived based on an excess cancer risk level of 1x10⁶. As such, it is appropriate to evaluate the presence of arsenic based on its background concentration and estimate the incremental risk for exposure to arsenic from concentrations greater than the background. Due to the range of arsenic concentrations along the rail line reflected in the Phase II ESA, it was uncertain what arsenic concentrations represented naturally occurring conditions or arsenic concentrations attributable to an impact. Therefore, additional samples were collected during the 2009 Phase II investigation (AMEC Geomatrix 2009).

During the Phase II investigations, arsenic was detected at concentrations above environmental screening levels (ESLs). Since naturally-occurring arsenic concentrations typically are present at levels greater than the risk-based screening thresholds, the ESLs are not directly applicable, and it is appropriate to evaluate the background arsenic concentration.

Therefore, as part of the 2009 Phase II investigation, additional samples were collected to develop a sufficiently large data set of arsenic concentrations in soil along the Branch Line to calculate a site-specific background concentration. The analysis method for determining background arsenic threshold concentration followed the CA Department of Toxic Substances Control protocol. A site-specific background threshold value of arsenic in soil for the Santa Cruz Branch Rail Line was calculated to be 14.4 mg/kg based on 74 samples taken deeper than 1.5 feet below ground surface. A concentration of arsenic of 14 mg/kg in soil boring SB-05-10 taken within the project area at a depth of 10 feet provides further evidence that the background concentration of 14.4 mg/kg is representative of the proposed trail project along the north coast. The west side of the City of Santa Cruz has a background arsenic concentration of 13.67 mg/kg which is also consistent with the area along the north coast. This background level is within approximately 2.5 miles of the southern boundary of the Project area.

Geophysical survey at the presumed location of the potential UST at milepost 26.69 was conducted as recommended from Phase I. The presence of the UST could not be confirmed by the geophysical survey; therefore, targeted soil samples were collected within this area to evaluate potential environmental impacts from this historical feature.

Targeted soil sampling was conducted to address the engine house and potential UST at MP 26.69. Two borings were conducted at this location and samples were analyzed for total petroleum hydrocarbons (TPH) associated with gasoline (TPHg), diesel (TPHd), PAHs, Title 22 metals, and VOCs at depths of 1, 5 and 10 feet. TPHg and VOCs were not detected in any of the samples analyzed. TPHd, PAHs, and metals were detected at concentrations below their respective 2005 and 2009 Environmental Screening Levels (ESLs) or applicable background concentration.

Systematic soil sampling occurred in 2005 within the proposed project limits, to evaluate the possibility that railroad operations resulted in pervasive environmental impacts along the entirety of the railroad corridor. The sampling in the agricultural north, ranged from MP 26.11 to MP 27.00. It included 4 boring locations at MP 27.00, 26.65, 26.36, and 26.11, at varying depths up to 3 feet. It should be noted that borings were located along the rail line close to agricultural activities where pesticide and arsenic levels can be assumed to be the highest due to herbicide use from both the railroad and farming activities. Samples were analyzed for TPHd, TPHmo (associated with motor oil), PAHs, select metals, and pesticides. TPHd, TPHmo, PAHs, metals and pespsticides were not detected at concentrations above their respective ESLs or applicable background concentrations (AMEC Geomatrix 2009).

Based on the Phase I and Phase II site assessments, no further field investigation or testing should be needed as the soil contaminant concentrations within the Project area are below or at the screening level thresholds or applicable background concentrations.

Asbestos and Lead

Existing structures along the rail line, such as crossing gates, switch boxes, and other small supporting enclosures or appurtenances, were constructed between 1903 and 1977 (RTC 2012). Due to their age, many structures may have been built with materials containing friable asbestos and lead-based paint.

Asbestos is made up of microscopic bundles of fibers that may become airborne when asbestos-containing materials (ACM) are damaged or disturbed. When these fibers get into the air they may be inhaled into the lungs, where they can cause significant health problems (USEPA 2017a). Beginning in the late 1970s, asbestos was phased out for building and construction purposes.

Lead is a highly toxic metal that was used for many years as a component of consumer products. Sources of lead include the manufacturing and recycling of batteries, paint, ink, ceramics, ammunition, urban dust, and secondary lead smelters. Excessive exposure can result in the accumulation of lead in the bloodstream, soft tissues, and bones. Children are particularly susceptible to lead-related health problems as it is easily absorbed into developing systems and organs. In 1978, the federal government required the reduction of lead in house paint to less than 0.06 percent lead. Lead paint used on older structures continues to pose a public health hazard unless and until it is abated. Inspection, testing, and removal of lead-containing building materials must be performed by state-certified contractors required to comply with applicable health and safety and hazardous materials regulations.

3.6.2.3 Hazardous Materials Sites

A Radius Report was completed for the Project corridor by GeoSearch (2018) to identify features, historical uses, or activities that could be associated with environmental impairment of soil and groundwater along the trail corridor. The Radius Report included review of historical topographical maps, historical aerial photographs, and publicly maintained and available records pertaining to on-site and nearby environmental investigations, chemical use, and the possible presence of underground storage tanks.

As shown in Table 3.6-1, the Radius Report identified 28 potentially hazardous material sites on federal and state listings within 0.25 mile of the Project corridor. Seven sites were identified as historical toxic or hazardous material release sites (refer to the bold listings in the far-right column of the table), indicating that they could still pose a threat to human health or the environment. Two of these sites, Map ID Number 6 and Number 9, were cleaned up and closed. Due to the nature of the site, the Wilder Ranch Burn Dump is analyzed alongside the release sites even though it is not identified as having a release event. The dump is discussed in further detail below along with the five other sites.

- Map ID Number 3 (Lorenzi Ranch). According to GeoSearch, the property contained an underground storage tank that had leaked gasoline into the surrounding soil. According to GeoTracker, the cleanup status of the site is "Completed Case Closed," but the case summary report (dated December 29, 1992) contains no remedial actions.
- Map ID Number 6 (Fambrini Farms). According to GeoSearch, a leaking underground storage tank
 (LUST) of gasoline was discovered in March 2004, site assessments occurred through October

2005, and remediation activities took place through August 2006 (GeoSearch 2018). This case was closed with a completed status in April 2014.

- Map ID Number 7 (Northbound Highway 1 Marine View Ave). According to GeoSearch, a dump truck struck rocks causing a release from its saddle fuel tanks onto dirt on this property in April 1999 (GeoSearch 2018). The property owner had contacted the County office of Environmental Health for remediation of the site, but no remediation measures are recorded for this release site.
- Map ID Number 9 (Ocean View Gas). According to GeoSearch, a release of waste oil, motor oil, hydraulic fluid, or lubricating oil occurred on this property in 1989 (GeoSearch 2018). Soil excavation was undertaken to remove some limited contaminated soils observed during the tank removal. This release site was given a case closure status in July 2012.
- Map ID Number 12 (Bonny Doon Road). Two release events are associated with this listing: A 1996 release of 25,000 pounds of ammonium nitrate which was cleaned up; and a release of transmission oil in 1998 that was also cleaned up.
- Map ID Number 14 (Wilder Ranch Burn Dump). Although not identified as a release site, there is unknown potential for aerially deposited contaminants because materials were burned at the site and because records regarding the site are limited. According to the SEMS report contained in the GeoSearch Radius Report, the Wilder Ranch Burn Dump is not listed on the National Priority List (NPL), and it is a removal site only, indicating that no site assessment work is needed. The non-NPL status was effective November 30, 2001.
- Map ID Number 15 (Davenport Cement Plant). This site includes numerous releases between 1994 and 2008. The release events included diesel fuel, hydraulic oil, calcium hydroxide, motor oil, and lime flurry. According to the response to closure investigation report available on GeoTracker (dated February 7, 2018), the property is still required to undertake remediation. The site status is open with potential contaminants of concern including arsenic, diesel, heating oil, fuel oil, naphthalene, PAHs, TPHs, waste oil, motor oil, hydraulic oil, and lubricating oil. Potential media of concern include groundwater, sediments, and soils.
- Map ID Number 23 (Lundberg Studies, Inc.). The listing includes release of lead compounds. The status of the site is inactive as of November 12, 2006.

3.6.3 Environmental Consequences

3.6.3.1 No Action Alternative

Under the No Action Alternative, there would be no construction-related activities that could disturb contaminated soil, exposing the public or environment to hazardous materials. Further, without the new trail, there would be no increased exposure of trail users and maintenance personnel to pesticides and other hazardous chemicals from routine agricultural operations. The impact from hazards and hazardous materials would be less than significant.

3.6.3.2 Proposed Project Alternative

Trail User Exposure to Pesticides and Other Hazardous Materials

Under the Proposed Project, the alignment would be located adjacent to active agricultural operations that use pesticides and other hazardous chemicals routinely for agricultural

operations. Thus, trail users and trail maintenance personnel could be exposed to these hazardous materials during and after their application on adjacent properties.

Construction workers, trail users, and maintenance personnel could be exposed to agricultural chemicals through ingestion, inhalation, and dermal contact. The most likely paths of exposure are ingestion and inhalation of the chemicals during and after they are applied to crops on adjacent properties. Each chemical has a certain "breakdown period," which is the time it takes for the chemical to dissipate. Regulations for some chemicals do not permit any human contact with the area sprayed until the chemical has dissipated down to acceptable levels. The re-entry periods (i.e., the period of time after which a person may re-enter the area in which the chemical was applied) following application of the chemical are specified on the chemical label and by regulation. The Santa Cruz County Agricultural Commissioner's office requires that pesticide users strictly adhere to the chemical label and other applicable regulations.

The only fumigant currently used in the North Coast area is Telone II (active ingredient 1,3-D), which made up approximately 4.8 percent of the area's pesticide application between 2012 and 2017. Telone II is applied to conventional (non-organic) Brussels sprouts along the Project corridor during the late spring and early summer, a time when the trail is likely to be used most actively. However, Telone II is typically applied during early morning hours that would likely not coincide with peak trail use times.

As discussed in Section 3.3, *Agricultural Resources*, application of Telone II is prohibited within 100 feet of any occupied structure, and this buffer must be maintained for seven days following application (Santa Cruz County Agricultural Commissioner 2017b). These buffer restrictions do not currently apply to transient uses, like the Proposed Project. State Parks indicates that existing agricultural operators on State Parks property informally implement a 50-foot application exclusion zone between public trails and pesticide application (Spohrer 2018). Therefore, Telone II application would not likely occur within 50 feet of the trail, but the potential exists for application within 100 feet of the trail. As such, trail users or maintenance personnel could be exposed to this restricted-use pesticide when on the trail. Risk of exposure to Telone II would increase if trail users or maintenance personnel enter the adjacent agricultural lands within seven days of Telone II application (whether trespassing or for off-site maintenance, such as litter removal).

For trail users passing by a field that was treated with this pesticide, the degree of exposure would be characterized as short-term/acute ambient exposure. A scientific study of the active ingredient in Telone II (1,3-D) did not determine this degree of exposure to be a health risk for adults or children (CalEPA 2015). The transient nature of contact with 1,3-D for trail users would limit exposure, as trail users would not remain stationary in the most intensive contact zone.

For non-fumigant pesticides, the risk of exposure for trail users and maintenance personnel would result primarily due to dermal skin contact or ingestion. Because the potential exists for trail users to trespass onto adjacent agricultural property after pesticides have been applied (as discussed in Section 3.3, *Agricultural Resources*), trails users could become exposed to potentially dangerous chemicals. Exposure to pesticides could result in a variety of deleterious health effects.

Table 3.6-1 Hazardous Materials Sites near the Project Corridor

Map ID Number	Site Name	Site Location	Distance from Project Corridor (feet) ^a	Database Reference ^b
1	Coast Dairies and Land Co.	Highway 1 Mile Marker 264, Davenport, CA 95017	0	HWTS
2	Pacific Mariculture Abalone	5515 Coast Road, Davenport, CA 95017	58	FRSCA, PCSR09
3	Lorenzi Ranch	5511 Coast Road, Santa Cruz, CA 95060	58	GeoTracker, FRSCA, HIST CORTESE, HWTS, LUST
4	Rancho Los Palmas	7201 Coast Road, Davenport, CA 95017	100	FRSCA
5	Kurt Zeiher	6511 Coast Road, Davenport, CA 95017	143	SWEEPS
6	Fambrini Farms	Highway 1 South of Davenport, CA 95017	164	GeoTracker, FRSCA, HISTUST, LUST
7	N/A	Northbound Highway 1 Marine View Ave, Davenport, CA 95017	211	CHMIRS, ERNSCA
8	Cash Store LLC	1 Davenport Ave, Davenport, CA 95017	243	HWTS
9	Ocean View Gas	490 Highway 1, Davenport, CA 95017	259	<u>GeoTracker</u> , FRSCA, HIST CORTESE, HIST UST, LUST, SWEEPS
10	Davenport Old Town Pump Station	30 Fair Ave, Davenport, CA 95017	264	FRSCA
11	P Bargiacchi and Son	2101 Coast Road, Santa Cruz, CA 95060	306	HISTUST
12	N/A	Bonny Doon Road, Santa Cruz, CA	306	CHMIRS, ERNSCA, HMIRSR09
13	R J Fambrini – Home Ranch	Santa Cruz, CA	343	GeoTracker
14	Wilder Ranch Burn Dump	Wilder Ranch State Park, Santa Cruz, CA 95060	375	FRSCA, SEMS
15	Davenport Cement Plant ^c	Highway 1, Davenport, CA 95017	385	AIRSAFS, <u>CHMIRS</u> , GeoTracker, ECHOR09, EMI, <u>FRS CA</u> , HISTUST, HWTS, <u>ICIS</u> , ICISNPDES, LDS, MRDS, MSHA, NPDES, NPDESR09, PCSR09, RCRANGR09, SEMSARCH, SWIS, <u>TRI</u> , WMUDS
16	R J Fambrini – Petes Upper	Santa Cruz, CA	391	GeoTracker
17	Jacobs Farm	1751 Coast Road, Santa Cruz, CA 95060	422	ABST, GeoTracker, FRSCA, HISTUST, HWTS
18	Sunset Farms Inc.	3451 Coast Road, Santa Cruz, CA 95060	433	ABST, FRSCA, HISTUST
19	Pacific Elementary	50 Ocean St., Santa Cruz, CA 95060	475	FRSCA
20	Santa Cruz Biotechnology Inc.	5322 Coast Highway 1, Santa Cruz, CA 95060	475	FRSCA, HWTS
21	Wilder Ranch Historic State Park	1401 Coast Road, Santa Cruz, CA 95060	544	FRSCA, HWTS
22	N/A	Davenport Fire Department, Davenport, CA 95017	681	FRSCA
23	Lundberg Studies Inc.	131 Old Coast Road, Davenport, CA 95017	834	ECHOR09, FRSCA, HWTS, NPDES, <u>TRI</u>
24	David G Willis	3642 Coast Road, Davenport, CA 95017	866	HISTUST
25	Davenport Mill	133 Marine View Ave, Davenport, CA 95017	866	ECHOR09, FRSCA

Map ID Number	Site Name	Site Location	Distance from Project Corridor (feet) ^a	Database Reference ^b
26	Vernon Russel Thompson	2691 Highway 1, Santa Cruz, CA 95060	945	ABST, FRSCA, HISTUST, HWTS
27	Wilder Sand Plant	Santa Cruz County, Santa Cruz, CA 95060	1,114	MINES
28	Granite Rock Co.	1800 Coast Road, Santa Cruz, CA 95060	1,162	ECHOR09, FRSCA, HWTS, NPDES

^a Distance listed is the nearest distance from either the Proposed Project or Alternative 1 (whichever is closer)

State Listings:

Above Ground Storage Tanks (ABST)

Historical Underground Storage Tanks (HISTUST)

Statewide Environmental Evaluation and Planning System (SWEEPS)

Geotracker Cleanup Sites (GeoTracker)

Leaking Underground Storage Tanks (LUST)

Solid Waste Information System Sites (SWIS)

California Hazardous Material Incident Report System (CHMIRS)

Emissions Inventory Data (EMI)

Hazardous Waste Tanner Summary (HWTS)

Land Disposal Sites (LDS)

Mines Listing (MINES)

National Pollutant Discharge Elimination System Facilities (NPDES)

Historical Cortese List (HIST CORT ESE)

Waste Management Unit Database (WMUDS)

Source: GeoSearch 2018 (refer to NCRT EIR, Appendix J)

Federal Listings:

Emergency Response Notification System (ERNSCA)

Resource Conservation and Recovery Act – Non-Generator (RCRANGR09)

Superfund Enterprise Management System (SEMS)

Superfund Enterprise Management system Archived Site Inventory (SEMSARCH)

Aerometric Information Retrieval System/Air Facility Subsystem (AIRSAFS)

Enforcement and Compliance History Information (ECHOR09)

Facility Registration System (FRSCA)

Hazardous Materials Incident Reporting System (HMIRSR09)

Integrated Compliance Information System (ICIS)

Integrated Compliance Information National Pollution Discharge Elimination System (ICISNPDES)

Mine Safety and Health Administration Master Index File (MSHA)

Mineral Resource Data System (MRDS)

National Pollutant Discharge Elimination System (NPDESR09)

Permit Compliance System (PCSR09)

Toxics Release Inventory (TRI)

^b Database acronyms are defined below. **Bold and underlined** indicates release database listing.

^c The Davenport Cement Plant is referred to in the GeoSearch database as RMC Lonestar Cement Plan.

As described in Section 2.1.2, *Action Alternative (Proposed Project)*, the Proposed Project contains several design and operational features, such as fencing, intended to limit the exposure of trail users to pesticides and other agricultural chemicals. In many locations, the trail would be in the existing railway cut, and in that case, there is a physical barrier such as a slope and/or dense vegetation where pedestrians and bicyclists would not be able to exit the trail. In addition, notices would be posted at entrances to the trail advising of ongoing agricultural activities, and stating that the trail user agrees to use the trail at his/her own risk. Through these notices, trail users would be advised that agricultural operations will be occurring and may include agricultural dust and pesticide spraying in accordance with State and local laws and ordinances.

In addition to the above design features, numerous federal, state, and local regulations regarding the use, transportation, and disposal of hazardous materials and waste exist. Compliance with applicable federal, state, and local regulations would reduce exposure hazards from adjacent agricultural operations.

The impact of the Proposed Project would be **less than significant with mitigation**. Implementation of mitigation measures identified in Section 3.3, *Agricultural Resources*, would reduce the impact of exposing trail users and maintenance personnel to pesticides and other agricultural chemicals during and after their application on adjacent properties to a less than significant level.

Ground Disturbance Could Release Soil Contaminants

Although the Proposed Project is not located on a site that is included on a list of hazardous materials sites compiled pursuant to Government Code Section 65962.5, several hazardous materials sites are located nearby. Although the release cases are closed, there is the potential for residual impacts to be present in soil and groundwater. Ground-disturbing activities during construction could result in exposure of construction personnel and the public, including future trail users, to existing contaminants from the former releases at listed sites (the Davenport Cement Plant), historic rail operations, and dust particles associated with these releases and prior pesticide application on adjacent properties.

Listed Hazardous Materials Sites

The Proposed Project would not be located on a site that is included on a list of hazardous materials sites compiled pursuant to Government Code Section 65962.5, but several hazardous materials sites are located near the trail alignment. Therefore, some risk exists that construction activities could expose construction personnel and the public to health hazards by inadvertently releasing contaminants that could be present.

The majority of the release sites identified in Table 3.6-1 would not pose a potential threat to human health or the environment due to closure status, past remediation, distance from the Proposed Project alignment (164 feet to 834 feet), or a combination thereof.

The Davenport Cement Plant (Map ID Number 15), is considered an open case and is currently undergoing remediation. The multiple releases at this property may have caused groundwater contamination, potentially allowing the contaminants to leach into soils in the Proposed Project area. At 385 feet north of the northern terminus of the Proposed Project,

this release could pose a potential hazard from ground-disturbing activities during construction.

Although the Wilder Ranch Burn Dump (Map ID Number 14) is not a release site and is listed as a non-NPL site, it is unknown whether the Proposed Project would result in impacts as available documentation regarding the closed case listing for this site was lacking.

Historic Use

Former rail use in the Proposed Project corridor could pose a hazard during soil disturbing activities during construction. The historic use as a railroad line presents the potential that the corridor is contaminated with arsenic, heavy metals, pesticides, herbicides, PAHs, TPHs, and other contaminants associated with rail operations. As discussed in Section 3.6.2 under *Residual Chemicals*, the Phase II site assessment soil borings advanced along the Project corridor detected the presence of TPHs, PAHs, pesticides, and metals. No contaminants were detected by the Phase II site assessment soil borings at concentrations above the respective contaminant's industrial environmental screening level or applicable background concentration. Based on the site assessments, residual contaminants would not pose a hazard from ground-disturbing activities.

Contaminated Dust Particles

Ground-disturbing activities during construction could result in existing contaminants from the former releases at the Davenport Cement Plant, historic rail operations, and prior pesticide application on adjacent properties being spread via dust particulates or direct worker contact and exposure. Members of the public using existing informal blufftop trails, including trails crossing the Proposed Project corridor to provide access to area beaches, could also be exposed to dust particulates. In addition, improper handling and disposal of contaminated soils could pose a health risk to people.

Mitigation would be required to ensure that potentially hazardous materials are identified and properly handled during construction. The impact of the Proposed Project would be **less than significant with mitigation**.

3.6.4 Avoidance, Minimization, and/or Mitigation Measures

Based on previous hazardous material site investigations, the evidence does not support a need for further hazardous materials testing. However, based on continued coordination between RTC and California EHS, the following measures will be implemented if required to reduce the potential for hazardous materials impacts:

Mitigation Measure HAZ-4(a): Conduct Soil Sampling and Implement Necessary Remediation Mitigation Measure HAZ-4(b): Prepare and Implement Soils Management Plan

3.7 Hydrology and Water Quality

This section evaluates potential impacts relating to hydrology and water quality on and around the Project corridor. This analysis includes review of surface water, runoff patterns, and water quality. Based on the NCRT EIR analysis, it was determined that the Project would not deplete groundwater supplies nor substantially interfere with groundwater

recharge (see Section 3.9 of the NCRT EIR, RTC 2019). Therefore, this topic will not be discussed further. Potential impacts to wetlands and waterways in the Project area are discussed in Section 3.11, Wetlands and Other Waters of the U.S.

3.7.1 Regulatory Setting

3.7.1.1 Federal

The Federal Water Pollution Control Act of 1972, as amended by the Clean Water Act (CWA) of 1977, dictates water quality standards and regulates the discharge of pollutants from point sources into waters of the U.S. The overall goal of the CWA is "to restore and maintain the chemical, physical, and biological integrity of the Nation's waters." Section 303 of the act requires states to develop or adopt and implement water quality standards. This consists of designating the use of waters and setting water quality criteria. In addition, each state identifies impaired waters (also known as the 303(d) list) that require additional measures and a long-term plan to bring such waters up to water quality standards. Under Section 304(a), the EPA also issues recommended water quality criteria that aid states in developing these standards.

Section 402 and Section 404 of the CWA set forth the permitting programs to regulate discharges into waters of the U.S. Section 402 establishes the NPDES permitting program, which requires a permit for any point source discharge (excluding dredged and fill material) into a water of the U.S. As discussed in Section 3.11, *Wetlands and Other Waters of the U.S.*, Section 404 regulates the discharge of dredged and fill materials into waters of the U.S. As part of the goal of maintaining water quality standards, any entity requiring a permit, commonly a Section 404 permit, needs to obtain water quality certification from the state.

3.7.1.2 State

The Porter-Cologne Act, enacted by the State of California in 1969, provides the State Water Resources Control Board authority over state water rights and implementation of water quality policy. This act also establishes Regional Water Quality Control Boards; the Project is located within the jurisdiction of the Central Coast Regional Water Quality Control Board. Regional Water Quality Control Boards are responsible for issuance of 401 Water Quality Certifications and NPDES permits. Santa Cruz County is within the Central Coast Regional Water Quality Control Board (CCRWQCB) jurisdiction. Water quality objectives for receiving waters in Santa Cruz County are specified in the Basin Plan prepared by the CCRWQCB, in compliance with the federal CWA and the Porter-Cologne Act. The plan identifies existing and potential beneficial uses for waterbodies within the basin, water quality objectives, and water quality standards.

3.7.2 Affected Environment

3.7.2.1 Watersheds

The California Department of Water Resources (DWR) divides surface watersheds in California into ten Hydrologic Regions (HR). This region covers approximately 7.25 million acres and includes all of Santa Cruz, Monterey, San Luis Obispo, and Santa Barbara counties, as well as parts of San Benito, San Mateo, Santa Clara, and Ventura counties (DWR

2009). The DWR subdivides HRs into Hydrologic Units (HU) that are commonly known as watersheds. In the Central Coast HR, the Project corridor is located in the Big Basin HU (CDF 2004). The Central Coast Regional Water Quality Control Board (CCRWQCB) governs basin planning and water quality in the Big Basin HU (CCRWQCB 2019). The DWR further subdivides HUs into Hydrologic Areas (HA) and Hydrologic Sub-Areas (HSA). The Project is located in the Santa Cruz HA and the Davenport HSA. The Davenport HSA is a coastal watershed that drains an area of approximately 106 square miles. The southern boundary of the watershed is just west of Santa Cruz, at Natural Bridges State Beach. The watershed extends north to the headwaters of Waddell Creek, which begin in Big Basin Redwoods State Park near the San Mateo/Santa Cruz county boundary. Waddell Creek discharges to the Pacific Ocean just south of Año Nuevo State Park.

As of the date of this analysis, the *Water Quality Control Plan for the Central Coastal Basin* – June 2019 Edition (Basin Plan) shows the Project corridor as located in the Big Basin HU and under the jurisdiction of the CCRWQCB (CCRWQCB 2019).

3.7.2.2 Topography

The Project corridor is located in the Coast Ranges Geomorphic Province, a series of mountain ranges and valleys that trend northwest subparallel to the San Andreas Fault (CGS 2002). The coastline of this province is uplifted, terraced, and wave-cut. Multiple stream channels, or 'gullies,' descend from the ridgeline of Ben Lomond Mountain in a southwesterly direction. These stream channels carry sediment to the ocean as they have done for millennia. A series of marine terraces have formed as a result of wave action and lithification of marine sediments. Due to their nature and location, these terraces experience both sheet flow associated with their generally flat profile and concentrated flow due to the presence of stream channels, or gullies. The terraces slope gently towards the ocean and consequently runoff that occurs as sheet flow outside of a defined stream channel generally flows seaward.

Multiple steam channels pass below the Project corridor in tunnel-like culverts that were drilled through the Santa Cruz Mudstone. Consequently, all of the major stream channels that cross below the Project corridor now pass unimpeded through culverts that discharge to the Pacific Ocean. These major culverts are located substantially below the Project corridor ground surface. Refer to Figure 3.7-1 for photographs of a typical oceandischarging culvert.

3.7.2.3 Surface Water

Streams and Drainage Patterns

According to the National Hydrography Dataset (NHD), three unnamed streams and six named streams cross the Project corridor (NHD 2017), shown in Figure 3.7-2a and Figure 3.7-2b. The six named streams that flow beneath the Project corridor include the following, listed from south to north: Baldwin Creek, Majors Creek, Laguna Creek, Yellow Bank Creek, Liddell Creek, and San Vicente Creek. In addition, Wilder Creek flows beneath a trail connection to Wilder Ranch near the southern terminus of the Project corridor; however, trail improvements at this location would be limited to striping on an existing road or signage.

The three unnamed streams that cross the Project corridor are located in the southern portion of the corridor. Two unnamed streams (one of which is known locally as Lombardi Creek) cross southeast of Baldwin Creek and one unnamed stream crosses between Baldwin Creek and Majors Creek.

Runoff that does not collect in a defined stream channel flows either as sheet flow across the marine terraces towards the Pacific Ocean or infiltrates into soil that overlies the Santa Cruz Mudstone. The infiltrated stormwater subsequently evaporates, is taken up by vegetation, or is transported as subsurface flow towards the ocean

Surface Water Quality

The Davenport HSA is largely undeveloped with the exception of the unincorporated community of Davenport in the northwestern corner of the watershed, and scattered rural residential development along the rail corridor and in the foothills to the east. Agricultural operations occupy the southern coastal portion of the watershed.

The City of Santa Cruz is located approximately 1.0 mile southeast of the southern terminus of the Project corridor, and Davenport is situated adjacent to the Project corridor's northern terminus, with development on the inland side of Highway 1. Stormwater runoff from urban and agricultural lands can be a source of water quality pollutants, including sediment, heavy metals, bacteria, pesticides, insecticides, and fertilizers (CCRWQCB 2019). Existing impairments to water quality in and adjacent to the Project corridor and efforts to improve water quality and prevent further degradation are discussed below.

The Basin Plan defines beneficial uses of several streams and estuaries in or adjacent to the Project corridor. The beneficial uses for those waterbodies are listed below in **Table 3.7-1**. Based on the established beneficial uses listed below, the CCRWQCB established water quality standards as well as the level of treatment necessary to maintain the standards and ensure the continuance of the beneficial uses.

The Basin Plan also defines beneficial uses for coastal waters in the region. The stretch of coastal waters within the Project corridor is recognized as providing the beneficial uses of Water Contact Recreation, Non-Contact Water Recreation, Industrial Service Supply, Navigation, Marine Habitat, Shellfish Harvesting, Commercial and Sport Fishing, and Wildlife Habitat.

The CCRWQCB assessed surface waters in the region for potential pollutants or other adverse effects that may impair one or more of the beneficial uses described above and found that San Vicente Creek and the coastal waters adjacent to the Project corridor are currently impaired and are not achieving the water quality standards established in the Basin Plan. Both San Vicente Creek and the coastal waters adjacent to the Project corridor are listed on the 2012 303(d) list of impaired waterbodies (SWRCB 2018). San Vicente Creek is listed as impaired by sedimentation/siltation. A discharge limit for non-point sources, known as a Total Daily Maximum Load (TMDL), is required but has not yet been completed. The coastal waters of the Pacific Ocean adjacent to the Project corridor are listed as impaired by Dieldrin, an organochloride insecticide used widely from the 1950s to the early 1970s but that has since been banned in the United States. A TMDL is required to address this impairment but has not yet been completed.

3.7.1 Environmental Consequences

3.7.1.1 No Action Alternative

Under the No Action Alternative, there would be no ground disturbance, no new structures, and no new impervious surfaces. Thus, there would not be an associated potential increase of pollutant discharges to Waters of the State or alterations to drainage patterns in the rail corridor through the introduction of new impervious surfaces. Therefore, the impact to hydrology and water quality would be less than significant.

3.7.1.1 Proposed Project Alternative

Pollution Discharge

Construction

Construction of the Proposed Project would include excavation of materials, clearing and grubbing, grading, placement of crushed aggregate base and paved surface, revegetation, installation of signs, and installation of a safety fence. The Proposed Project would entail cut and fill operations or use of retaining walls to widen the bench in some locations. Construction of the Proposed Project would disturb approximately 39.1 acres.

At the eroding bluff near Davenport, options are being considered to support the trail: creating a slope using wire mesh baskets, constructing a retaining wall, installing a soil-nail wall, or re-establishing the portion of the bluff that has eroded through the use of fill. In all three options, coastal armoring would need to be established at the base of the slope. This armoring and the slope stabilization would minimize or eliminate further erosion.

In general, stormwater would flow on the surface from the new paved trail to the adjacent pervious (unpaved) areas. To improve drainage along the proposed trail, culverts would be installed and/or replaced at approximately 46 locations along or beneath the existing railroad bench or at adjacent parking lots.

Construction of the Proposed Project could result in soil erosion due to earth-moving activities such as excavation, grading, soil compaction and moving, soil stockpiling, slope modification, and culvert installation. Although the Proposed Project corridor is generally flat, runoff during a large storm event can occur as sheet flow across the Project alignment. This runoff has the potential to result in erosion, resulting in off-site sediment transport via stormwater. The types of pollutants contained in runoff from construction sites along the Proposed Project corridor may include sediments and contaminants such as oils and fuels from construction equipment. Additionally, existing pollutants that may be present in the Proposed Project corridor, such as nutrients, pesticides, herbicides, trace metals, and hydrocarbons, can attach to sediment and be transported downstream through erosion to nearby drainages or into the Pacific Ocean, contributing to degradation of water quality.

.

Figure 3.7-1 Typical Ocean-Discharging Culvert beneath the Project Corridor



Bonny Doon Beach, culvert opening at the base of the cliff in left hand portion of photograph



Source: Rincon Consultants field visit, December 8, 2017

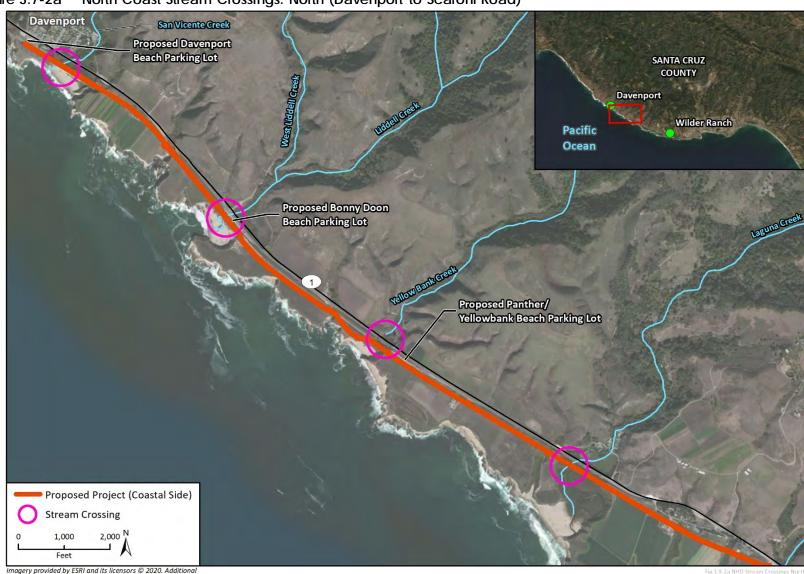


Figure 3.7-2a North Coast Stream Crossings: North (Davenport to Scaroni Road)

data provided by National Hydrography Dataset, 2017.

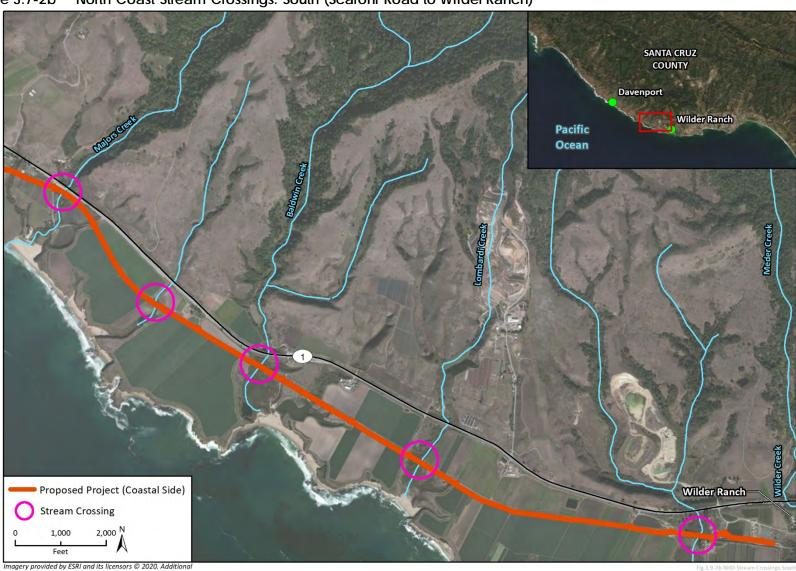


Figure 3.7-2b North Coast Stream Crossings: South (Scaroni Road to Wilder Ranch)

data provided by National Hydrography Dataset, 2017.

Construction of the Proposed Project could also potentially result in the accidental release of hazardous materials such as diesel fuel, gasoline, lubricant oils, and other fluids required for the operation of construction vehicles or equipment. These accidentally released or leaked hazardous materials could indirectly impact water quality through runoff during a subsequent storm event.

Prior to construction, a 401 Water Quality Certification and a NPDES permit would be obtained. As part of the NPDES permit, a SWPPP would be developed, which would reduce potential water quality impacts during construction. This construction-phase impact of the Proposed Project would be **less than significant with mitigation**.

Operation

Once constructed, the Proposed Project would result in a net increase of impervious surfaces from the new paved trail, and paving at the Davenport Beach and Panther/Yellowbank Beach parking lots. Asphalt pavement for the Proposed Project would cover approximately 11.4 acres. The increase in impervious surface could affect water quality within the study area by increasing the velocity and amount of stormwater runoff into the adjacent study area watershed.

Operation of the Proposed Project could potentially result in the addition of contaminants into the stormwater runoff entering the local stormwater drainage system. If stormwater controls are not designed or maintained properly, runoff from the Proposed Project corridor (especially runoff from the newly paved parking lots) could contain contaminants such as oil, grease, and metals that could enter nearby drainages and ultimately degrade surface water and groundwater quality. Compliance with the NPDES-required SWPPP would reduce the risk of water degradation on- and off-site from soil erosion and other pollutants related to Proposed Project operation.

The current plans for the Proposed Project describe several stormwater quality management measures, such as new or replaced culverts along the Project corridor and bioswales at the Panther/Yellowbank Beach parking lot. At this time, these stormwater quality management measures are not designed to a level where potential impacts can be assessed in detail. A Stormwater Control Plan would be developed that describes stormwater quality management measures at an engineering-level of detail to treat runoff from the Project site. This more detailed assessment would demonstrate, prior to the commencement of construction activities, that the proposed stormwater control measures would be properly maintained to meet applicable NPDES requirements. With implementation of the required mitigation and compliance with the NPDES-required SWPPP, this impact would be **less** than significant with mitigation.

Table 3.7-1 Beneficial Uses of Waterbodies in the Project Corridor

	Waterbody Name						
Beneficial Uses	Baldwin Creek	Baldwin Creek Estuary	Majors Creek	Laguna Creek	Laguna Creek Estuary	Liddell Creek	San Vicente Creek
Municipal and Domestic Supply	Х		Х	Х		Х	Х
Agri cultural Supply	Х		Х	Х		Х	Х
Industrial Process Supply							Х
Industrial Service Supply			Х	Х			Х
Groundwater Recharge	Х		Х	Х	Х	Х	Х
Water Contact Recreation	Х	Х	Х	Х	Х	Х	Х
Non-Contact Water Recreation	Х	Х	Х	Х	Х	Х	Х
Wildlife Habitat	Х	Х	Х	Х	Х	Х	Х
Cold Fresh Water Habitat	X	Х	Х	Х	Х	Х	Х
Warm Fresh Water Habitat		Х					
Migration of Aquatic Organisms	Х	Х	Х	Х	Х	Х	Х
Spawning, Reproduction, and/or Early Development	Х	Х	Х	Х	Х	Х	Х
Preservation of Biological Habitats of Special Significance	Х	Х					
Rare, Threatened, or Endangered Species	Х	Х	Х	Х	Х	Х	Х
Estuarine Habitat		Х	Х		Х	Х	Х
Fresh Water Replenishment	Х		Х	Х		Х	Х
Commercial and Sport Fishing	Х	Х	Х	Х	Х	Х	Х
Shellfish Harvesting		Х			Х		
Source: CCRWQCB 2019							

3.7.2 Avoidance, Minimization, and/or Mitigation Measures

The following measures would be implemented to reduce impacts on water quality. The full description of the *Proposed Project* avoidance, minimization, and/or mitigation measures is provided in Table 3.13-1.

Mitigation Measure HWQ-1(a): Prepare Accidental Spill Control Plan and Conduct Environmental Training prior to Construction

Mitigation Measure HWQ-1(b): Maintain Vehicles and Equipment During Construction

Mitigation Measure HWQ-1(c): Conduct Design-level Drainage Analysis Prior to Construction, and Implement Identified Measures to Minimize Runoff During Construction

Mitigation Measure HWQ-1(d): Prepare Stormwater Control Plan prior to Construction and Implement Identified Stormwater Control Measures

3.8 Paleontological Resources

Paleontological resources represent the earth's history revealed through the rocks, and are typically encountered as fossils. If a project would result in the alteration or destruction of any of these resources, impacts to paleontological resources may result.

3.8.1 Regulatory Setting

3.8.1.1 Federal

Paleontology is a natural science focused on the study of ancient animal and plant life as it is preserved in the geologic record as fossils. A number of federal statutes specifically address paleontological resources, their treatment, and funding for mitigation as a part of federally authorized projects. Therefore, the following federal and state laws will apply to this project.

16 United States Code (USC) 431-433 (the "Antiquities Act") prohibits appropriating, excavating, injuring, or destroying any object of antiquity situated on federal land without the permission of the Secretary of the Department of Government having jurisdiction over the land. Fossils are considered "objects of antiquity" by the Bureau of Land Management, the National Park Service, the Forest Service, and other federal agencies.

16 United States Code (USC) 470aaa (the Paleontological Resources Preservation Act) prohibits the excavation, removal, or damage of any paleontological resources located on federal land under the jurisdiction of the Secretaries of the Interior or Agriculture without first obtaining an appropriate permit. The statute establishes criminal and civil penalties for fossil theft and vandalism on federal lands.

- 23 United States Code (USC) 1.9(a) requires that the use of federal-aid funds must be in conformity with federal and state law.
- 23 United States Code (USC) 305 authorizes the appropriation and use of federal highway funds for paleontological salvage as necessary by the highway department of any state, in compliance with 16 USC 431-433 above and state law.

3.8.2 Affected Environment

3.8.2.1 Geological Setting

The Project corridor is situated along the coast adjacent to the Santa Cruz Mountains within the Coast Ranges geomorphic province of California (California Geological Survey [CGS] 2002). The Coast Ranges are characterized by numerous north-south-trending peaks and valleys that range in elevation from approximately 500 feet above mean sea level (amsl) to 8,098 feet amsl at the highest summit, which is Mount Linn in Tehama County.

Geologic Units

As shown in Figure 3.8-1a and Figure 3.8-1b, the Project corridor includes four geologic units mapped at the surface by Brabb (1997): the late Miocene Santa Cruz Mudstone (Tsc), Pleistocene marine terrace deposits (Qcl), and Holocene basin (Qb) and alluvial deposits (Qal).

The Santa Cruz Mudstone has yielded pollen, foraminifera, and mollusks from Santa Cruz County as well as several rare vertebrate localities, which produced fossil specimens of fish scales and a sea cow rib (Clark 1981).

Pleistocene marine terrace deposits have a record of vertebrate fossil preservation in coastal California and have produced scientifically significant specimens from multiple localities. In southern and central coastal California, Pleistocene marine terrace deposits have yielded vertebrate fossil specimens of camel, horse, ground sloth, whale, dolphin, shark, and fish (Jefferson et al. 1992; Woodring et al. 1946). In Santa Cruz County, Pleistocene alluvial deposits of similar lithology to the Pleistocene terrace deposits in the Project area have preserved invertebrate, plant, and microfossil specimens from multiple localities (Clark 1981; Weber and Allwardt 2001).

Quaternary alluvial and basin deposits (Qal, Qb) of Holocene age are intermittently exposed along drainages between terrace platforms in the Project corridor. No previously recorded fossils have been documented from within Quaternary alluvial and basin deposits near the alignment. Holocene-age alluvial deposits, particularly those younger than 5,000 years old, are generally too young to contain fossilized material, but they may overlie sensitive older deposits (i.e., the Santa Cruz Mudstone and Pleistocene marine terrace deposits) at an unknown depth.

The late Miocene Santa Cruz Mudstone, Pleistocene marine terrace deposits, and Quaternary alluvial and basin deposits are obscured at ground surface by up to approximately three feet of soil development (NRCS 2018). In addition, the soil and uppermost sediments have been disturbed previously during to past agricultural and railroad uses.

Locality Record Search Results

A search of the paleontological locality records at the Natural History Museum of Los Angeles County (LACM) resulted in no previously recorded fossil localities in the Project corridor or vicinity.

A supplemental review was conducted of the museum records maintained in the University of California Museum of Paleontology (UCMP) online collections database, and there is no

record of vertebrate fossil localities in the immediate vicinity of the Project corridor (UCMP 2018). The closest vertebrate locality on record, which produced a tooth of the deep-water shark, *Hexanchus*, is from the Santa Cruz Mudstone in Santa Cruz County. The UCMP lists a total of 692 paleontological localities from Santa Cruz County, including 71 that have produced vertebrate fossils. None of the 71 vertebrate localities occur in Pleistocene sediments.

3.8.1 **Environmental Consequences**

3.8.1.1 No Action Alternative

The No Action Alternative would not involve subsurface disturbance in previously undisturbed areas; therefore, this alternative has no potential to disturb scientifically important paleontological resources.

3.8.1.2 **Proposed Project Alternative**

Based on the record searches and literature review, the paleontological sensitivity of the geologic units underlying the Project area was determined in accordance with criteria set forth by the Society of Vertebrate Paleontology (2010). The Santa Cruz Mudstone and marine terrace deposits have a high paleontological sensitivity because these units have proven to yield significant vertebrate fossils in Santa Cruz County and elsewhere along the coast of California and they have the potential to yield significant resources in the Project area (Clark 1981; Jefferson et al. 1992; McLeod 2018; Woodring et al. 1946). Along the Proposed Project alignment there is approximately 16.4 acres of area considered to have high paleontological sensitivity.

The Holocene alluvial and basin deposits mapped in the Project area are determined to have a low paleontological resource potential at shallow to moderate depth because they are likely too young to contain fossilized material. There is approximately 1.8 acres of area along the Proposed Project alignment considered to have low paleontological sensitivity.

Excavation during Proposed Project construction would typically be limited to a depth of two feet, primarily in areas that have been previously disturbed for either rail line construction or by agricultural activities. However, in some areas, excavation between 10 feet and 48 feet deep would be required (refer to Table 2-2 in Section 2.1.2, Action Alternative (Proposed Project)).

Excavation and grading at depths of 10 to 48 feet could reach previously undisturbed strata with a high paleontological sensitivity (e.g., late Miocene Santa Cruz Mudstone and Pleistocene marine terrace deposits). Such disturbance may result in the destruction, damage, or loss of scientifically important paleontological resources and associated stratigraphic and paleontological data.

Impacts from the Proposed Project on paleontological resources would be less than **significant with mitigation**. Implementation of mitigation measures, described below, would reduce potential impacts to paleontological resources through monitoring during construction and ensuring the recovery, identification, and curation of previously unrecovered fossils.

3.8.1 Avoidance, Minimization, and/or Mitigation Measures

The following measures will be implemented to reduce the potential for paleontological impacts. The full description of the *Proposed Project* avoidance, minimization, and/or mitigation measures is provided in Table 3.13-1.

Mitigation Measure CR-3: Conduct Paleontological Monitoring During Construction

3.9 Recreation

This section evaluates the potential environmental effects associated with implementation of the Proposed Project to public parks, recreation, and open space recreational resources in and near the Project area.

3.9.1 Regulatory Setting

3.9.1.1 Federal

National Marine Sanctuaries Act

The National Oceanic and Atmospheric Administration, within the U.S. Department of Commerce, provides authority for the National Marine Sanctuaries Act, originally enacted as Title III of the Marine Protection, Research and Sanctuaries Act of 1972. This act authorizes the Secretary of Commerce to designate and protect areas of the marine environment with special significance due to their conservation, recreational, ecological, historical, scientific, cultural, archeological, educational, or aesthetic qualities as national marine sanctuaries. National marine sanctuaries consist of designated marine waters and submerged lands and can extend up to the mean high-water line.

The National Marine Sanctuary System includes 13 sanctuaries, including the Monterey Bay National Marine Sanctuary that extends from San Francisco to Cambria, including the area of the Pacific Ocean located west of the Project corridor.

Coast Dairies Long-Term Resource Protection and Access Plan

The Coast Dairies Long-Term Resource Protection and Access Plan (The Trust for Public Land 2001) is an existing condition report for the property that includes both the Coast Dairies property within Wilder Ranch State Park, and what is now the Cotoni-Coast Dairies National Monument. These areas are located north of the Wilder Ranch farm area, and span both the coastal and inland sides of Highway 1. The purpose of the plan is to provide direction and guidance on how to best manage natural and physical resources, visitor use, development, and use of lands and facilities, while protecting natural resources throughout the property. This plan will be the basis for future environmental analyses as further plans for the properties are implemented. The Coast Dairies Plan will be used as a template against which future project implementation plans are reviewed to determine whether such projects will protect and enhance the values of the property.

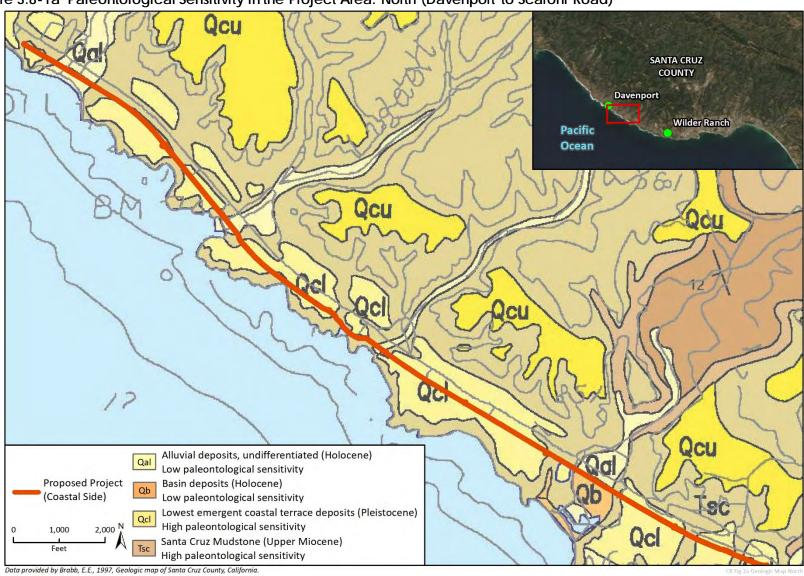


Figure 3.8-1a Paleontological Sensitivity in the Project Area: North (Davenport to Scaroni Road)

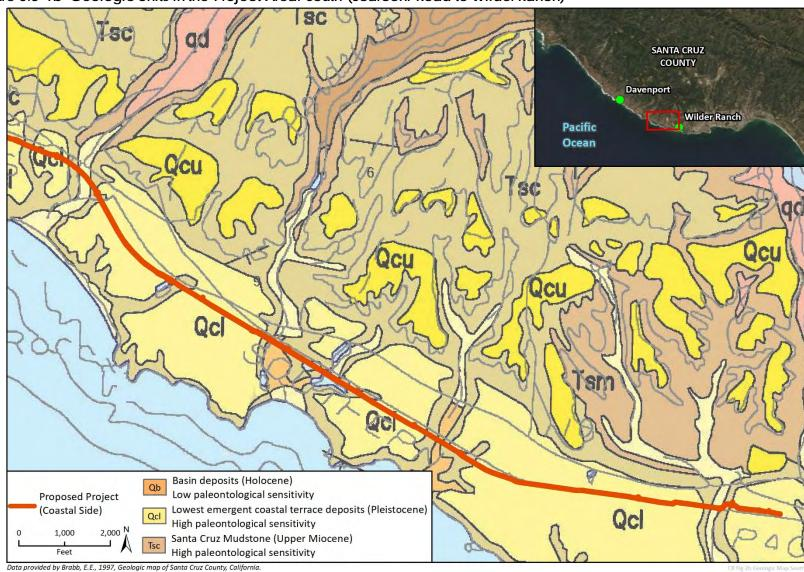


Figure 3.8-1b Geologic Units in the Project Area: South (Scarconi Road to Wilder Ranch)

3.9.1.2 State

Wilder Ranch State Park General Plan

The Wilder Ranch State Park General Plan (California State Parks Department [State Parks] 1980) recognizes the potential of Wilder Ranch State Park, at the southern terminus of the Project, to help meet California's recreation demands. The plan establishes goals to provide recreational opportunities for day and overnight use, protect cultural and natural resources, and provide educational elements throughout the park for both cultural and natural resources. It also identifies areas to remove exotic plants and rehabilitate natural areas that have been degraded through past land uses. While preserving and enhancing natural resources, the plan also acknowledges the historical use of the site for agricultural purposes and plans for the retention of agricultural crop production in the park through management of lease holds to farmers. The plan establishes recreational provisions that include walking, hiking, mountain biking, and equestrian use interspersed with educational opportunities.

3.9.2 Monterey Bay Sanctuary Scenic Trail Network Final Master Plan

As described in the MBSST Network Master Plan and EIR (RTC 2014), the Master Plan was developed by the RTC to establish the alignment and design standards for a continuous transportation and recreational trail system along the Santa Cruz Branch Rail Line through Santa Cruz County (RTC 2014). This trail would connect to the Monterey Bay Coastal Recreational Trail that serves parts of Monterey County, eventually meeting at the Pajaro River, which divides the two counties. At full buildout, the trails would serve most of Santa Cruz and Monterey counties, providing a continuous recreational trail along the entire Monterey Bay coastline. The Project comprises Segment 5 of the MBSST. Relevant goals, objectives, and policies in the MBSST Network Master Plan include the provision of a trail that extends along the Santa Cruz Branch Line throughout the county that would separate pedestrian and bicycle traffic from roadways and vehicle traffic. The trail system would use existing recreational trails to the fullest extent possible, and would provide scenic views of the Monterey Bay National Marine Sanctuary while minimizing impacts of the trail on environmental resources. The MBSST Network is also part of the California Coastal Trail through Santa Cruz County.

3.9.3 Affected Environment

3.9.3.1 Recreation

The Project corridor extends through open space and agricultural land with trails to the coastal bluffs and beaches.

There are two formal trails, designated in a management plan for recreational purposes, adjacent to the Project corridor. These include the California Coastal Trail and the Wilder Ranch State Park Trail. The Coast Dairies State Park Path is also proposed for development by State Parks to be located between Panther Beach and Laguna Creek Beach. These trails have multiple access points along the Project alignment. These trails are located adjacent to agricultural lands and along the coastal bluffs, local beaches, and the coastline. Access to the trails and beaches from Highway 1 or Wilder Ranch occurs by formal and informal crossings of the rail line.

The Project corridor is located in an agricultural setting, where the majority of the lands are used for crop production. The remainder of the corridor extends through open space and

coastal bluffs. There are a number of local beaches that are widely used for recreation along the coastal side of the Project alignment, including: Davenport Beach located at the north end of the Project corridor; Bonny Doon Beach located 1.0 mile south of Davenport; Panther/Yellowbank Beach located 2.0 miles south of Davenport; and a number of smaller beaches including Laguna Creek, Four Mile, Shark Fin Cove, and Scott Creek beaches. Much of this land is in State Park property, as described below.

3.9.3.2 Federally Protected Resources

There are three federally protected resources located along the Project corridor, including the Monterey Bay National Marine Sanctuary, and the California Coastal National Monument that includes the Cotoni-Coast Dairies lands inland, and the shoreline that extends adjacent to the length of the Project alignment. The entire California shoreline is protected through this national monument.

The Monterey Bay National Marine Sanctuary was designated on September 18, 1992, by the National Oceanic and Atmospheric Administration under the authority of the National Marine Sanctuaries Act. The Sanctuary stretches from Marin on the north to Cambria on the south along 276 miles of the coast, extending an average distance of 30 miles from the shore. The Sanctuary supports sandy beaches, rocky shores, kelp beds and marine habitats for an extensive variety of marine wildlife and vegetation. The Sanctuary was established with the purpose of protecting marine natural resources, research and education, and public use, including commercial fishing and recreational activities. The Sanctuary may be accessed from beaches along the Project corridor.

The California Coastal National Monuments were created to protect islands, rocks, pinnacles, and exposed reefs that had not been appropriated or reserved in other ways, and include over 20,000 named and unnamed places off the coast within 12 nautical miles. The California Coastal National Monuments include Cotoni-Coast Dairies property, and the coastline and open waters, both located along the Project alignment as shown in Figure 3.9-1a.

The Cotoni-Coast Dairies National Monument is managed by the United Stated Bureau of Land Management (BLM) and was added to the California Coastal National Monuments program in 2017. It is located on the inland side of Highway 1, across from the Coast Dairies property within Wilder Ranch State Park. The 5,800-acre preserve includes coastal prairies, redwood forests, riparian canyons, and grazing lands. These lands are not currently open to the public, but the BLM is in the process of developing an access plan for this area (Blom 2017). Currently, studies are being undertaken to evaluate the resources in the preserve. These studies will be used to determine compatible land uses throughout the preserve that will protect sensitive natural resources, while providing access and educational opportunities to the public, as feasible.

The California Coastal National Monument, established in 2000, also includes unique coastal habitat for marine-dependent wildlife and vegetation on more than 20,000 rocks, islands, exposed reefs and pinnacles along the entirety of the California coastline. This area is also managed by the BLM. This area includes the coastline adjacent to the Project alignment and extending approximately 12 nautical miles seaward, ending along the continental shelf. The area provides extensive opportunities for nature viewing throughout the coasts of California, as well as providing wildlife and oceanic habitats to support natural resources.

3.9.3.3 State Parks

There is one state park located along the Project corridor, Wilder Ranch State Park, (**Figure 3.9-1b**), which includes the Coast Dairies property.

Wilder Ranch State Park is located at the southern terminus of the Project corridor. The 7,000-acre park extends from the crest of Ben Lomond Mountain to the seashore, and provides opportunities for hiking, mountain biking, and horseback riding. The park also includes coastal bluff trails, croplands, historic structures, and farm animals. Public events are hosted there throughout the year, detailing historic land uses in the park and throughout the greater Santa Cruz region. The Proposed Project's southern terminus is at the Wilder Ranch farmstead.

The Coast Dairies property is located west of Highway 1 on lands managed by the California State Parks Department within Wilder Ranch State Park (Figure 3.9-1a). The property includes most of the Project corridor, spanning from Wilder Ranch on the south to just north of Davenport. The property includes a system of unimproved coastal bluff trails that connect Davenport, Davenport Cove (Shark Fin Cove), Bonny Doon Beach, Panther/Yellowbank Beach and Laguna Creek Beach. The lands within the Coast Dairies property also include old ranch properties and several additional small informal beaches. Currently, there is no plan in place for these lands; however, they are used extensively for recreational purposes.

The North Coast area includes bicycling routes on both Highway 1 and mountain bike trails through state parks, primarily on the inland side of Highway 1. Highway 1, near the Project corridor, is a popular road route for cyclists. This facility provides a connection between the cities of San Francisco, Half Moon Bay, Santa Cruz, and Monterey, and other popular tourist destinations along the central coast. Bicyclists using this corridor also access the beaches, state parks, and the unincorporated community of Davenport using the existing pathways that connect Highway 1 to the coast.

Wilder Ranch at the southern end of the Project corridor is a major destination for mountain biking in the mountains of Santa Cruz County. From the trails in Wilder Ranch, there are connections that lead to additional mountain bike trails through formal and informal connections through UCSC's upper campus, the City of Santa Cruz Pogonip open space, Henry Cowell State Park, and Big Basin State Park. Additionally, there is a well-used paved bicycle path extending on the coastal side of Highway 1 from Wilder Ranch south to Shaffer Road in Santa Cruz.

3.9.1 Environmental Consequences

3.9.1.1 No Action Alternative

There would be no new recreational use (multi-use trail) along the rail corridor. Recreationists would continue to use the coastal bluff trails and beaches as they currently do. The impact to recreation and visitor experience under the No Action Alternative would be less than significant.

3.9.1.2 Proposed Project Alternative

The Proposed Project would provide a new 7.5 miles multi-purpose trail and increase connectivity and opportunity to use a variety of existing recreational facilities in the North Coast area.

The new multi-use trail would provide an additional recreational amenity in Santa Cruz County that is not currently available in the North Coast area. The new trail would provide an opportunity for the public to walk, run, bicycle, and view nature through open space areas; and would improve access to the coastal bluffs and beaches, California Coastal Trail, and Wilder Ranch State Park, including the Coast Dairies property. During construction, access to portions of the trails and beaches may be temporarily restricted.

Some crossings of the rail line that allow passage from Highway 1 to the beaches and trails may be closed in the future when the rail line becomes active and fencing is erected between the rail and the multi-use trail. Table 2-1 in Section 2.1.2.4 *Rail Crossing*, estimates that four existing formal crossings and six informal crossings of the rail line would be closed. However, as Table 2-1 indicates, the distance from a proposed closed crossing to an open rail crossing to access the trails or beaches ranges between 225 to 1,180 feet. Overall, this would be a minor impact on recreation.

The Proposed Project additionally includes the identification of a Trail Manager and preparation of an Operations and Maintenance (O&M) Plan. The Trail Manager would be responsible for implementing the O&M Plan and maintaining the facilities along the Project corridor. Through ongoing trail maintenance and oversight via the Trail Manager, physical deterioration of the proposed trail and associated amenities, some of which would be utilized by existing recreators in the North Coast area, would not be substantial.

Although the Proposed Project trail would increase accessibility to and use of state parks, open space, and beaches along the project alignment, it is expected that the use of these facilities would be passive, and that recreators would not significantly degrade the existing facilities. Furthermore, the Proposed Project would provide a new recreational opportunity along the North Coast, with additional amenities and trail supervision that would enhance the accessibility of recreational areas throughout this area.

This impact of the Proposed Project would be positive in providing additional recreational facilities to the region. It would therefore be considered beneficial and less than significant. No mitigation is required.

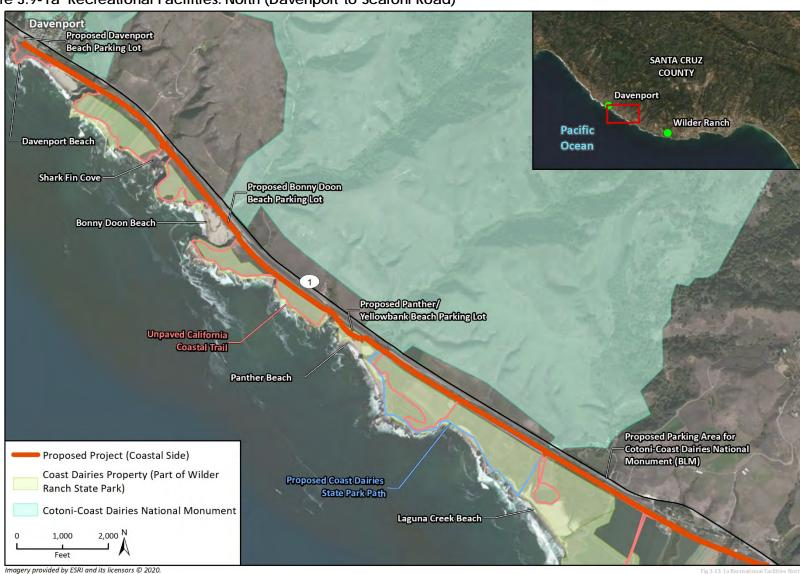


Figure 3.9-1a Recreational Facilities: North (Davenport to Scaroni Road)

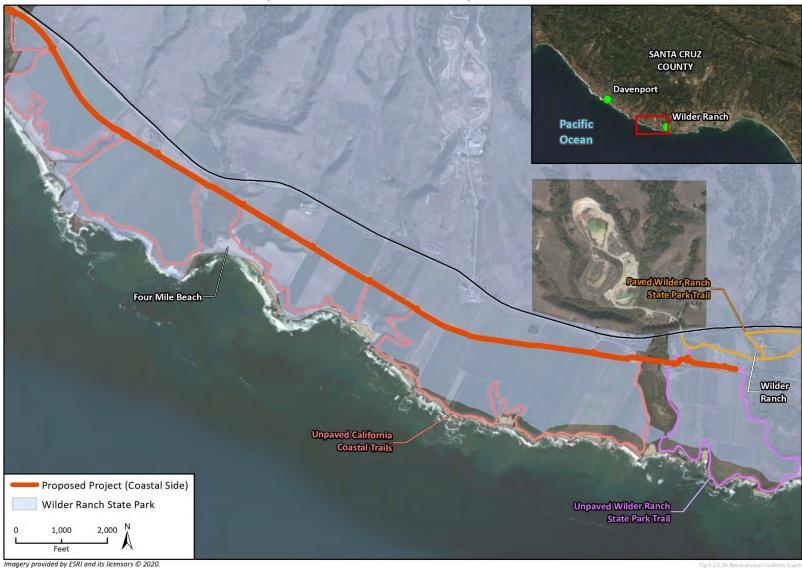


Figure 3.9-1b Recreational Facilities: South (Scaroni Road to Wilder Ranch)

135

3.10 Transportation/Circulation

This section describes the potential impacts to transportation and traffic on and around the Project corridor that might be expected from implementation of the No Action and the Proposed Project. The existing setting and impact analysis is based on the Transportation Impact Analysis prepared by Kimley-Horn for the NCRT EIR (RTC 2019, Appendix K).

3.10.1 Regulatory Setting

3.10.1.1 State

California Department of Transportation

The California Department of Transportation (Caltrans) is responsible for the operation and maintenance of the state highway system in California. The applicable standards for Highway 1 near the Project corridor are Level of Service (LOS) D or worse under existing conditions and LOS E for cumulative conditions. LOS is a performance measure, commonly used by public agencies, based on a scale of A to F with A being the best (free-flow traffic) and F being the worse (stop-and-go congestion).

3.10.2 Affected Environment

3.10.2.1 Road Network

Highway 1 parallels the 7.5-mile trail corridor and provides vehicular access from San Francisco to the north and Santa Cruz to the south. This highway generally has two lanes between Wilder Ranch State Park and Davenport, although limited sections have three and four lanes. The speed limit in this area is 45 miles per hour (mph) at Davenport Beach and 55 mph at Bonny Doon Beach and Panther/Yellowbank Beach. Several parking locations line this segment of Highway 1 and provide access to existing coastal pedestrian trails. Bonny Doon Road intersects with Highway 1 at Bonny Doon Beach, providing vehicular access from the unincorporated community of Bonny Doon to the northeast. Several local roads also intersect Highway 1 along the Project corridor, including: Marine View Avenue, Ocean Street, Center Street, Davenport Avenue, and Old Coast Road in Davenport; Bonny Doon Road; Laguna Road; Coast Road (near Coast Dairies); Back Ranch Road; Scaroni Road; Dimeo Lane; and Coast Road (near Wilder Ranch). Laguna Road, Coast Road (both locations), and Scaroni Road are all loop roads that intersect with Highway 1 in two locations.

3.10.2.2 Traffic Conditions

Most vehicle traffic on this portion of Highway 1 occurs on weekends. As part of the environmental compliance process for the project, volume counts on Highway 1 were conducted during a mid-day peak period (11 a.m. to 2 p.m.) on Saturday, October 18, 2017. This weekend did not represent a peak weekend, but a typical Saturday during the year. Traffic counts were conducted where Highway 1 intersects with the Davenport Lot North, Bonny Doon Beach, and Panther/Yellowbank Beach parking lots. Figure 3.10-1 shows counts of existing vehicular turning movements at these locations.

In addition to estimated peak existing demand, Google Earth satellite imagery was used to count parked vehicles on a busy, sunny day during the peak summer season (Friday, September 1, 2017, Labor Day weekend).

3.10.2.3 Parking Conditions

The Transportation Impact Analysis identified 11 parking locations scattered adjacent to Highway 1 parallel to the Project corridor. People primarily access these parking locations to visit the beaches and inland recreation areas. Parking demand is highest on warm sunny days during the summer and over warm holiday weekends. At these times, the parking locations reach capacity and visitors use the gravel shoulders along Highway 1 for informal and overflow parking. Parking is permitted along Highway 1 in most sections of the corridor from 6 a.m. to 10 p.m. "No Parking" zones have been established along sections, indicated by the red dashed lines in Figure 3.10-2.

Of the 11 parking locations identified, the Proposed Project includes improvements at the following three parking lots on the coastal side of Highway 1:

- The Davenport Lot North is unpaved and accommodates approximately 54 parked vehicles. This lot also provides parking for people going to the restaurants and stores in Davenport, on the inland side of Highway 1, as well as for tourists accessing bluff top trails and beaches in the vicinity.⁴
- The Panther/Yellowbank Beach Lot is unpaved and accommodates approximately 160 parked vehicles.
- The Bonny Doon Beach Lot is paved and includes 55 parking spaces.

Currently, there are no signals at these parking areas; however, there are left turn pockets at the Davenport Lot North and Bonny Doon Beach Lots. No left turn pockets are provided at the Panther/Yellowbank Beach lot. The driveways to these parking lots currently function like side street stop-controlled intersections.

Table 3.10-1 compares field counts of average and peak hourly parking demand, which apply to the busiest daytime hours between mid-morning and mid-afternoon.

The peak-day counts taken on September 1, 2017 are roughly representative of parking capacity in the studied parking locations (Vo 2018).

As shown in Table 3.10-1, during an average hour on a peak day, 54 cars were parked in Davenport Lot North, 55 cars in the Bonny Doon Beach Lot, and 160 cars in the Panther/Yellowbank Beach Lot. Additionally, 362 cars were parked in other formal lots along the corridor, while 42 cars were parked elsewhere along Highway 1 (i.e., on the highway shoulder). Altogether 673 vehicles were parked along Highway 1 from Davenport to Wilder Ranch on this peak day.

South accommodate approximately 56 parked vehicles, for a total of 110 parked vehicles combined.

-

⁴ The Dav enport Lot, located at the north end of the trail alignment, on the coastal side of the Highway 1/Ocean Street intersection in Dav enport, is split into two sections for the purpose of this analysis – Dav enport Lot North and Dav enport Lot South. As described in Section 2.1.2, Action Alternative (Proposed Project), the northern portion of the lot (Dav enport Lot North) is publicly-owned, and the southern portion of the lot (Dav enport Lot South) is privately-owned. As stated here, Davenport Lot North accommodates approximately 54 parked vehicles; Davenport Lot

3.10.2.1 Pedestrian and Bicyclist Circulation

Pedestrian activity along the Project corridor occurs at parking locations next to Highway 1 and existing pedestrian trails leading to the coastline. At the Davenport Beach lot (including Davenport Lot North and Davenport Lot South), pedestrians also cross Highway 1 to gain access to the restaurants and shopping in Davenport. On its northern and southern approaches into Davenport, Highway 1 has pedestrian warning signs and flashing beacons.

Railroad crossings leading to the coastline are shown in Figure 2-8 and Table 2-1 in Section 2.1.2, *Action Alternative (Proposed Project)*. There are 25 existing crossings over the rail line between Davenport and Wilder Ranch State Park.

Bicycle activity along the Project corridor occurs primarily along Highway 1. Although Highway 1 lacks striped bicycle lanes, bicyclists currently use the paved and striped shoulder. The shoulder width varies from approximately 1.0 foot to 11 feet. South of the Project corridor, Wilder Ranch has a separated bike path adjacent to Highway 1 on the coastal side of the highway that connects to Santa Cruz. No bicycle racks are currently provided at any of the parking lot locations along Highway 1.

3.10.2.1 Rail Operations

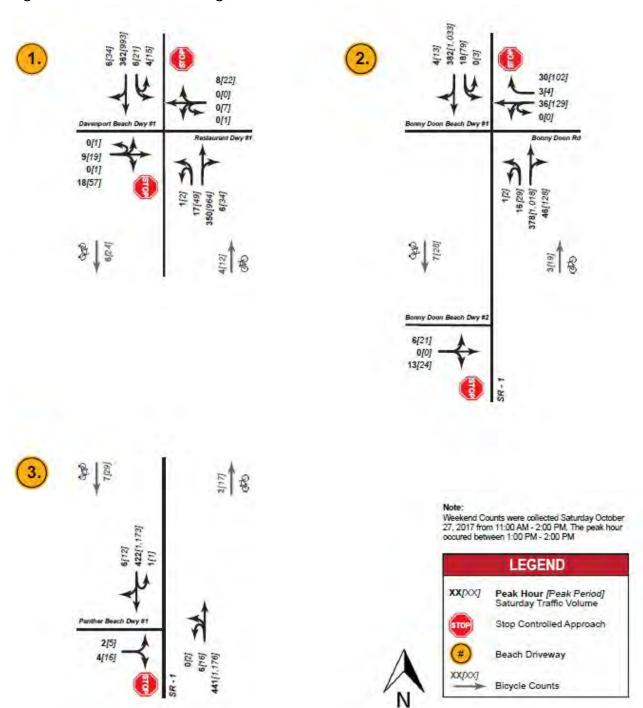
The 7.5-mile-long Project corridor extends along the RTC-owned Santa Cruz Branch Rail Line corridor. Currently, no regular freight or passenger services occur along the rail line in the Project vicinity. In June 2018, the RTC entered into an agreement with a rail operator to provide rail operations on the Santa Cruz Branch Rail Line and to serve as the common carrier on this line as designated by the Surface Transportation Board (STB).

3.10.2.1 Traffic Safety

Existing traffic safety hazards occur where pedestrians cross Highway 1 to and from parking areas. Near the Davenport Lot North, potentially unsafe crossings were observed during the October 28, 2017 parking survey, where pedestrians would start to cross the road to access retail shops and restaurants and oncoming cars were forced to stop. Pedestrians were also observed crossing from the inland side of Highway 1 at Bonny Doon Road to access the beach. Highway 1 lacks signage warning motorists of pedestrian crossings with the exception of the pedestrian crossing warning sign in Davenport.

Two collisions resulting in pedestrian injuries occurred between 2013 and 2017 on the segment of Highway 1 parallel to the Project corridor, based on data from the Statewide Integrated Traffic Record System (SWITRS). The proximity of bicyclists riding on the shoulder of Highway 1 to motorists traveling at highway speeds also poses a traffic safety hazard. Between 2013 and 2017, the SWITRS database reports one fatal accident and seven severe injuries from collisions between bicyclists and motorists on the segment of Highway 1 parallel to the Project corridor. However, no collisions involving pedestrians or bicyclists were reported within 500 feet of the Davenport Lot North, Bonny Doon Beach Lot, or Panther/Yellowbank Beach Lot during these years.

Figure 3.10-1 Weekend Turning Movement Volumes



Source: Kimley-Hom 2018; refer to Appendix K

Davenport Coast Dairies (BLM) Boony Doon o Frambini Fruit Stand Laguna Creel Beach Wilder Ranch Red, White, Blue Beach State Park **LEGEND** # Parking Locations # Highway 1 Parking Segments Bus Stops Public Beaches - - - Project Corridor --- No Parking Any Time Locations Beach Parking Restriction: No Parking from 10 PM to 6AM Wilder Beach

Figure 3.10-2 Parking and No Parking Locations

Source: Kimley Horn, 2018

Table 3.10-1 Existing Peak & Average Hourly Parking Demand near the Project Corridor

	Counts of Parked Cars			
Location ^a	September 1, 2017 (Peak Day)	October 28, 2017 (Average Day)		
1. Cement Plant Lot	33	4		
2a. Davenport Lot North (unpaved)	54	23		
2b. Davenport Lot South (unpaved)	56	25		
3. Shark Fin Cove Beach (unpaved)	66	13		
4. Bonny Doon Beach paved	55	20		
5. Bonny Doon Beach at Bonny Doon Road (unpaved)	11	0		
6. Panther/Yellowbank Beach north (unpaved)	48	4		
7. Panther/Yellowbank Beach south (unpaved)	160	1		
8. Laguna Beach (unpaved)	46	4		
9. Four Mile Beach (unpaved)	54	1		
10. Wilder Ranch State Park (paved)	32	n/a		
11. Wilder Ranch State Park unpaved	16	39		
12. Other parking lots along Highway 1 and shoulder parking	42	4		
Total Parking Demand	673	138		

^a The location number refers to the project locations numbered in **Figure 3.10-2** The three parking lots to be improved as part of the Project are shown in **bold**. Source: Kimley-Hom 2018; refer to NCRT EIR (RTC 2019), Appendix K

3.10.3 Environmental Consequences

3.10.3.1 No Action Alternative

Under the No Project scenario, there would be no new trail or parking lot improvements that would generate new vehicle trips, and thus no increased demand for parking, associated traffic delays, or design hazards at parking lot entrances or where the trail crosses roadways and results in potential conflicts between vehicles and trail users. However, there also would be no improvements at the at the Highway 1 crossing to and from the Davenport Beach parking lot, and thus this pedestrian crossing would be less safe under the No Project Alternative than under the Proposed Project. Because this does not create a substantial impact compared to existing conditions, the impact to transportation/circulation would be less than significant.

3.10.3.2 Proposed Project Alternative

Traffic Level of Service

The Proposed Project would serve as a new recreational resource that attracts additional visitors to the coastal area of Santa Cruz, and would generate new vehicle trips on Highway 1 as trail users drive to and from parking lots adjacent to the highway. Based on data provided in the NCRT EIR, it is estimated that the Proposed Project would add 300 daily vehicle trips and 150 peak-hour trips on peak weekend days during the summer. These new trips would increase existing traffic delay at the intersections of Highway 1 with driveway entrances to the Davenport Lot North, Bonny Doon Beach Lot, and Panther/Yellowbank Beach parking Lot. Table 3.10-2 compares existing traffic delay at these intersections with modeled after implementation of the Project.

Table 3.10-2: Existing and Existing + Project Intersection Level of Service during Weekend Peak Hours in Summer Months

		Movement	Existing Conditions		Existing Conditions + Project	
Intersection	Controla		Delay (sec/vehʰ)	LOS	Delay (sec/veh)	LOS
Highway 1/	TWSC	Overall	0.6	А	0.6	А
Davenport Lot North Drive way		Worst Approach	13.1	B (EB)	13.6	B (EB)
Highway 1/	TWSC	Overall	1.4	А	1.5	А
Bonny Doon Beach North Drive way		Worst Approach	16.1	C (WB)	17	C (WB)
Highway 1/	TWSC	Overall	0.3	А	0.3	А
Bonny Doon Beach South Driveway		Worst Approach	13.3	B (EB)	13.4	B (EB)
Highway 1/	TWSC	Overall	0.1	Α	0.1	А
Panther/Yellowbank Beach Driveway		Worst Approach	13.4	B (EB)	13	B (EB)

¹ TWSC = two-way stop-controlled intersection

Source: Kimley-Hom 2018; Refer to NCRT EIR Appendix K

As shown in Table 3.10-2, the worst approach to an intersection affected by the Proposed Project, at Highway 1 and the northern entrance to the Bonny Doon Beach parking lot, would have LOS C conditions under the existing scenario and with Proposed Project-generated traffic. This level of traffic delay would not exceed the applicable Caltrans threshold of LOS D or worse under existing conditions. This impact of the Proposed Project would be **less than significant**. No mitigation is required.

Traffic Safety

The Proposed Project could affect traffic safety at roadway crossings, parking lots, and farm vehicle crossings. These potential design hazards and incompatible uses are discussed below.

 $^{^{2}}$ sec/veh = seconds of delay per vehicle

EB = east bound, WB = west bound

Pedestrian Crossings

In Davenport, the Proposed Project would introduce design features to reduce existing traffic hazards for pedestrians crossing Highway 1. The improvements, to be determined in coordination with Caltrans, may include increased signage, striping, and lighting upgrades such as a High Intensity Activated Crosswalk (HAWK) beacon or similar. Better signage, striping, and/or lighting would provide a clearer warning to motorists of crossing pedestrians at the Highway 1/Ocean Street intersection, reducing traffic hazards between motorists and pedestrians in this part of Davenport.

Outside of Davenport, new trail users traveling by motor vehicle could increase the number of people parking on the shoulder of Highway 1 during peak days. However, sufficient parking space is available on the coastal side of Highway 1 to accommodate additional parking demand by trail users (see Figure 3.10-2). Because of the abundance of parking capacity on the coastal side of Highway 1, it is expected that few trail users would park on the inland shoulder of Highway 1 creating unsafe conditions. The Proposed Project would not result in a substantial increase in unsafe pedestrian crossings by people parking on the shoulder of Highway 1.

At the south end of the trail alignment, the proposed trail connection to Wilder Ranch would extend alongside and on existing paths between the rail corridor and Coast Road, and then continue along the coastal side of Coast Road. There would be no design hazards associated with the trail connection to Wilder Ranch.

The Proposed Project would cross two segments of Scaroni Road, a narrow one-lane road that loops south of Highway 1 to provide access to agricultural properties. In this location, bicycles and pedestrians would cross the roadway in the same location that currently exists, without the benefit of a path separated from automobiles. This crossing may lead to conflicts between user groups, which could be a hazardous condition. Design features to minimize user conflicts would apply to the Proposed Project, including:

- Use clear signage or pavement markings to define etiquette and yielding protocol
- Set multi-use mode priority and communicate at access points
- Enforce rules using volunteer trail patrols and a uniformed presence especially when a trail is new, to establish precedent and expectations.

Despite these design features, trail crossings at public roadways could result in conflicts between vehicles and trail users. Placement of stop or yield signs on the trail is not currently proposed. Measuring approximately 15 feet, the crossings would be relatively short and there is a low volume of traffic on Scaroni Road. Nevertheless, without adequate sight distance, conflicts at the Scaroni Road crossings may represent a hazardous condition.

Parking Lots

The Proposed Project would alter the configuration of Davenport Lot North and Panther/Yellowbank Beach Lot along Highway 1. An assessment of sight distance was performed to determine if existing sight distance is adequate for vehicles approaching driveways to these parking lots on Highway 1 and for vehicles exiting the driveways. The NCRT EIR (RTC 2019) analysis (Section 3.14.4) indicated that the available stopping sight distance at each parking lot exceeds 610 feet, which is longer than the required distances. In addition, the NCRT EIR (RTC 2019) analysis demonstrated that the available corner sight

NORTH COAST RAIL TRAIL PROJECT 143

distance at each parking lot exceeds 610 feet, which is longer than the required distances. Because motor vehicles approaching and exiting driveways in the Proposed Project improved parking lots would have adequate stopping and corner sight distances, it would be safe for drivers to merge into flowing traffic on Highway 1.

Farm Vehicle Crossings

Approximately 3.4 miles of the Proposed Project alignment follow existing farm roads, representing 47 percent of the Proposed Project alignment. In addition, numerous farm roads in the North Coast area cross the existing rail line, shown in Figure 2-6 and listed in Table 2-1 in Section 2.1.2, *Action Alternative (Proposed Project)*. Of the 25 crossings, 16 are permitted CPUC formal paved or unpaved roads used by farm vehicles, seven are informal trails used for pedestrian/bicycle access to the beaches or coastal bluffs, two are informal crossings used by farm vehicles.

Existing agricultural roads in the Proposed Project vicinity are used by large farm equipment (ring rollers, land planes, plows, tractors, and pesticide trailers), farm trucks, and personal vehicles. According to the North Coast Farmers, farm vehicle trips at some existing rail crossings can exceed 300 trips per day (North Coast Farmers 2017). At each of these crossings, the potential exists for conflicts between trail users and farm vehicle and equipment.

Under the Proposed Project, improvements at trail crossings with public and private roads would include grading, installation of pavement and concrete crossing panels, and signage. As currently proposed, the trail itself would not include signage warning trail users of agricultural vehicles or other vehicles, and signage on roadways crossing the trail would include signs warning that "no motor vehicles" are allowed and signs indicating the presence of a multi-use trail at crossings with public roadways. Mitigation Measure T-3(b) includes a requirement that additional signs be installed on the trail warning about the presence of farm vehicles.

In summary, the Proposed Project could result in conflicts between vehicles and/or farm equipment and trail users, at roadway crossings. With mitigation, this impact of the Proposed Project would be **less than significant**.

Demand for Parking

As discussed above under Traffic Level of Service, trail users would generate an estimated 300 daily vehicle trips and 150 peak-hour trips on peak weekend days during the summer. Trail users arriving by motor vehicle would likely use the 11 parking locations along Highway 1, as listed in Table 3.10-1, or the shoulder of the highway. Under the Proposed Project the number of parking stalls at Davenport and Panther/Yellowbank parking lots has been maximized to the greatest extent possible given the topographic and right-of-way constraints. As described under Section 3.10.2, *Parking Conditions*, the Davenport Lot North, Bonny Doon Beach Lot, and Panther/Yellowbank Beach Lot are currently and would continue to be fully occupied during peak weekend times; the other parking locations along Highway 1 are currently and would continue under the Proposed Project to be fully occupied during peak summer days, with parking demand spilling over onto the shoulder of Highway 1. The trail would be readily accessible on foot from these parking areas, which would spread out parking demand across the Project corridor.

Although new trail users arriving by vehicles would increase the demand for parking in these areas, under the Proposed Project, sufficient overflow parking space would remain in informal

parking lots on the shoulder of Highway 1 to accommodate the additional demand. As shown in Figure 3.10-2, several miles of Highway 1 parallel to the Proposed Project corridor are not subject to no-parking restrictions, thus allowing daytime parking on the shoulder.

This impact of the Proposed Project would be less than significant because it would not result in inadequate parking supply. No mitigation is required.

3.10.4 Avoidance, Minimization, and/or Mitigation Measures

The following measures will be implemented to reduce potential impacts to transportation and circulation. The full description of the *Proposed Project* avoidance, minimization, and/or mitigation measures is provided in Table 3.13-1.

Mitigation Measure T-1: Public Outreach for Bicycling and Walking

Mitigation Measure T-3(a): Design Roadway Crossings to Minimize Safety Hazards

Mitigation Measure T-3(b): Install Agricultural Vehicle and Trail Warning Signs

Mitigation measure T-3(c): Install Pedestrian Signage at Davenport Lot South

3.11 Wetlands and Other Waters of the U.S.

This section discusses the numerous wetlands, creeks, drainages, and other waterbodies identified in the Project area and the jurisdiction of these resources. The information provided in this section is summarized from the Wetland, Other Waters of the U.S. and Riparian Area Delineation Report prepared for this project and information contained in the NCRT EIR (RTC 2019).

3.11.1 Regulatory Setting

3.11.1.1 Federal

Under Section 404 of the Clean Water Act, the U.S. Army Corps of Engineers (USACE) regulates the discharge of dredged and fill materials into waters of the U.S. As defined in 33 CFR 328.3, these waters generally include wetlands and other waters, such as intrastate lakes, rivers, streams, mudflats, and tributaries to those waters. The EPA shares responsibility over waters of the U.S., with the USACE overseeing the Section 404 permit program. In addition, Executive Order 11990 directs federal agencies to observe a "no net loss" of wetlands in order to "minimize the destruction, loss, or degradation of wetlands, and to preserve and enhance the natural and beneficial values of wetlands."

3.11.1.2 State

In California, the Regional Water Quality Control Boards historically claimed jurisdiction over the same features as the USACE. Based on recent case law, each board's authority may extend to isolated wetlands and waters no longer regulated by the USACE. Santa Cruz County is within the Central Coast Regional Water Quality Control Board (CCRWQCB) jurisdiction. Section 401 of the Clean Water Act and the Porter-Cologne Act provide the Regional Water Quality Control Boards' regulatory authority, which is further discussed in the Water Quality section. In addition, California State Water Resources Control Board Resolution No. 2008-0026

sets forth a policy of protecting both wetlands and riparian areas for the purpose of maintaining water quality.

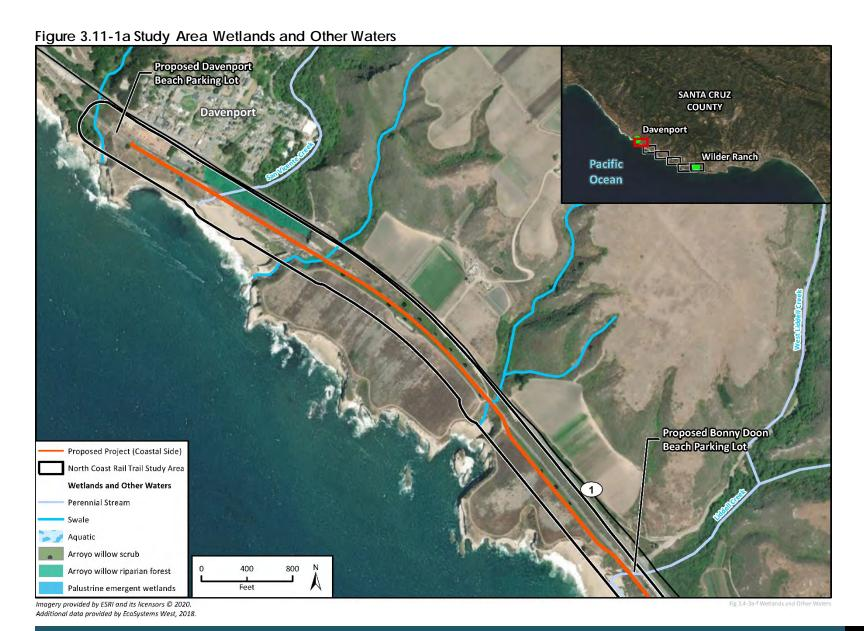
3.11.2 Affected Environment

Aquatic resources in the Project area include a variety of freshwater, estuarine, open water, and drainage ditch complexes. These resources have been categorized as palustrine emergent wetlands, aquatic/riverine features, and arroyo willow riparian. Figures 3.11-1a to 3.11-1f provides a depiction of the wetlands and other waters within the Project area.

3.11.2.1 Palustrine Emergent Wetland

There is approximately 5.15 acres of palustrine emergent wetland in the study. The majority of emergent wetland features within the study area are palustrine features including all nontidal wetlands dominated by trees, shrubs, persistent emergents, emergent mosses or lichens, and all such wetlands that occur in tidal areas where salinity due to ocean-derived salts is below 0.5 ppt. Palustrine emergent wetland habitat is considered an ESHA. These wetlands occur predominantly within the rail corridor. These areas are subject to federal jurisdiction under the Clean Water Act and state regulation under the authority of the Porter Cologne Water Quality Act and California Coastal Act. In the coastal zone, only one positive wetland indicator (hydrology, hydric soils, hydrophytic plants) are required to identify wetlands. As a result, many of the wetland ditches along the rail corridor lacking evidence of hydric soils are identified as wetlands for purposes of analysis in this document.

Emergent wetlands support a unique array of specially adapted native and non-native hydrophytic grasses and forbs, providing habitat for a variety of common and special-status animals. These are described in the habitat characterization section above and include CRLF, and numerous avian species.



SANTA CRUZ COUNTY Davenport Pacific Ocean Proposed Panther/ Yellowbank Beach Parking Lot Proposed Project (Coastal Side) North Coast Rail Trail Study Area Wetlands and Other Waters Intermittent Stream Perennial Stream Aquatic Arroyo willow scrub Arroyo willow riparian forest Palustrine emergent wetlands Imagery provided by ESRI and its licensors © 2020. Additional data provided by EcoSystems West, 2018.

Figure 3.11-1b Study Area Wetlands and Other Waters



Figure 3.11-1c Study Area Wetlands and Other Waters

SANTA CRUZ COUNTY Davenport Pacific Ocean Proposed Project (Coastal Side) North Coast Rail Trail Study Area **Wetlands and Other Waters** Perennial Stream Aquatic Arroyo willow riparian forest Palustrine emergent wetlands Imagery provided by ESRI and its licensors © 2020. Additional data provided by EcoSystems West, 2018.

Figure 3.11-1d Study Area Wetlands and Other Waters



Figure 3.11-1e Study Area Wetlands and Other Waters

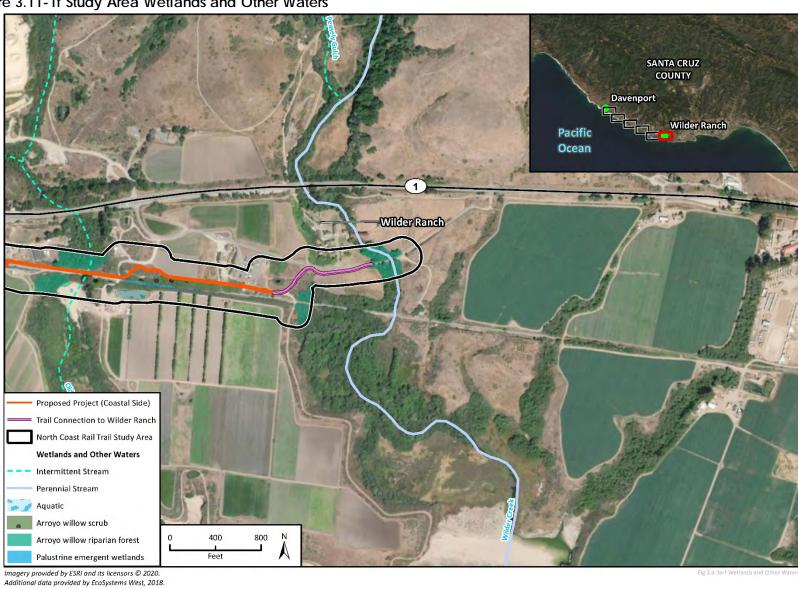


Figure 3.11-1f Study Area Wetlands and Other Waters

3.11.2.1 Other Waters of the U.S.

The other waters found within the study area include aquatic features not classified as wetland. Riverine habitat within the Project area are included in this category. These habitats are considered ESHA and are also subject to federal jurisdiction under the Clean Water Act and state regulation under the authority of the Porter Cologne Water Quality Act, California Coastal Act, and Sections 1600-1616 of the CFGC [CFGC Code § 1600-1616 (CDFW 2017).

Within the study area there is approximately 0.069 acres of other waters of the U.S. that includes riverine habitat. Riverine features include a series of named and unnamed creeks crossing the study area. Named streams crossing the trail alignments from north to south include San Vicente Creek, Liddell Creek, Laguna Creek, Majors Creek, Baldwin Creek, Lombardi Gulch, and Old Dairy Gulch. Wilder Creek is located in the study area at the southern terminus of the Trail Connection to Wilder Ranch. Many of these stream courses have been manipulated, and flow is conveyed beneath the roadways and the rail corridor via tunnels and culverts. The tunneled streams were excluded from analysis because of their distance from the Project area and will not be discussed further. There are approximately 14 other channels that are categorized as riverine that have cobble and gravel unconsolidated bottoms. Approximately 0.008 acres of riverine habitat may be impacted by the Project. The majority of these channels are ephemeral and two are man-made irrigation ditches.

The study area also includes a portion of a large, semi-natural lagoon immediately southeast of Four Mile Beach and numerous agricultural irrigation reservoirs. The majority of these reservoirs are filled year-round, but several are allowed to dry periodically or, in areas where agricultural operations have ceased, have been removed from active use and only fill temporarily from seasonal precipitation.

3.11.2.2 Arroyo Willow Scrub

This category of habitat is regulated under the Coastal Act as a coastal wetland because it contains hydrophytic vegetation and/or wetland hydrology. Arroyo willow (*Salix lasiolepis*) scrub consists of areas dominated almost entirely by dense thickets of arroyo willow, with a relatively undeveloped understory of herbs and sub-shrubs. These areas likely developed under historically wet hydrologic conditions, most likely due to persistent runoff from adjacent agricultural irrigation. However, in many areas contemporary hydrology is lacking as the majority of adjacent coastal bluffs and terraces, particularly in the northern reach of the study area, are no longer used for agriculture.

In the study area, arroyo willow scrub is located primarily along the steep embankments on either side of rail corridor, extending north from Scaroni Road to Davenport Beach. Arroyo willow is typically a small- to medium-sized tree or shrub with multiple trunks from the base. Areas supporting this habitat type range from dense, monospecific stands to mixed assemblages of arroyo willow, poison oak, pacific blackberry, stinging nettle, and California bee plant.

3.11.2.3 Arroyo Willow Riparian

This category of habitat is regulated under the Coastal Act as a coastal wetland because it contains hydrophytic vegetation and/or wetland hydrology. Tree-sized arroyo willow dominates this riparian forest habitat type. Shining willow (*Salix lucida* ssp. *lasiandra*), alder (*Alnus* sp.), and American dogwood (*Cornus sericea* ssp. *sericea*) are commonly associated

riparian trees. This vegetation type is typically dense and often impenetrable. The native woody vine Pacific blackberry is abundant and often very dense in the understory. The invasive, nonnative vine cape-ivy (*Delairea odorata*) is also prevalent. Few other understory species occur except in relatively open areas. Dense thickets of poison oak (*Toxicodendron diversilobum*) are localized in openings.

Along the streams that intersect the alignment, the riparian vegetation is ecologically rich and supports a suite of wildlife species, including insects, amphibians, birds and mammals. Sierran treefrog (*Pseudacris sierra*) and California red-legged frog (*Rana draytonii*) are known to occur in these habitats, as well as other amphibian species such as salamanders and newts. Riparian habitats provide a dense multi-tiered canopy with diverse foraging, roosting, sheltering, and/or nesting habitat for birds and are important stopover sites for migratory bird species. The riparian vegetation also buffers adjacent aquatic habitats contributing shade, food, and sources of nutrients to the gulches, creeks, and lagoon and aquatic wildlife species.

3.11.3 Environmental Consequences

3.11.3.1 No Action Alternative

Under the No Project scenario, the trail would not be constructed in or adjacent to palustrine emergent wetlands or aquatic/riverine habitats. However, there would be continued use of the parking areas and existing trails located near and extending through the Project corridor to access the coastal bluffs and beaches. This continued use could result in minor adverse effects to wetlands and waters the U.S., which would be substantially similar to existing conditions. Thus, the impact to wetlands and waters of the U.S. from implementation of the No Action Alternative would be less than significant.

3.11.3.2 Proposed Project Alternative

Construction

As shown in Table 3.11-1, the Proposed Project trail construction would result in permanent loss of approximately 0.33 acres of palustrine emergent wetlands with additional temporary wetland impacts of up to 0.19 acres. This level of impact is based on preliminary design and represents a worst-case scenario. As design progresses, the level of impact is expected to decrease.

Trail and parking area construction and slope stabilization activities would also result in permanent loss of approximately 2.85 acres of arroyo willow scrub and 0.62 acres of arroyo willow riparian forest. Temporary construction impacts of up to 0.58 acres of arroyo willow scrub and 0.30 acres of arroyo willow riparian forest are expected to occur.

The majority of palustrine emergent wetland features are situated in drainage ditches immediately adjacent to the existing rail bed. At most locations, these areas are lined with non-native fill (base rock) and do not support hydric soils. However, these one or two parameter wetlands (hydrophytic vegetation and/or wetland hydrology) are regulated by the California Coastal Commission. The hydrology in ditch wetlands ranges from ephemeral to semi-permanent depending on the depth, substrate, aspect, and drainage patterns.

Construction near palustrine emergent wetland features may directly displace existing ditch wetlands and indirectly disrupt ecological functions and values in remaining wetlands by

degrading water quality and vegetation through introduction of sediments and pollutants resulting from Proposed Project activities.

Impacts to arroyo willow scrub and riparian forest habitats would result in the removal or partial loss of mature willows and other associated vegetation.

Table 3.11-1: Aquatic and Riverine Habitats

Type ¹	Acres within Study Area	Permanent Impacts (acres)	Temporary Impacts (acres)
	Wetlands		
Arroyo willow scrub	15.54	2.85	0.58
Arroyo willow riparian	23.84	0.62	0.30
Palustrine Emergent	5.15	0.33	0.19
	Other Waters of the U.S	S.	
Ephemeral	0.058	0.0037	0.004
Intermittent	0.002	0	0.0003
Perennial	0.009	0	0
Total	0.069	0.0037	0.0043

¹Wetland types are based on the Cowardin Classification system (Cowardin et al. 1979) and hydrogeomorphic classifications (Brinson et al. 1993).

The replacement or improvement of existing culverts and slope stabilization activities would result in negligible impacts to other waters of the U.S. as shown in Table 3.11-1. Impacts may include erosion and sedimentation. Culvert replacement would require clearing of vegetation in the localized area, excavation to remove failed culverts and excess sediment, and backfilling. Temporarily impacted areas would be restored shortly after construction and would be monitored to attain success criteria, which would be outlined in a mitigation and monitoring plan. Permanently impacted wetlands and waters of the U.S and State shall be mitigated through compensatory means, such as restoration or creation of habitat, in consultations with the Army Corps of Engineers (USACE) and the California Regional Water Quality Control Board. Prior to construction, in compliance with the Clean Water Act, a Nationwide 404 Permit and a 401 Water Quality Certification shall be obtained. All conditions of the permit will be adhered to during construction.

Operation

Wetlands and riverine habitats may be directly and indirectly affected by trail usage. Many remaining wetlands are situated in close proximity to the proposed trail alignment and may be subject to trampling from unpermitted off-trail encroachment, litter, and alterations to surface and subsurface hydrology and water quality due to increased impervious surfaces (refer to Section 3.7, *Hydrology and Water Quality*). Moreover, wetlands immediately adjacent to active trail corridors are often susceptible to introduction of invasive weeds which may displace existing native vegetation and degrade wildlife habitat.

In summary, construction and operation would result in adverse effects to palustrine emergent wetlands and aquatic/riverine habitats. The project would comply with all federal and state permit conditions as described above. Mitigation measures would be implemented to protect water quality during construction and to minimize construction-related impacts to wetlands, aquatic and riverine features to the extent feasible and compensate for permanent losses. Therefore, the construction and operation impacts of the Proposed Project would be **less than significant with mitigation**.

3.11.4 Avoidance, Minimization, and/or Mitigation Measures

The following measures will be implemented to reduce potential impacts to wetlands and waters of the U.S. The full description of the *Proposed Project* avoidance, minimization, and/or mitigation measures is provided in Table 3.13-1.

Mitigation Measure BIO-8(a): Minimize Construction in Sensitive Habitat Areas

Mitigation Measure BIO-8(c): Develop Project-specific Biological Resources Mitigation and Management Plan for Impacts to Biological Resources Resulting from Trail Construction and Operation

Mitigation Measure BIO-8(d): Implement Best Management Practices during Construction

Mitigation Measure BIO-9(a): Minimize Construction-related Activities in Palustrine Emergent Wetlands and Aquatic/Riverine Habitats

Mitigation Measure BIO-9(b): Develop and Implement Wetland Mitigation and Monitoring Plan

3.12 Cumulative Impacts

Cumulative impacts are impacts that result from the incremental effect of a proposed action when added to other past, present, and reasonably foreseeable future actions. Cumulative impacts can result from individually minor but collectively significant actions taking place over a period of time (40 CFR § 1508.7). The purpose of a cumulative effects analysis is to ensure that federal agencies consider the full range of the consequences of their actions when making decisions in order to move towards sustainable development (CEQ 1997).

FHWA guidance states that the degree to which cumulative impacts need to be addressed in an EA depends on the potential for the impacts to be significant, and will vary by resource, project type, geographic location, and other factors.

The NCRT EIR (RTC 2019) performed a detailed cumulative analysis for the Project and serves as the supporting documentation for this section. Table 3.12-1 presents the list of cumulative projects that are considered in the discussions below for each resource. No additional projects have been identified that may contribute to cumulative impacts on resources within the Project corridor since the NCRT EIR was certified in April 2019.

In addition to the list of cumulative projects, the analysis considers buildout of the Santa Cruz County General Plan and Local Coastal Program (LCP) and the City of Santa Cruz General Plan.

The Santa Cruz County General Plan and LCP Land Use Plan provides a framework for development and growth in the county (Santa Cruz County 1994). The policies determine where growth should be focused in the county, and that public services grow with the population. Growth is also balanced with the protection of natural resources. The General Plan and LCP contain policies that address the existing and future land uses in unincorporated Santa Cruz County. The General Plan and LCP were adopted by the County Board of Supervisors on May 24, 1994, and were certified by the California Coastal Commission on December 15, 1994.

The City of Santa Cruz General Plan was adopted in 2012 and is a comprehensive, integrated, and internally consistent statement of Santa Cruz's development policies for the city. Although

the Project corridor is located outside of the city boundary, planned growth in the City would be expected to incrementally augment the Project user populations. Therefore, planned city growth could contribute to cumulative impacts. Accordingly, buildout under the City of Santa Cruz General Plan is considered in this cumulative analysis.

Table 3.12-1 List of Cumulative Projects

Project Name	Location	Description
Davenport Cement Plant Coastal Restoration and Reuse Plan	Davenport	Plan to redevelop 103-acre site with visitor center/museum, trails, camping and/or cabins, agriculture, and open space uses ^a
Davenport Recycled Water Project	Davenport	Improvements to the storage of treated water at the wastewater treatment plant to ensure no potential discharge or runoff from the spray field during the wet season ^b
Cotoni-Coast Dairies National Monument Management Plan	Inland side of Highway 1, from Laguna Creek to Swanton Road	Management plan for public access and resource protection in 5,800-acre area
San Vicente Redwoods Preserve	Inland side of Highway 1, north of Davenport	Public access and forest restoration in 8,500-acre open space area
Rail Service	Santa Cruz Branch Rail Line	Although the exact extent of freight and/or passenger rail service is unknown at this time, for the purpose of analysis it is assumed herein that the rail operator may operate freight and/or passenger rail service along the North Coast, as described in Section 2.5, Project Operation and Maintenance/Rail Operation and Maintenance.
Unified Corridor Investment Study	Santa Cruz County	Study of transportation improvements to Highway 1, Soquel Avenue/Soquel Drive/Freedom Boulevard, and Santa Cruz Branch Rail Line ^c
Monterey Bay Sanctuary Scenic Trail Network (MBSST) Master Plan	Santa Cruz County	Master Plan to establish a continuous alignment and a set of design standards for a multi-use trail along the Coastal Rail Trail spine (RTC-owned rail corridor) and associated spur trails, for the length of Santa Cruz County

^a Santa Cruz County 2017a, 2017b.

3.12.1 Regulatory Setting

The Council on Environmental Quality (CEQ) developed *Considering Cumulative Effects Under the National Environmental Policy Act*, which recommends identifying those resources that could experience cumulative impacts, and then determining the separate effects of past actions, present actions, the proposed action, and other future actions (CEQ 1997). CEQ notes that, "most often, the historical context surrounding the resource is critical to developing baselines" and supporting decision-making (CEQ 1997). This historical context is presented in the Affected Environment section, below.

Under Section 15355 of the CEQA guidelines, the term "cumulative impacts" refers to two or more individual effects that, when considered together, are considerable, or compound or increase other environmental impacts, as follows:

^b DCSD 2015.

^c The Unified Corridor Investment Study (UCIS) identifies a 16-20 feet wide trail for the "Trail alongside Rail" scenario in the rural area north of Wilder Ranch (RTC 2018).

- The individual effects may be changes resulting from a single project or a number of separate projects.
- The cumulative impact from several projects is the change in the environment that results from the incremental impact of the project when added to other closely related past, present, and reasonably foreseeable probable future projects. Cumulative impacts can result from individually minor but collectively significant projects taking place over a period of time.
- A cumulative impact consists of an impact that is created as a result of the combination of the project being evaluated together with other projects causing related impacts.
- The discussion of cumulative impacts shall...focus on the cumulative impact to which the identified other projects contribute rather than the attributes of other projects which do not contribute to the cumulative impact.

3.12.2 Environmental Consequences

The environmental consequences of the No Action Alternative and the Action Alternative on individual resources are presented throughout this EA. Included below are the overall cumulative impacts that may be anticipated when the effects of the alternatives are combined with other past, present, and reasonably foreseeable future actions.

The cumulative impact assessment presented in this EA focuses on resources for which the cumulative projects or plans would have measurable impacts on the resource. The contribution of the Project's impacts to cumulative impacts was then assessed.

The NCRT EIR found the following resources would not be significantly impacted by cumulative projects and plans and the Project's contribution would not be cumulatively considerable:

- Aesthetics
- Agriculture
- Paleontological Resources
- Recreation
- Water Quality and Hydrology

Therefore, the cumulative impact assessment focuses on the following resources:

- Biological Resources
- Cultural Resources
- Hazardous Materials
- Wetlands and Other Waters of the U.S.
- Transportation

3.12.2.1 No Action Alternative

Implementation of the No Action Alternative would result in a continuation of current conditions. This alternative would not involve trail construction or parking lot improvements and therefore no cumulative impacts would occur as a result of selecting this alternative.

3.12.2.2 Proposed Project Alternative

Biological Resources

The cumulative setting for biological resources includes proposed developments in the North Coast area of Santa Cruz County from the coastal aspects of the foothills inland of Highway 1 extending to the ocean, and from Lower Swanton Road in the north to just west of the Santa Cruz city limits, at Natural Bridges State Beach. This cumulative extent is appropriate because it encompasses the mosaic of representative habitat types (and associated biological resources) affected by the Proposed Project, including creeks and drainages, natural communities, agriculture, rangeland, and coastal development.

As shown in Table 3.12-1, cumulative projects in the North Coast area, including the Davenport Cement Plan Coastal Restoration and Reuse Plan, the Cotoni-Coast Dairies National Monument Management Plan, the San Vicente Redwoods Preserve, Rail Service, and Monterey Bay Sanctuary Scenic Trail Network (MBSST) Master Plan, consist of public access improvements that introduce a substantial increase of public use to the coastal portion of the North Coast Area. Both construction of the access improvements and the increased public access and use would result in increased:

- Trampling, and degradation of sensitive habitats;
- Disruption of habitat values associated with edge habitat;
- Degradation of wetlands, creeks, drainages, riparian habitat, water quality, associated habitat values and functions, and ecosystems services; including channelization of storm runoff that may increase stream flow, erosion, and sedimentation;
- Disruption of wildlife utilization of biological resources for foraging; hydration; cover, shelter, aestivation/hybernacula; nesting and breeding; movement, dispersal, and migration; including for sensitive fish species, CRLF, sensitive and native nesting birds, and San Francisco dusky-footed woodrat;
- Fragmentation of contiguous natural landscapes, and loss of large hunting territories for higher order predators; and
- Illegal camping, introduction of litter (including human foods), urine and fecal matter, illegal off-leash dogs (causing harassment and mortality of wildlife).

Taken cumulatively, these impacts would result in degradation and fragmentation of the suite of habitat types and associated biological resources that occur within the cumulative setting on the North Coast, and result in overall diminished regional ecological functions and values.

The Project would contribute to these impacts by adding Project-related infrastructure and provisions for on-going maintenance. Conservation of biological resources would be necessary to minimize and mitigate cumulative impacts.

Presumably, permanent losses of sensitive habitats associated with each public access project would be mitigated within each project's planning purview, as with the Proposed Project and therefore would not be considered cumulative impacts.

As discussed in Section 3.4, *Biological Resources*, mitigation identified in this EIR would reduce Project-level impacts. Mitigation Measure BIO-8(c) prescribes the development of a Project-specific Biological Resources Mitigation and Management Plan (MMP), which would mitigate permanent loss of sensitive natural communities, and mitigate impacts to other sensitive

biological resources known to occur within the Project corridor, including wildlife movement habitat. The MMP also requires the inclusion of strategies to protect remaining sensitive habitats along the rail corridor from impacts associated with operation of the trail. Mitigation Measures BIO-C(a) and BIO-C(b) described below specifically target potential cumulative impacts, through the addition of conservation goals and objectives and provision for qualitative performance criteria and adaptive management into both MMPs.

The development of Project-related infrastructure (e.g., garbage collection, restrooms), and provisions for on-going maintenance and conservation of biological resources would further reduce Project-level impacts. Additional measures in the Operations and Maintenance Plan to protect biological resources would further reduce cumulative impacts.

Therefore, with the following additional mitigation measures, the Project's contribution to cumulative biological resources impacts would be not be significant.

Avoidance, Minimization, and/or Mitigation Measures

Mitigation Measure BIO-C(a): Include Cumulative Conservation Goals and Objectives in Project-Specific Biological Resources Mitigation and Management Plan (Mitigation Measure BIO-8c)

To mitigate for cumulative impacts, the Project-Specific Biological Resources Mitigation and Management Plan (MMP) developed shall include specific goals, objectives, and qualitative performance criteria to maintain functional connectivity between habitat patches and open spaces, including the functions and values of the existing linear feature comprised of sensitive habitats and wetlands along the rail bed, for movement, dispersal, migration, and genetic exchange of native plants and animals through the conservation of the following.

- Sensitive habitats and edge habitats.
- Ecosystems services and water quality associated with wetlands, creeks, drainages, riparian habitat.
- Wildlife movement habitat, including resources for foraging; hydration; cover, shelter, aestivation/hybernacula; nesting and breeding; movement, dispersal, migration; with special consideration given to the sensitive and breeding species listed above. Wildlife bypasses shall be considered as a strategy.
- Contiguous natural landscapes and connected hunting territories for higher order predators.

The MMP shall include adaptive management strategies specifically addressing cumulative impacts if performance criteria are not met. The MMP shall also include an evaluation of (and adaptive management as needed for) the effects of illegal camping, litter (including human foods), urine and fecal matter, and illegal off-leash dogs on biological resources.

Mitigation Measure BIO-C(b): Include Maintenance and Conservation of Biological Resources in the Project Operations & Maintenance Plan

To mitigate for cumulative impacts, the Project Operations & Maintenance Plan shall provide for the maintenance and conservation of biological resources along the trail alignment by maintaining fencing and vegetative barriers which protect biological resources, install and maintain additional protective fencing around areas determined biologically sensitive by a qualified biologist, and enforce hours of trail use.

Cultural Resources

The geographic scope for considering cumulative impacts to cultural resources is based on the historic, ethnographic, and prehistoric period use patterns of the Project area and surrounding region. The geographic extent of cumulative impacts for the historic period is the North Coast area of Santa Cruz County. For the ethnographic period, the geographic extent includes the entire traditional Ohlone territory. The geographic context for the prehistoric period includes Santa Cruz County and nearby portions of adjacent counties.

Cumulative development in the North Coast area of Santa Cruz County may result in a significant cumulative impact to historic resources. It is anticipated that the Davenport Cement Plant site, located approximately 0.2 mile northwest of the Project corridor, would be redeveloped into a park with visitor center/museum, trails, camping and/or cabins, agriculture, and open space uses but decision making is still in progress. This cumulative project would involve demolition of some or all existing industrial structures that are visible from the northern portion of the trial corridor near Davenport. The unincorporated community of Davenport and the Davenport Cement Plant are potential historic resources (Leachman and Prybylski 2017), and the Davenport Cement Plant Coastal Restoration and Reuse Plan could result in cumulative impacts to these resources.

As discussed in Section 3.5, *Cultural Resources*, the approximately 7.5-mile segment of the Davenport Branch Line is eligible for federal, state, and local designation as a historic resource. For the Proposed Project, implementation of Mitigation Measure CR-1(a) would require interpretive displays documenting the history of the Davenport Branch Line and surrounding historical resources. By communicating the history of the Project corridor and its contribution to regional history, this mitigation would ensure that historical resource impacts resulting from the Proposed Project would be reduced to a less than significant level. As such, the Proposed Project's contribution to cumulative historic resource impacts would not be significant.

Cumulative development may also impact archaeological resources within Ohlone tribal territory. For example, in order to operate rail service on the rail corridor, the rail operator could engage in ground disturbance to make improvements to the existing railroad tracks. As with historic resources, impacts to archaeological resources are typically site-specific, and would be addressed on a project-by-project basis. Compliance with mitigation measures would ensure that the known archaeological resources within the Project alignment are the subject of data indexing and preserved through capping, and any unknown archaeological resources are protected through monitoring and recovery. Data indexing would preserve important information from the sites for future study, thereby reducing the loss of data in the archaeological region as a whole. Thus, cumulative impacts to archaeological resources would be less than significant, and the Proposed Project's contribution to this cumulative effect would not be significant.

Hazards and Hazardous Materials

Cumulative impacts associated with hazards and hazardous materials are generally site-specific. As such, the geographic scope for considering cumulative impacts to most hazards is the Project corridor and the immediately adjacent areas. For cumulative impacts related to the transport, use, and disposal of hazardous materials, the geographic extent would include the Highway 1 corridor through the North Coast area, as well as the areas immediately adjacent to the rail line, if future freight and/or passenger rail service includes the transport of hazardous materials.

Cumulative buildout of the Santa Cruz County General Plan could expose new residents and structures to hazardous materials impacts in the county, including where development would be located on former agricultural or industrial properties, or within or adjacent to the rail line. However, hazardous materials releases are generally specific to each project and, for purposes of this cumulative analysis, the geographic context focuses on the Project area and immediately adjacent lands. Because of the site-specific nature of potential hazardous materials-related issues, any future development along the corridor would be required to address these issues on a case-by-case basis through project-specific environmental review and adherence to the mitigation measures therein. Therefore, cumulative impacts would not be significant.

As discussed in Section 3.6, Hazards and Hazardous Materials, the Proposed Project could expose construction workers, trail users, and maintenance personnel to agricultural chemicals due to the Project corridor's proximity to existing agricultural properties, as well as exposure to existing soil contaminants released during Project construction. However, implementation of Mitigation Measures described in Section 3.3, Agricultural Resources, and Section 3.6 Hazardous Materials, where applicable, would reduce Project-specific impacts to a less than significant level. With these measures, the Project's contribution to a cumulative impact from exposure to agricultural chemicals or other soil contaminants would not be significant.

Wetlands and Other Waters of the U.S.

The cumulative setting for wetlands and other waters is similar to that for Biological Resources discussed above. It includes proposed developments in the North Coast area of Santa Cruz County from the coastal aspects of the foothills inland of Highway 1 extending to the ocean, and from Lower Swanton Road in the north to just west of the Santa Cruz city limits, at Natural Bridges State Beach.

The plans and projects in the North Coast area identified in Table 3.12-1 consist of public access improvements that introduce a substantial increase of public use to the coastal portion of the North Coast Area. Both construction of the access improvements and the increased public access and use would result in increased potential for adverse impacts to wetlands and other waters. The impacts would include disruption of habitat values, degradation of water quality, and channelization of runoff that may increase sediment and erosion. Taken cumulatively, these impacts would result in degradation and fragmentation of the wetlands and waters of the U.S. in the North Coast region.

Presumably, permanent losses of wetlands and other waters associated with each public access project listed in Table 3.12-1 would be mitigated within each project's planning purview, as with the Proposed Project and therefore would not be considered cumulative impacts.

In addition, on-going farming operations and rail line improvements and future maintenance would impact wetlands and other waters adjacent to farms and the rail line and indirectly to downstream waterbodies. Wetlands and other waters of the U.S. have been adversely impacted primarily by past agricultural practices and past maintenance of the rail line. These ongoing and future practices may contribute moderate releases of sediment into wetlands and waterways adjacent to the trail and rail line. The past detrimental effects on wetlands and other waterbodies, as well as the expected impacts of on-going agricultural operations, would result in continuing adverse impacts.

The Proposed Project would permanently and temporarily impact wetlands and other waters of the U.S., although impacts are anticipated to be less than significant with implementation of compensatory mitigation as discussed in Section 3.11, *Wetlands and Other Waters of the U.S.* Mitigation measures also include the development of a Wetland Mitigation and Management Plan for this project, which would also minimize the Project's contribution to cumulative impacts through long-term monitoring. Mitigation Measures BIO-C(a) and BIO-C(b) described above under the Biological Resources cumulative discussion specifically target potential cumulative impacts, through the addition of conservation goals and objectives and provision for qualitative performance criteria and adaptive management into the Mitigation and Management Plan.

Therefore, the Project's contribution to cumulative impacts to wetlands and other waters would not be significant.

Transportation/Circulation

The cumulative setting for transportation is future traffic conditions on Highway 1 near the Project corridor during the years 2035 and 2040. The analysis of cumulative transportation/circulation impacts is based on the TIA prepared for the Project (Kimley-Horn 2018) and presented in Appendix K of the NCRT EIR (RTC 2019).

Peak-hour cumulative traffic conditions in 2040 were based on Caltrans estimates of future traffic growth to that year on Highway 1. For 2035, peak-hour cumulative traffic conditions were estimated by deriving an annual growth factor based on Caltrans traffic data from 2014 and estimates of 2040 traffic conditions, then using this growth factor to reduce estimated 2040 traffic volumes. ⁵ Cumulative traffic conditions were modeled at the intersections of Highway 1 with the Davenport Beach, Bonny Doon Beach, and Panther/ Yellowbank Beach parking lots (Kimley-Horn 2018).

This analysis assumes a 12 percent increase in the county's population to 2040, based on the 2040 Metropolitan Transportation Plan/Sustainable Communities Strategy prepared by the Association of Monterey Bay Area Governments (AMBAG 2018), that would result in a corresponding increase in estimated vehicle trips associated with the Project. The trail would generate an estimated 150 peak-hour trips in 2040.

Table 3.12-2 compares cumulative traffic delay for the No Action Alternative and the Proposed Project at the intersections of Highway 1 with the Davenport Beach, Bonny Doon Beach, and Panther/Yellowbank Beach for the year 2035.

_

⁵ The traffic model utilized for the analysis projects to 2035; however, Caltrans requested analysis of a 2040 cumulative scenario. Therefore, the cumulative analysis herein considers both 2035 and 2040.

Table 3.12-2 2035 Cumulative Intersection Level of Service during Weekend Peak Hours for the No Action Alternative and Proposed Project

			No Action A	Alternative	Proposed	Project
Intersection Control ^a	Movement	Delay (sec/veh)	LOS	Delay (sec/veh)	LOS	
Highway 1/	TWSC	Overall	1.4	А	2	Α
Davenport Beach Driveway		Worst Approach	>50	F (EB)	>50	F (EB)
Highway 1/	TWSC	Overall	25.1	D	31.7	D
Bonny Doon Beach North Driveway		Worst Approach	>50	F (WB)	>50	F (WB)
Highway 1/	TWSC	Overall	1.3	А	1.6	А
Bonny Doon Beach South Driveway		Worst Approach	>50	F (EB)	>50	F (EB)
Highway 1/	TWSC	Overall	0.2	А	0.2	А
Panther Beach Driveway		Worst Approach	>50	F (EB)	>50	F (EB)

^a TWSC = two-way stop-controlled intersection

Source: Kimley-Hom 2018, Appendix K NCRT EIR (RTC 2019)

As shown in Table 3.12-2, it is estimated that the worst approach to all three parking lots would exceed 50 seconds of delay per vehicle during peak hours under the No Action Alternative scenario for 2035. This level of delay would represent LOS F conditions, which exceed the Caltrans threshold of LOS E for the cumulative scenario. Therefore, without implementation of the Proposed Project, cumulative projects through the year 2035 would have a significant and unavoidable cumulative impact on traffic conditions. This indicates a cumulative condition with or without the Proposed Project. The level of contribution by the Proposed Project to the cumulative effect is therefore not significant. However as discussed in Section 3.10, Transportation/Circulation, the RTC would implement Mitigation Measure T-1 as a condition of project approval to incrementally reduce vehicle trips by promoting walking and bicycling between the city of Santa Cruz and the proposed trail.

Table 3.12-3 compares cumulative traffic delay for the No Action Alternative and the Proposed Project at the intersections of Highway 1 with the Davenport Beach, Bonny Doon Beach, and Panther/Yellow bank Beach parking lots for the year 2040.

Table 3.12-3 2040 Level of Service during Weekend Peak Hours for the No Action Alternative and the Proposed Project

			No Action A	Alternative	Proposed	l Project
Intersection	Controla	Movement	Delay (sec/veh)	LOS	Delay (sec/veh)	LOS
Highway 1/	TWSC	Overall	1.7	А	2.4	Α
Davenport Beach Driveway		Worst Approach	>50	F (EB)	>50	F (EB)
Highway 1/	TWSC	Overall	30	E	38.4	E
Bonny Doon Beach North Driveway		Worst Approach	>50	F (WB)	>50	F (WB)
Highway 1/	TWSC	Overall	1.5	А	2	А
Bonny Doon Beach South Driveway		Worst Approach	>50	F (EB)	>50	F (EB)
Highway 1/	TWSC	Overall	0.3	А	0.2	А
Panther Beach Drive way		Worst Approach	>50	F (EB)	>50	F (EB)

Source: Kimley-Hom 2018, Appendix K NCRT EIR (RTC 2019)

As shown in Table 3.12-3, it is estimated that the most congested approach to all three parking lots would exceed 50 seconds of delay per vehicle during peak hours under the No Action Alternative for 2040. In addition, overall cumulative traffic conditions at the intersection of Highway 1 with the northern driveway to the Bonny Doon Beach parking lot were estimated at LOS E during weekend peak hours. Cumulative delay at the most congested approach to the parking lots and overall delay at the Bonny Doon Beach parking lot would reach or exceed the Caltrans threshold of LOS E. Therefore, cumulative projects through the year 2040 would have a significant and unavoidable cumulative impact on traffic conditions, similar to the year 2035, with or without the Proposed Project. The level of contribution by the Proposed Project to the cumulative effect is therefore not significant. However as discussed in Section 3.10, *Transportation/Circulation*, the RTC would implement Mitigation Measure T-1 as a condition of project approval to incrementally reduce vehicle trips by promoting walking and bicycling between the city of Santa Cruz and the proposed trail.

If the existing railroad tracks are left in place under the Proposed Project, the potential future operation of excursion trains in the rail corridor during summer weekend and holidays between Santa Cruz and Davenport would increase parking demand. It is assumed that some recreational users would park in the Davenport Beach parking area to access the excursion trains. In this case, parking demand for the proposed trail would combine with rail use at the parking area during summer weekends. However, as discussed in Section 3.10, *Transportation/Circulation*, overflow parking space would remain available to accommodate trail users on several miles of Highway 1 parallel to the rail corridor. Therefore, the Project's contribution cumulatively to an impact on parking availability would not be significant.

3.13 Avoidance, Minimization, and Mitigation Measures

The following table summarizes the mitigation measures for each resource identified in the Environmental Assessment for the North Coast Rail Trail Project. The table also identifies the timing of the mitigation measures and the responsible agency or party. The measures identified are consistent with those identified in the NCRT EIR (RTC 2019) with annotations where appropriate that measures will be finalized in coordination with state and federal regulators when obtaining permits. Mitigation Measure BIO-8(b): Construct a Boardwalk in Coastal Dune Habitat, identified to protect dune habitat within the Project corridor, has been removed since certification of the EIR in March 2019. Subsequent design iterations have resulted in realignment of the Proposed Project trail alignment which would result in avoidance of sensitive dune habitat and has therefore negated the need to construct a boardwalk through dune habitat.

Table 3.13-1 Avoidance, Mitigation, and Minimization Measures

MITIGATION MEASURE	Implementation Timing	Responsible Agency or Party
Aesthetics and Visual Resources		
MM AES-3. Minimize Artificial Appearance of Coastal Armoring. At the eroding coastal bluff near Davenport, a rmoring to stabilize the base of the slope shall be designed to minimize its	Prior to and during construction	CFL and RTC
a rtificial appearance. The color and texture of armoring materials shall be visually compatible with the appearance of the surrounding coastal bluff. These design features shall be included in the final planset prior to the initiation of construction.		
Agricultural Resources		
 MM AG-1. Implement Agricultural Land Conservation Measures (Optional Measure) Pri or to is suance of any grading permits, the RTC shall provide that for every 1.0 acre of FMMP Important Farmland (Prime Farmland, Unique Farmland, and Farmland of Statewide Importance) in the Project corridor that is permanently converted from a ctive a griculture to non-agricultural use as a result of trail development, 1.0 acre of land of comparable agricultural productivity shall be preserved in perpetuity. Said 1:1 mitigation shall be satisfied through one or more of the following: Granting a perpetual conservation easement(s), deed restriction(s), or other farmland conservation mechanism(s) to the County or qualifying land management entity, ⁶ such as the Land Trust of Santa Cruz County, for the purpose of permanently preserving agricultural land. The required easement(s) area or deed restriction(s) shall, therefore, total a minimum of 1.4 acres of FMMP Important Farmland. The land covered by said off-site easement(s) or deed restriction(s) shall be located in Santa Cruz County. Making an in-lieu payment to a qualifying entity, such as the Land Trust of Santa Cruz County, to be applied toward the future purchase of a minimum of 1.4 acres of FMMP Important Farmland in Santa Cruz County, together with an endowment a mount as may be required. The payment amount shall be determined by the qualifying entity or a licensed appraiser. Making an in-lieu payment to a qualifying entity, such as the Land Trust of Santa Cruz County, to be a pplied toward a future perpetual conservation easement, deed restriction, or other farmland conservation mechanism to preserve a minimum of 1.4 acres of FMMP Important Farmland in Santa Cruz County. The a mount of the payment shall be equal to 110 percent of the amount determined by the qualifying entity or a licensed appraiser. Any combination of the above. <td>Prior to construction</td><td>RTC</td>	Prior to construction	RTC
MM AG-3(a). Implement Measures to Reduce Construction-Related Conflicts with Agricultural Operations The following measures shall be implemented during construction to reduce potential conflicts between construction-	Prior to and during construction	CFL and RTC
related activities and agricultural operations:		

⁶ A qualifying entity would be an incorporated land conservancy that has demonstrable ability to purchase, hold, and manage agricultural conservation easements and that possesses accreditation from the Land Trust Alliance.

NORTH COAST RAIL TRAIL PROJECT 167

MITIGATION MEASURE	Implementation Timing	Responsible Agency or Party
 Staging areas shall not be placed in or directly a djacent to active agricultural areas and access to staging areas shall not block or inhibit access to existing farmland or farm access roads Where feasible, construction adjacent to agricultural areas shall not occur during peak harvest periods, typically in the fall months When construction activities must occur during agricultural harvest (for example, to avoid nesting bird season), reas onable access to farmland, as determined by the CFL or RTC in consultation with the North Coast Farmers, shall be maintained; while precise timing cannot be specified, CFL and RTC would endeavor to consult with the Farmers as early as feasible in the development of the construction schedule The construction contractor shall designate a contact for construction-related complaints. Contact information shall be provided to agricultural operators a djacent to the railline, and shall be posted at construction staging a reas. The contractor shall respond to complaints in a timely manner These measures shall be included in final design plans and implemented by the construction contractor. The RTC or its designee shall review plans to confirm inclusion of these measures and conduct spot-check monitoring during construction to ensure compliance. 		
MM AG-3(b). Install No Trespassing Signs Prior to Operation Signs clearly indicating "No Trespassing" shall be installed at keylocations, to be identified by the RTC or CFL in consultation with the North Coast Farmers. The signs shall specify the legal ramifications for trespassing on adjacent properties. The Trail Manager shall be responsible for ensuring the signs are properly maintained and shall replace signs when they are removed or damaged such that they are no longer legible.	Pri or to public use	RTC and CFL
MM AG-3(c). Regularly Remove Solid Waste and Litter during Operation Once the trail is open for public use, the Trail Manager shall ensure that solid waste is collected from each of the 23 proposed trash receptacles twice-weekly, or more often as needed to ensure that the trash and recycling receptades located along the trail and in the three parking lots do not overflow. The frequency shall be determined by the Trail Manager and may vary seasonally, with more frequent collection in the summer months when the trail is busy. Trash/recycling receptades located in the parking lots may require more frequent collection than the receptacles along the trail alignment. The Trail Manager shall be responsible as well for collecting litter along the trail. If litter leaves the trail ROW, the Trail Operator shall ensure that the litter in the vicinity of the trail that is reasonably attributed to trail use is removed within a reasonable time frame. Access to agricultural fields for the purpose of litter removal shall be coordinated with on-site agricultural operators, taking into account pesticide/fumigant restrictions and the goal of minimizing soil compaction or direct contact with crops. The Trail Manager shall not enter a djacent a gricultural fields without express permission by the agricultural operator. All solid waste and recyclable materials shall be properly disposed. Additionally, the Trail Manager shall identify garbage, feces, and trampling associated with human activity, including homeless/transient encampments, and report such activity to the County Sheriff and State Parks.	Post construction	RTC a nd/or designated trail ma nager
MM AG-3(d). Post Notices to Promote Food Safety Prior to Operation Prior to the trail opening for public use, the RTCs hall post notices of ongoing a gricultural a ctivities a long the trail alignment, at least every mile, in addition to posting notices at the trail entrances. The location of the notices posted a long the trail shall	Prior to public use	RTC and/or designated trail manager

MITIGATION MEASURE	Implementation Timing	Responsible Agency or Party
be identified by the RTC in consultation with the North Coast Farmers. The following information shall be added to the		
notices, at minimum:		
 A reminder that dogs and horses are prohibited on the trail, consistent with State Parks regulations. Notice that trail users are required to use restroom facilities in consideration of food hygiene issues on a djacent 		
agricultural lands, and provide the location of the restroom facilities at the Davenport Beach, Panther/Yellowbank Beach, and Wilder Ranch parking lots.		
MM AG-3(e). Install Agricultural Interpretive Exhibits prior to Operation.	Pri or to public use	CFL and RTC
Pri or to the trail opening for public use, a gricultural interpretive exhibits shall be installed at key locations a long the trail to highlight specifically the importance of agriculture in the North Coast area, consistent with MBSST Master Plan Design Guidelines. The signs shall be intended to educate trail users about the history of North Coast agriculture, typical agricultural practices, and other information determined a ppropriate in consultation with the North Coast Farmers. The displays shall explain that not all materials applied in nearby a gricultural fields are pesticides, but rather may be fertilizers or soil amendments. At least five exhibits shall be placed along the trail in proximity to agricultural operations, and shall be installed in coordination and compatible with other interpretative information (e.g., Sanctuary/coastal education signage).		
MM AG-4(a). Relocate Farm Utilities Affected by Trail Construction	Pri or to	RTC and CFL
The RTC and CFL shall be responsible for the actual and reasonable costs to disconnect, dismantle, remove, reassemble, and reinstall a gricultural utilities and infrastructure (including, but not limited to, irrigation system components, farm access roads, and power supplies) which was installed originally pursuant to legal entitlements to occupy or use the affected land (e.g., leases, contracts, a greements) in or immediately a djacent to the trail ROW. RTC maintains the right to decommission and/or cap unidentified utilities on rail ROW. Utilities shall be relocated in a timely manner to avoid service disruptions.	construction	
MM AG-4(b). Design and Maintain Trail Crossings to Accommodate Farm Equipment and Restrict Access	After construction	CFL, RTC, and/or
Trail crossings shall be designed to accommodate farm equipment. This shall include the following: Crossings shall accommodate farm equipment measuring 19-foot in width, and shall be paved with a surface that can withstand tractor grousers	of trail crossings	Designated Trail Manager
 Pending consultation with the California Coastal Commission, gates may be installed at entrances some crossings to prevent access to farmlands by trail users. The gates could include lock system to ensure access by a gricultural operators, the Trail Manager, State Parks personnel, and emergency first responders The Trail Manager shall be responsible for clearing excessive soil, mud, and other debris carried onto the trail by farm 		
vehicles, as needed to ensure safe crossing by pedestrians and bicyclists		
MM AG-5. Establish Pesticide Spray Notification Procedures and Install Temporary Warning Signage along Trail.	Pri or to public use	RTCand/or
The RTC shall establish notification procedures whereby a gricultural operators adjacent to the Project alignment notify the Trail Manager at least 24 hours prior to a pplication of pesticides of primary concern within 100 feet of the trail. The Trail Manager shall develop the list of pesticides of primary concern in consultation with the Agricultural Commissioner and shall include on the list those pesticides most likely to impact public health. The Trail Manager's hall update the list annually based	Temporary notices posted within 24-hours of notification of	Designated Trail Manager
on PURs, latest state and federal pesticide regulations, and Agricultural Commissioner recommendations.	application of	

MITIGATION MEASURE	Implementation Timing	Responsible Agency or Party
Upon notification, the Trail Manager or their designee shall place temporary signage on the trail in the vicinity of pesticide application. The signs shall be placed in a location highly visible to trail users, and shall indicate the type of pesticide being applied, the duration of application activities, the potential health hazards associated with exposure to the pesticide, and that trail users enter at their own risk. The notices hall additionally include the web address to the National Pesticide Information Center (http://npic.orst.edu/).	pesticide of pri mary concern.	
Biological Resources		
 MM BIO-2. Conduct Biological Monitoring for California Red-Legged Frog (CRLF) and Other Sensitive Wildlife Species CFL and their construction contractor shall conduct construction monitoring for California red-legged frog (CRLF) and other sensitive wildlife species, as a greed to with USFWS and CDFW, and may include the following: Prior to initiation of construction a ctivities, a USFWS- and CDFW-approved biologists shall prepare a construction monitoring plan that identifies all areas to be protected with exclusion fencing on a 1:1500 scale map (or similar scale determined to be practicable), and all areas requiring monitoring by a USFWS- and CDFW-approved biologist or trained construction monitor. Prior to initiation of construction activities, a USFWS- and CDFW-approved biologists shall conduct an environmental training for all construction personnel. The training shall include a description of CRLF and its habitat, and measures to protect CRLF, and other sensitive wildlife species known or with potential to occur in the Project alignments and surroundings (sensitive fish species, potential Santa Cruz black salamander and western pond turtle, sensitive and native nesting bird species, potential roosting bats species, and San Francisco dusky-footed woodrat). Prior to initiation of construction activities, the construction contractor shall install exclusion fencing (solid silt fencing) in specified areas along the project boundaries, 2.0 feet below grade and 3.0 feet a bove grade, with wooden stakes at intervals of not more than 5.0 feet. The fence shall be maintained in working order for the duration of construction activities. The USFWS-approved biologist shall inspect the fence daily and notify the construction foreman when fence maintenance is required. The fence shall allow for wildlife passage across the alignment at intervals to be determined in conjunction with USFWS and CDFW. 	Prior to and during construction	CFL and RTC

MITIGATION MEASURE	Implementation Timing	Responsible Agency or Party
 Once these activities have been completed, the approved biologist or construction monitor shall conduct daily morning inspections of the work area prior to daily construction initiation. The biologist shall check underneath any vehicle or he avy equipment that is planned to be moved within the construction site for CRLF and amphibians. The USFWS- and CDFW-approved biologist shall train a designated construction monitor who shall oversee implementation of all protective mitigation measures when the USFWS-approved biologist is not present. This representative shall be trained in the identification of special-status amphibians. This representative shall not have the authority to handle special status species. FHWA construction operations engineer shall have the authority to stop work that may result in the take of a special status species at the request of UFWS- and CDFW-approved biologist and construction monitor. At the end of each work day, excavations shall be secured with a cover (preferably) or a ramp to prevent wildlife entrapment. All trenches, pipes, culverts or similar structures shall be inspected for a nimals prior to burying, capping, moving, or filling. USFWS- and CDFW-approved biologist shall remove invasive aquatic species such as bullfrogs and crayfish from suitable a quatic, if present. 		
MM BIO-4. Conduct Breeding Bird Survey and Identify Protective Buffers prior to Construction The avian breeding season occurs between February 1 and September 15. If feasible, vegetation and tree removal activities shall occur between September 15 and November 1 to a void impacts to breeding birds and other sensitive biological resources, consistent with the preferred construction windows identified in Mitigation Measure BIO-8(d). If Project activities are initiated during breeding bird season (between February 1 and September 15) or if construction activities lapse for a period of two weeks or more, a qualified wildlife biologist shall conduct a vian breeding surveys and identify protective measures prior to initiating and/or resuming construction. If the biologist identifies breeding birds utilizing the trail alignment and surrounding area, the biologist, in consultation with USFWS and/or CDFW, shall establish buffers a ppropriate to the observed nesting species to protect nesting activities from disturbance, based on standard protocols such as those outlined in the Nesting Bird Management Plan (PG&E 2015). Sensitive bird species that are known to nest adjacent to the trail alignments (northern harrier, American peregrine falcon, western snowy plover) shall be given special consideration.	Prior to and during construction	CFL and RTC
MM BIO-5. Implement Measures to Protect Roosting Bats during Construction Bat maternity roosting occurs typically between May 1 and September 1, and winter hibernacula (shelter occupied during the winter by a dormant animal) for many bat species are found between November 1 and February 15. If feasible, the construction contractor shall conduct limbing/tree removal operations between September 15 and November 1 to avoid bat maternity roosts and winter hibernacula, as well as other sensitive biological resources. These dates are consistent with the preferred construction windows identified in Mitigation Measure BIO-1(a). To avoid impacts to resident roosting bats, a qualified biologist shall conduct a pre-construction survey for bats prior to trimming, limbing, or tree removal during all months as follows: A qualified biologist shall determine if bats are utilizing the site for roosting. For any trees/snags that could provide roosting space for cavity or foliage-roosting bats, the trees/snags and foliage shall be thoroughly evaluated to determine	Prior to construction	CFL and RTC

MITIGATION MEASURE	Implementation Timing	Responsible Agency or Party
if bats are present. Visual inspection, trapping, and/or acoustic surveys shall be utilized as initial techniques. If roosting bats are found, the biologist shall develop and implement acceptable passive exclusion methods in coordination with or based on CDFW recommendations. If feasible, exclusions hall take place during the appropriate windows (February 15-May 1 or September 1-October 15) to avoid harming bat maternity roosts and/or winter hibernacula (authorization from CDFW is required to evict winter hibernacula for bats). If established maternity colonies are found, a minimum 500-foot buffer shall be established around the colony to protect pre-volant young from construction noise until the young can fly; or implement other measures acceptable to CDFW. If a tree is determined not to be an active roost site for cavity-roosting bats, it may be immediately limbed or removed as follows: To avoid harming potential foliage roosting bats, limbs shall be lowered, inspected for bats by a bat biologist, and chipped immediately or moved to a dump site. Alternately, limbs may be lowered and left on the ground until the following day, when they can be chipped or moved to a dump site. No logs or tree sections shall be dropped on downed limbs or limb piles that have not been in place since the previous day.		
MM BIO-6. Implement Dusky-Footed Woodrat Protection Measures During Construction Prior to construction, a qualified biologist shall conduct a preconstruction survey for woodrat houses, and clearly flag all houses within the construction impact area and immediate surroundings. The construction contractor shall a void woodrat houses to the extent feasible by installing a minimum 10-foot (preferably 25-foot) buffer with silt fending or other material that shall prohibit encroachment. If this buffer and avoidance is not feasible, the qualified biologist shall allow encroachment into the buffer, but preserve microhabitat conditions such as shade, cover and adjacent food sources. Additionally, if avoidance is not possible, a qualified biologist shall develop and implement a Woodrat Relocation Plan. The plan shall be developed in consultation with CDFW (and review by CCC and California State Parks) and may include: Step 1. Live Trapping. Trapping efforts shall not take place during lownight temperatures (below 40 degrees Fahrenheit), inclement or extreme weather conditions. To reduce affects to vulnerable young during their breeding season, work shall be scheduled between August 1 and October 30. Step 2. Dismantling. For occupied houses, the existing woodrat house shall be dismantled and the woody debris, including cached food and nesting material, carried to the nearest suitable relocation site outside the Project footprint and used to build an artificial shelter. If no San Francisco ducky-footed woodrats are captured at a given house, it shall be dismantled by hand to ground level, and the woody debris spread to reduce rebuilding. Step 3. Artificial Shelter Location and Installation. Sites for artificial shelters shall be located in proximity to the original house location and no closer than 20 feet from existing woodrat houses and other artificial shelters. Choose the best available microhabitat, ideally in a location with sun and shade and if possible under the same species of tree or shrub as was present at	Prior to construction	CFL and RTC

MITIGATION MEASURE	Implementation Timing	Responsible Agency or Party
Step 4. Release of San Francisco Dusky-footed Woodrat. The occupied live-trap shall be placed against the entrance to the artificials helter, opened, and the woodrat allowed to enter, ideally on its own accord. After the individual enters, the entrance shall be loosely but completely plugged with dirt and leaf duff to encourage it to stay, at least for the short-term. Step 5. Monitoring. Monitoring shall be conducted for 30 days after relocation is completed and include infrared and motion activated cameras and an occupancy assessment. Step 6. Safety Measures. Human exposure to woodrats and possible diseases carried by woodrats shall be minimized. Step 5. Reporting. A report on San Francisco dusky-footed woodrat nest monitoring shall be provided to CDFW, CCC, and California State Parks within 30 days following the end of the monitoring period and shall include the methods and results of trapping and relocation, occupancy determinations, and discussion of any remedies that may be needed.		
 MM BIO-8(a). Minimize Construction in Sensitive Habitats To the extent feasible, all trail construction a ctivities, including a ccess routes, staging areas, stockpile a reas, and equipment maintenance are to be located outside of the limits of mapped sensitive habitats. Sensitive habitat areas shall be mapped by a qualified biologist and clearly shown on construction plans. Temporary fencing (e.g., silt fencing) shall be installed at the outermost edge sensitive habitats and shall not be disturbed except as required for trail construction. Vegetation removal shall be limited to the minimum extent necessary to a chieve project objectives. Mature trees will be retained wherever feasible and limbing of trees and shrubs in coastal scrub, arroyo willow scrub and riparian forest, and coast live oak woodland should be favored in lieu of removal. When possible, during construction stumps and burls of native vegetation shall be retained to allow for re-sprouting following project completion. Arroyo willow riparian forest i mpacted by slope stabilization activities shall be minimized to the maximum extent feasible. Construction of retaining walls, slope contouring, and other stabilization techniques shall be limited to the footprint of the required work area. Silt fencing and other erosion control measuress hall be placed immediately downslope to prevent sediments and debris from entering stream courses and degrading water quality. Bioengineering techniques (e.g. low crib walls, vegetation planting) shall be used as a slope stabilization a pproach, when feasible. Limbing and removal of coast live oak trees located in coast live oak forest habitat shall be minimized to maintain canopy cover, nesting and roosting habitat for bird and bat species, and understory habitat for wildlife, including woodrats and other small mammals. Wherever feasible, CFL and RTC shall implement design options to a void construction activities in sensitive habitats by shifting the trail alignment to t	During construction	CFL and RTC
MM BIO-8(c). Develop Project-specific Biological Resources Mitigation and Management Plan for Impacts to Biological Resources Resulting from Trail Construction and Operation A qualified (USFWS- and CDFW-approved) biologist shall prepare a Project-specific Biological Resources Mitigation and Management Plan (MMP) to compensate for direct and indirect impacts to sensitive habitats, including ESHA, and other sensitive biological resources resulting from trail construction and operation. The MMP shall compensate for permanent loss of sensitive habitats, through the creation, restoration, and enhancement of in-kind sensitive habitat, as close to impacted	Prior to and during construction	CFL and RTC

MITIGATION MEASURE	Implementation Timing	Responsible Agency or Party
areas as possible within the study area, or on suitable State Parks lands immediately coastward of the alignment in consultation with State Parks. To protect against the loss of ecological functions and values, compensatory mitigation shall re-create the following features of existing sensitive habitat that would be impacted by the Proposed Project: habitat mosaic, edge habitats, and proximity to wetl ands and other waters. A portion of compensatory mitigation shall re-create the linear a spect and provision for wildlife dispersal of existing habitats, where these features are potentially lost as a result of the Proposed Project. This feature shall be designed to protect against fragmentation of remaining habitat patches adjacent to the rail bed. In a ddition, the Biological Resources MMP shall include the following: Description of the trail alignment including a creage of temporary and permanent impacts to coastal scrub, arroyo willow scrub, arroyo willow riparian forest, coast live oak forest, and coastal dune habitats, including the number and type of trees slated for removal. Acreage of temporary and permanent impacts to CRLF breeding and non-breeding a quatic habitat, upland, and dis persal habitat. Ecological functions and values assessment of sensitive habitats, including CRLF habitat to determine suitable mitigation ratios (at a minimum, no-net-loss) in consultation with USFWS, CDFW, and CCC. Goals of compensatory mitigation, including types and areas of sensitive habitat to be created, restored, and/or enhanced; number and type of trees to be replaced, specific functions and values of mitigation habitat types, mitigation ratios (created/restored/enhanced: impacted), and performance criteria, including: Conservation of functions and values of CRLF critical habitat (including breeding and non-breeding a quatic habitat features, safe movement and dispersal between a quatic features and upland and dispersal habitat that meet the criteria for primary constituent elements for CRLF); Conservation of e		
 shelter. Such compensatory mitigation must occur as close to impacted areas as feasible and result in no-net-loss (minimum 1:1 replacement ratio) of sensitive habitat types, or their functions and values. Location and acreage of sensitive habitat, including CRLF habitat, mitigation areas including ownership status, and existing functions and values of restored and/or enhanced sensitive habitats. Detailed sensitive habitat creation and/or restoration construction and planting techniques. Description and design of habitat requirements for sensitive wildlife known to occur in the study area and immediate surroundings (including CRLF, potential Santa Cruz black salamander, western pond turtle, western snowy plover, northern harrier, American peregrine falcon, native nesting bird's pecies, potential roosting bat's pecies, and San Francisco dusky-footed woodrat) Maintenance activities during the monitoring period including replanting native vegetation found within similar habitats within the same watershed and weed removal that a void take of CRLF and other sensitive wildlife's pecies. Trail maintenance activities would employ hand-tools only. The use of pesticides or herbicides would be prohibited. 		

MITIGATION MEASURE	Implementation Timing	Responsible Agency or Party
 Strategies to protect remaining sensitive habitats along the trail corridor and surroundings from direct and indirect impacts from trail users and illegal camping, such as: (strategies may include 		
 split-rail and wire fencing, interpretive signage including specific information a bout sensitive habitats and species and "leave no trace" content, and 		
 green fencing (dense vegetative buffers consisting of plants pecies that deter human passage such as poison oak, Pacific blackberry, and stinging nettle), and 		
 linear replacement wetlands (see Mitigation Measure BIO-9[b]) of sufficient width (e.g., greater than 6 feet) and depth (e.g., greater than 2.5 feet) to deter crossing. 		
 Strategies to protect wildlife movement, both a cross and along the trail corridor, supported by complex and mature sensitive habitat mosaics, including perennial water sources. 		
 Consideration of experience-based management approaches, the science of recreation ecology, and social carrying capacity a nalysis⁷ in the development of this MMP. 		
 Long-term quantitative and qualitative monitoring and reporting, including consideration of carrying capacity a nalysis and alternative approaches, and documenting the ability to meet or surpass performance criteria. 		
 Ada ptive management strategies to: identify shortcomings in meeting performance standards; ensure long-term viability of existing, enhanced, restored, and/or newly-created sensitive biological resources; enhance ecological functions and values of sensitive habitat mitigation areas, including CRLF habitat and habitat 		
for wildlife movement; o as certain the sufficiency of the parking lots, trail access, facilities development and management, and interpretive design features associated with the project to protect biological resources, with consideration given to adaptive management strategies identified in recreation ecology and social carrying capacity analysis references; o if impacts from illegal camping and other off-trail uses result in failure to meet performance standards, a daptive		
management strategiess hall include reducing the hours of operation of the trail and associated facilities (restrooms and parking lots) to be consistent with State Parks hours (open from 8:00 a m to sunset).		
Mitigations, Mitigation area locations, and final replacement ratios (e.g., potentially above the minimum "no-net-loss" ratio set here)s hall be determined in consultation with the relevant agencies, as follows.		
U.S. Fish and Wildlife Service (USFWS). California red-legged frog (CRLF)		

⁷ Garrigos Simon, F.J., Y. Narangajavana, and D. Palacios Marques. 2004. Carrying capacity in the tourism industry: a case study of Hengistbury Head. Tourism Management 25(2): 275-283; Knight, Richard L., and Kevin J. Gutzwiller, editors. 1995. Wildlife and recreationists: Coexistence through management and research. Washington, D.C: Island Pres; Leung, Yu-Fai and Jeffrey L. Marion. 2000. Recreation Impacts and Management in Wilderness: AState-of-Knowledge Review. U.S. Department of Agriculture, Forest Service Proceedings RMRS-P-15-VOL-5. Washington, DC 2000; Manfredo, Michael J., and Richard A. Larson. 1993. Managing for wildlife viewing recreation experiences: an application in Colorado. Wildlife Society Bulletin 21:226–236; Manning, Robert E. 2002. "How Much Is Too Much: Carrying Capacity of National Parks and Protected Areas." Monitoring and Management of Visitor Flows in Recreational and Protected Areas Conference Proceedings. A. Amberger, C. Brandenburg, A. Muhar, editors. 2002. 306-313.

⁸ see Footnote 5 abov e.

MITIGATION MEASURE	Implementation Timing	Responsible Agency or Party
California Department of Fish and Wildlife (CDFW). Sensitive habitats, work below the break in bank of stream		
corridors, riparian habitat, Fully-Protected species, Species of Special Concern California Coastal Commission (CCC) Environmentally sensitive habitat areas (ESHA)		
Cambrida Coasta Commission (CCC). Environmentally sensitive mashacareas (Estra)		
 California State Parks. Sensitive resources and habitats on State Park property The draft MMP shall be submitted to USFWS, CDFW, CCC, and California State Parks for review prior to formal adoption. 		
Monitoring reports will be provided to these agencies.		
MM BIO-8(d). Implement Best Management Practices (BMP) during Construction	Pri or to and during	CFL and RTC
The construction specifications shall include the following BMPs to protect water quality and biological resources during project construction activities.	construction	
• Minimize removal or disturbance of existing vegetation outside of the footprint of project construction activities [refer to Mitigation Measures BIO-8(a) and BIO-9(a)].		
• Limit site access and parking, equipment storage and stationary construction activities to the designated staging areas to the maximum extent feasible.		
Prior to staging equipment on-site, clean all equipment caked with mud, soils, or debris from off-site sources or previous project sites to avoid introducing or spreading invasive exotic plant species. When feasible, remove invasive exotic plants from the Project area. All equipment used on the premises should be cleaned prior to leaving the site for other projects.		
Position all stationary equipment such as motors, pumps, generators, and/or compressors over drip pans. At the end of each day, move vehides and equipment as far away as possible from any water body adjacent to the Project site in a level staging area. Position parked equipment also over drip pans or absorbent material.		
 Check under all equipment for wildlife before use. If any listed or special-status wildlife is observed under equipment or in the work area, do not disturb or handle it. Ce ase Project activities and contact the biological monitor or resource agencies for further guidance, if the animal continues to be encountered in the Project area. 		
• If security fencing is installed around the construction site, allow for passage of wildlife to maintain a link between inland and coastal habitats including stream corridors during construction activities. Prohibit the use of plastic mesh safety fencing to prevent wildlife entrapment.		
Avoid working at night or during rain events when special-status amphibians and mammals are generally more active. Consult weather forecasts from the National Weather Service at least 72 hours prior to performing work.		
 Properly contain and remove all food trash that may attract predators into the work area and construction debris and trash from the work site on a regular basis. 		
• Refuel and perform all vehicle and/or equipment maintenance off-site at a facility approved for such activities.		
■ To the greatest extent feasible, stabilize all exposed or disturbed areas in the Project area. Install erosion control measures as necessary such as silt fences, jute matting, weed-free straw bales, plywood, straw wattles, and water check bars, and broad casting weed-free straw where ver silt-laden water has the potential to leave the work site and enter the nearby streams. Prohibit the use of monofilament erosion control matting to prevent wildlife entanglement. Modify, repair, and/or replace erosion control measures as needed.		

MITIGATION MEASURE	Implementation Timing	Responsible Agency or Party
 Revegetate with native vegetation found within similar habitats within the same watershed to minimize erosion, prevent the establishment of invasive weeds, and accelerate the recovery of native vegetation communities. Whenever feasible, certain construction a ctivities will be timed to a void impacts to sensitive habitats and wildlife species, as presented in Table 3.4-5 of the EIR, and at the end of this MMRP. Ideally, most if not all vegetation clearing will be done in the fall. 		
MM BIO-9(a). Minimize Construction-related Activities in Palustrine Emergent Wetlands and Aquatic/Riverine Habitats Minimize construction related activities including, but not limited to, access routes, staging areas, stockpile areas, and equipment maintenance, within or adjacent to the limits of palustrine emergent wetlands and a quatic/riverine habitats, to the extent feasible. Wetlands and aquatic/riverine areas shall be clearly shown on construction plans. Temporary fencing (e.g., silt fencing) shall be installed at the outermost edge of all features not directly affected by trail construction.	Prior to construction	CFL and RTC
MM BIO-9(b). Develop and Implement Wetland Mitigation and Monitoring Plan A qualified biologist shall be retained to prepare a Wetland Mitigation and Monitoring Plan (MMP) for all direct and indirect impacts to wetlands and a quatic/riverine habitats resulting from trail construction, resulting in no-net-loss (minimum 1:1 replacement) of these sensitive habitat types. The mitigation area locations and replacement ratios shall be determined in consultation with the USFWS, NOAA Fisheries, USACE, Central Coast RWQCB, California Coastal Commission, and California Department of Fish and Wildlife. It is expected that mitigation requirements shall be based on the determination by the California Coastal Commission that the trail is a resource-dependent use by providing safe pedestrian and bicycle access to the recreation (e.g., beaches, scenic viewpoints) along the northern Santa Cruz coast and based on its capacity for "nature study" pursuant to Section 30233(a)(7) of the Coastal Act. The Wetland MMP shall include the following: Description of the Project including acreage of temporary and permanent impacts to palustrine emergent wetlands, Coastal Act wetlands including arroyo willow scrub and arroyo willow riparian forest, and a quatic/riverine features as identified in a formal delineation of jurisdictional wetlands and other Waters of the U.S. Ecological functions and values assessment of wetlands, including a determination of regulatory status and permitting requirements to determine suitable mitigation ratios Goals of compensatory mitigation project including types and areas of wetland and a quatic/riverine habitat to be created, restored, and/or enhanced; specific functions and values of mitigation habitat types; and mitigation ratios (created/restored/enhanced: impacted) Location and acreage of wetland and riparian mitigation areas including size, ownership status, and existing functions and values of restored and/or enhanced sensitive habitats Detailed wetland and a quatic/riverine construction and plan	Prior to and during construction	CFL and RTC

IITIGATION MEASURE	Implementation Timing	Responsible Agendor Party
Long-term quantitative and qualitative monitoring and reporting, documenting a bility to meet or surpass performance		
criteria		
Adaptive management strategies to ensure long-term viability and enhance ecological functions and values of sensitive habitat mitigation areas		
Strategies to protect remaining wetland and aquatic/riverine habitats along the trail corridor from direct and indirect		
impacts from trail users. Strategies may include split-rail fencing, interpretive signage, and green fencing (dense vegetative buffers)		
ne <i>draft</i> MMP shall be submitted to USFWS, CDFW, CCC, and California State Parks for review.		
IM BIO-C(a). Include Cumulative Conservation Goals and Objectives in Project-Specific Biological Resources Mitigation	Prior to and during	CFL and RTC
nd Management Plan (MM BIO-8(c))	construction	
o mitigate for cumulative impacts, the Project-Specific Biological Resources Mitigation and Management Plan (MMP)		
eveloped as Mitigation Measure BIO-8(c) shall include specific goals, objectives, and qualitative performance criteria to		
a intain functional connectivity between habitat patches and opens paces, including the functions and values of the existing		
near feature comprised of sensitive habitats and wetlands along the rail bed, for move ment, dispersal, migration, and enetic exchange of native plants and animals through the conservation of:		
Sensitive habitats and edge habitats;		
Ecosystems services and water quality associated with wetlands, creeks, drainages, riparian habitat;		
Wildlife movement habitat, including resources for foraging; hydration; cover, shelter, aestivation/hybernacula; nesting		
and breeding; movement, dispersal, migration; with special consideration given to the sensitive and breeding species listed above; and		
Contiguous natural landscapes and connected hunting territories for higher order predators.		
ne MMP s hall consider following strategies:		
Wildlife bypasses; and		
Interpretive signs with "leave no trace" educational content		
ne MMP s hall include adaptive management s trategies specifically a dd ressing cumulative impacts if performance criteria re not met.		
ne MMP shall include an evaluation of (and a daptive management as needed for) the effects of illegal camping, litter		
ncluding human foods), urine and fecal matter, and illegal off-leash dogs on biological resources.		
IM BIO-C(b). Include Maintenance and Conservation of Biological Resources in the Project Operations & Maintenance	Prior to and during	CFL and RTC
an	construction	
o mitigate for cumulative impacts, the Project Operations & Maintenance Plans hall provide for the maintenance and		
ons ervation of biological resources along the trail alignment by maintaining fencing and vegetative barriers which protect		
ological resources, install and maintain additional protective fending around a reas determined biologically sensitive by a		

MITIGATION MEASURE	Implementation Timing	Responsible Agency or Party
MM CR-1(a). Install Historical Interpretive Exhibits Prior to Trail Use Consistent with MBSST Master Plan Design Guidelines, RTC shall develop an on-site interpretive exhibit with materials concerning the history and engineering features of the former Davenport Branch Line and its character-defining features. The exhibits shall be installed at key locations along the trail to specifically highlight the importance of the Davenport Branch Line (such as the Davenport Beach and Panther/Yellowbank Beach parking lots), including its earthen embankments and association with the Santa Cruz Portland Cement Company. Interpretation of the site's history shall be supervised by an architectural historian or historian who meets the Secretary of the Interior's Professional Qualification Standards, and may engage additional consultants to develop the display. There shall be at least five exhibits, including signage and salvaged materials, such as small segments of original ballast, ties, and rail, to be placed intermittently along the trail route as approved by the lead agency. The historical interpretive exhibits shall be designed in conjunction and compatible with interpretive exhibits for nature education.	Prior to construction	RTC and CFL
MM CR-2(a). Archaeological Capping at the existing Prehistoric Archaeological Sites prior to Project Construction If warranted based on consultation with the SHPO. Each site within the footprint of the Proposed Project (CA-SCR-56 and CA-SCR-58) may be capped with a geotextile and a layer of sterile fill material. A minimum of 12 inches of fill material shall be placed between any Project ground disturbance and the surface of the archaeological site (e.g., if the maximum depth of ground disturbance at a given location is 3 feet, 4 feet of fill must be placed over the site at that location). Capping shall extend a minimum of 3 feet from the edge of Project ground disturbance but may extend further if required by the nature of Project activities at a given location. Archaeological site areas shall be marked with signage indicating that the locations are environmentally sensitive areas. Signage at these locations shall not indicate the presence of a rchaeological sites. Fencing shall be installed along either side of the trail to discourage off-trail activity in these locations. For resources on State Parks property, a rchaeological capping shall be completed in consultation with State Park and the State Historic Preservation Officer.	During construction	CFL and RTC
MM CR-2(b). Conduct Archaeological Monitoring during Construction Prior to the commencement of construction activities, an orientation meetings hall be conducted by an archaeologist with the general contractor, subcontractor, and construction workers associated with earth disturbing activities. The orientation meetings hall describe the potential of exposing archaeological resources, the types of cultural materials may be encountered, and directions on the steps that shall be taken if such a find is encountered. Topics to be discussed shall include, but not be limited to, Ohlone material culture and a briefhistory of the Town of Davenport and Wilder Ranch. During construction, a qualified archaeologist shall be present during all earth moving activities involving excavation within native soils. Archaeological Monitoring may be reduced or halted at the discretion of the monitors as warranted by conditions such as sediments being excavated are fill, negative findings during the first 60 percent of rough grading, or encountering bedrock. If monitoring is reduced to spot-checking, spot-checking shall occur at regular intervals as determined by the qualified archaeologist or when ground disturbance will extend to depths not previously reached. Archaeological monitoring shall not be reduced on or within 50 feet of known archaeological sites. If previously unknown or undiscovered pre historic or archaeological resources are encountered during ground-disturbing construction activities, the archaeological monitor shall request the construction operation engineer to stop work, and State Parks and the SHPO, if appropriate, shall be notified at once to assess the nature, extent, and potential significance of any prehistoric or archaeological cultural	Prior to and during construction	CFL and RTC

MITIGATION MEASURE	Implementation Timing	Responsible Agency or Party
remains. Procedures to identify and test the resource shall be coordinated with State Parks and the SHPO.		
MM CR-4. Stop Work if Unanticipated Discovery of Human Remains During construction, the construction personnels halls top work if human remains (i.e., bones) are inadvertently discovered during ground-disturbing a ctivities. Consistent with California Health and Safety Code Section 7050.5, if human remains are found, no further disturbance shall occur until the county coroner has made a determination of origin and disposition pursuant to Public Resources Code Section 5097.98. In the event of an unanticipated discovery of human remains, the Santa Cruz County Coroner must be notified immediately. If the human remains are determined to be prehistoric, the coroner is required to notify the NAHC, a representative of which would determine and notify a most likely descendant (MLD). The MLD must complete the inspection of the site within 48 hours of notification and may recommend scientific removal and nondestructive analysis of human remains and items associated with Native American burials. If human remains are found on State Parks Lands, they shall be treated in accordance with State Parks policies with involvement from the State Parks District Tribal Liaison.	During construction	CFL and RTC
TRIBAL CULTURAL RESOURCES		
TCR-1. Conduct Native American Monitoring during Construction In coordination with State Parks archeologist, a Native American monitor shall be retained and remain present during ground disturbing a ctivities within previously identified areas of high sensitivity and any archaeological excavation, and shall participate in the orientation meeting required under Mitigation Measure CR-2(b) in Section 3.5, Cultural Resources. In the event that cultural resources of Native American origin are identified during construction, the Native American monitor shall request the COE to halt and redirect ground disturbance away from the find. CFL, in coordination with State Parks, shall consult with a qualified archaeologist and begin or continue Native American consultation procedures. If it is determined that the resource is a tribal cultural resource, a mitigation plan shall be prepared and implemented in accordance with state guidelines and in consultation with Native American groups. The mitigation plan may include but would not be limited to avoidance, capping in place, excavation and removal of the resource, interpretive displays, sensitive area signage, or other mutually a greed upon measure.	During construction	CFL and RTC
PALEONTOLOGICAL RESOURCES		
MM CR-3. Conduct Paleontological Monitoring during Construction Prior to the commencement of ground disturbing activities, a qualified professional paleontologist shall be retained to prepare and implement a Paleontological Resources Mitigation Plan (PRMP) for the Project. A Qualified Paleontologist is defined as an individual who meets the education and professional experience standards as set forth by the SVP (2010), which includes a BS or BA degree in geology or paleontology, one year of monitoring experience, and knowledge of the local paleontology and collection/salvation paleontological procedures and techniques. The PRMP shall describe paleontological monitoring procedures to be used during construction; communication protocols to be followed if a fossil discovery is made during project development; mitigation recommendations in detail, including and preparation, curation, and final reporting requirements, as described below.	Prior to and during construction	CFL and RTC

MITIGATION MEASURE	Implementation Timing	Responsible Agency or Party
Once the PRMP has been prepared and prior to the start of construction, the Qualified Paleontologist or his or her designee,		
shall conduct Worker Education Awareness Program (WEAP) training for construction personnel regarding the appearance		
of fossils and the procedures for notifying paleontological staffs hould fossils be discovered by construction staff. The WEAP shall be fulfilled at the time of a preconstruction meeting.		
During construction, a qualified paleontological monitor shall be present during earth moving a ctivities (e.g., excavation,		
trenching, drilling) which are 1) wider than three (3) feet; 2) deeper than the typical two (2) feet (at the locations listed in		
Table 2-2, Construction Estimates, in Section 2.6, <i>Project Construction</i> , of this EIR), and in previously undisturbed Santa Cruz		
Muds tone and Pleistocene marine terrace deposits. Monitoring is not required for the entire length of the trail. The duration		
and timing of the monitoring shall be determined by the Qualified Paleontologist and the location and extent of proposed		
ground disturbance. If the Qualified Paleontologist determines that full-time monitoring is no longer warranted, based on		
the specific geologic conditions at the surface or at depth, the Qualified Paleontologist may recommend that monitoring be		
reduced to periodic spot-checking or cease entirely.		
In the event a fossil is discovered by construction personnel or the paleontological monitor anywhere in the Project area, all		
work in the immediate vicinity of the find shall cease and the Qualified Paleontologist shall evaluate the find before re-		
starting work in the area. Typically, fossils can be safely salvaged quickly by a single paleontologist and not disrupt		
construction activity. In some cases, larger fossils (such as complete skeletons or large mammals) require more extensive		
excavation and longer salvage periods. In this case, the paleontologist shall have the authority to temporarily direct, divert or halt construction activity to ensure that the fossil(s) can be removed in a safe and timely manner. Shortly after halting		
construction in the immediate vicinity of the find, the paleontologist shall notify CFL and RTC, which shall then have the		
a uthority to determine how long to maintain the suspension of construction in the immediate vicinity of the find. Before		
allowing the recommencement of construction, CFLs hall allow the paleontologist or his or her designee sufficient time to		
safely remove a representative sample of significant fossils from the find.		
Once salvaged, significant fossils shall be identified to the lowest possible taxonomic level, prepared to a curation-ready		
condition, and curated in a scientific institution with a permanent paleontological collection (such as the UCMP), or with		
State Parks if identified on State Parks property, along with all pertinent field notes, photos, data, and maps.		
At the conclusion of monitoring and laboratory work and museum curation (if required and conducted), a final report shall		
be prepared describing the results of the paleontological mitigation monitoring efforts associated with the Project. The		
reports hall include a summary of the field and laboratory methods, an overview of the project geology and paleontology, a		
list of taxa recovered (if any), an analysis of fossils recovered (if any) and their scientific significance, and recommendations.		
The final report shall be submitted to CFL, RTC and California State Parks, even if paleontological resources are not		
discovered during monitoring. If fossils were discovered during construction, then a copy of the report shall also be		
submitted to the designated museum repository.		

MITIGATION MEASURE	Implementation Timing	Responsible Agency or Party
GEOLOGY AND SOILS		
MM GEO-2. Conduct Design-level Geotechnical Investigation and Implement Recommendations Prior to commencement of construction a ctivities, a registered civil or geotechnical engineer shall prepare a Design-level Geotechnical Investigation for the selected trail alignment. The Design-level Geotechnical Investigation will indude a more detailed analysis of geologic and soil conditions along the trail alignment, which at a minimum shall include the following: Additional soil test borings necessary to fully characterize geologic and soil conditions in the trail alignment, induding but not I limited to soil sampling at critical structurel locations (such as retaining walls and reinforced soil slopes) and parking lots Specific and detailed recommendations for structural setbacks, foundation types and the related criteriato be used in their design, allowable settlement, seismic design considerations including seismically-induced settlement, retaining structures as needed, drainage improvements, and earthwork preparation Quantitative analysis of potentially liquefiable sediments in the trail alignment, including estimates of potential settlement, to assess their potential impact on foundations, slope stability, and lateral spreading potential Detailed geotechnical analysis and design standards for reinforced soil slopes, retaining walls, and other Project fa dilities on or near I oose to very I oose granular soils, including an assessment of the potential for static and seismically-induced settlement, soil preparation and compaction requirements Assessment of compaction needs for existing subgrades below buildings, site walls, and pavement sections to reduce settlement potential Geotechnical design criteria for engineered embankments or retaining walls, including lateral earth pressure values, foundation recommendations, bearing capacity, keyway dimensions and construction recommendations, appropriate slope gradients, slope setbacks, drainage requirements, and specifications and compaction requirements for engineered f	Prior to and during construction	CFL and RTC

MITIGATION MEASURE	Implementation Timing	Responsible Agency or Party
HAZARDS AND HAZARDOUS MATERIALS		
MM HAZ-3. Identify and Verify Locations of Utility Infrastructure Prior to construction, the RTC and CFL shall determine the presence and exact location of any underground utility lines that correspond to the trail alignment or could be affected by trail or parking lot construction. In addition, the presence of any above-ground utility lines in close proximity to the trail alignment and parking lot shall be determined. If any utility lines are found to be in proximity to the Proposed Project, the RTC shall contact the utility line operator about any regulations for grading and construction activities near the lines. Information concerning the size, color, and location of existing utilities must be confirmed before construction activities begin. The construction contract specifications shall require that the contractor provide updates on planned excavation for the upcoming week and identify when construction will occur near a high-priority utility. On days when this work will occur, construction managers shall attend tailgate meetings with contractor staff to review all measures — those identified in the Mitigation Monitoring and Reporting Program and in the construction specifications — regarding these excavations. The contractor's designated health and safety officer shall specify a safe distance to work near high-pressure gas lines. Excavation closer to the pipeline shall not be a uthorized until the designated health and safety officer confirms and documents the following in the construction records: The line was a propriately located in the field by the utility owner using as-built drawings and a pipeline-locating device. The location was verified by hand by the construction contractor. The designated health and safety officer shall provide written confirmation to the RTC that the line has been a dequately located and can be feasibly avoided, and excavation shall not start until this confirmation has been received by the RTC. If utility relocation is required, the RTC shall coordinate with all a ppropria	Prior to construction	RTC and CFL
MM HAZ-4(a). Conduct Soil Sampling and Implement Necessary Remediation Based on further coordination with Environmental Health Division (EHS), if determined necessary, the RTCs hall prepare and submit Work Plan(s) for a Supplemental Soils Investigation to County of Santa Cruz Environmental Health. Following notification that County of Santa Cruz Environmental Health has received, reviewed, and accepted these Work Plan(s), the RTCs hall conduct a Supplemental Soils Investigation, which shall indude soilsampling at selected locations within the limits of the Project corridor under the supervision of a professional geologist or professional civil engineer to identify the concentrations of anticipated contaminants which may include: pesticides, herbicides, TPHs, heavy metals, PAHs, and other reasonably anticipated contaminants of concern. The RTCs hall coordinate with County of Santa Cruz to develop and implement a program to remediate or manage known contaminated soil during construction. If necessary, any additional information gathered from the Supplemental Soil Investigation shall be used to identify locations along the corridor that may require remedial action in order to prevent exposure of construction workers, maintenance personnel, and trail users to these contaminants. The environmental data	Prior to and during construction	RTC and CFL

183

MITIGATION MEASURE	Implementation Timing	Responsible Agency or Party
collected shall also be used to identify the appropriate disposal options for those soils or demolished materials that require off-site disposal.		
Disposal shall occur at an appropriate facility licensed to handle such contaminants and remedial excavation shall proceed under the supervision of an environmental consultant licensed to oversee such remediation. Where possible, potentially contaminated soils and rail ballast shall be stockpiled and characterized to determine the appropriate means and location for proper disposal. The remediation/disposal program shall be approved by Santa Cruz County Environmental Health Services. RTCs hall submit any required correspondence to County of Santa Cruz Environmental Health Division prior to issuance of grading permits. All proper waste handling and disposal procedures shall be followed in a ccordance with applicable DTSC and CalOSHA regulations. Upon completion of the Supplemental Site Investigation, the environmental		
consultant shall prepare a report presenting the findings of the additional assessment. The report shall include figures depicting the boring locations, summary tables of a nalytical data, conclusions, and recommendations.		
MM HAZ-4(b). Prepare and Implement Soils Management Plan The RTCs hall ensure a Soils Management Plan (SMP) is developed by a qualified engineer and implemented in order to protect workers during ground-disturbing a ctivities and to remove and/or mitigate exposure to hazardous-material-containings oil and ballast, where present in the trail corridor. La boratory data for the impacted soil, identified as part of the soils and ballast assessment report prepared under Mitigation Measure HAZ-4(a), shall be used to profile excavated soil prior to transport, treatment, and recycling at a licensed treatment facility. Additional profiling of the export soils shall be performed as needed to satisfy requirements of the receiving facility. Removal, transportation, and disposal of impacted soil shall be performed in accordance with a pplicable DTSC and CalOSHA I laws, regulations, and ordinances. The SMP shall include health and safety information for workers and the general public with an emphasis on potential adverse health effects and how to seek proper help if an accident is suspected, and inform the various contractors and workers of the presence of shallows oil impacted with contaminants and the appropriate measures to avoid exposure to contaminants. These measures may include, but would not be limited to, the following: 1. Install temporary security fencing a round the construction site and flag/cone off the areas of contaminated soils (Hot Spots) until the contaminants are removed	Prior to and during construction	RTC and CFL
 Providing all personnel entering a Hot Spot with site-specific awareness training Requiring that all personnel whose work will involve the excavation or disturbance of soils in and around the Hot Spot must have successfully completed a 40-hour Hazardous Worker (HAZWOPER) training 		
 Requiring a HAZWOPERs upervisor to be on-site at all times during the excavation or disturbance of soils in a Hot Spot Prohibiting personnel who cannot prove that they are a uthorized to enter a Hot Spot or do not have the appropriate personal protective equipment from entering a Hot Spot 		
6. Prohibiting eating, drinking, s moking, chewing gum or to bacco in Hot s pots, and requiring consumable items and a ctivities be confined to designated worker break areas. In the event that contaminated soil and/or ground water are identified where not previously a nticipated during construction, the SMP shall also require that construction cease and that appropriate handling and disposal procedures be implemented.		
Contaminated soils and/or groundwater can be identified by discoloration or stains, distinctive odors, absence of plants and an imals, subsequent erosion from the absence of plant life, or the presence of paint chips or other materials known to		

MITIGATION MEASURE	Implementation Timing	Responsible Agency or Party
contaminate soils. Procedures for properly handling, storing, and disposing contaminated soils may include, but are not limited to, the following:		
1. Placing contaminated soils in properly labeled drums or lined hazardous waste storage/transportation conveyance units (i.e., roll-off waste boxes) in preparation of transportation and disposal		
2. Avoiding temporary stockpiling of contaminated soils or hazardous materials		
3. If temporary stockpiling is necessary:		
a) Covering the stockpile with plastic sheeting or tarps		
b) Installing a berm around the stockpile to prevent runoff from leaving the area		
c) Avoiding stockpiling in or near storm drains or watercourses		
4. Monitoring the air quality during excavation operations at locations potentially exhibiting elevated concentrations of hazardous material		
5. Collecting water from decontamination procedures and treating and/or disposing of it at an appropriate disposal site		
6. Collecting non-reusable protective equipment and disposing at an appropriate disposal site		
HYDROLOGY AND WATER QUALITY		
MM HWQ-1(a). Prepare Accidental Spill Control Plan and Conduct Environmental Training prior to Construction	Prior to and during	CFL and RTC
Prior to commencement of construction activities, CFL or its contractors hall prepare a Spill Response Plan (SRP) and Spill	construction	
Prevention, Control and Countermeasure Plan (SPCC) for the Project, which shall apply to the construction phase. These		
plans shall indude procedures for quick and safe clean-up of accidental spills. The SRP and/or SPCC shall prescribe hazardous		
materials handling procedures for reducing the potential for a spill during construction, and shall include an emergency response program to ensure quick and safe clean-up of accidental spills and proper disposal of contaminants. Additionally,		
the contractor's hall conduct environmental training program to communicate the risk for a ccidental spills, environmental		
concerns and a ppropriate work practices, including spill prevention and response measures to all field personnel prior to		
construction. A construction inspector or monitor shall ensure a copy of these plans are kept at construction staging areas or		
other location accessible and frequented by the construction crew, and shall ensure that the plans are followed during all		
construction a ctivities.		
MM HWQ-1(b). Maintain Vehicles and Equipment during Construction	During	CFL and RTC
All construction vehicles and equipment, including all hydraulic hoses, shall be maintained in good working order to	construction	
minimize leaks that could escape the vehicle or contact the ground. A vehicle and equipment maintenance log shall be		
maintained and updated on a monthly basis for the duration of Project construction. A construction inspector or monitor		
s hall check the vehicles and equipment and ensure the logs are maintained.		
MM HWQ-1(c). Conduct Design-level Drainage Analysis prior to Construction, and Implement Identified Measures to	Prior to and during	CFL and RTC
Minimize Runoff During Construction	construction	
Prior to commencement of construction activities, a registered professional engineer shall conduct a design-level drainage analysis that identifies existing drainage patterns a cross the Project corridor, existing off-site stormwater discharge		

MITIGATION MEASURE	Implementation Timing	Responsible Agency or Party
locations, and stormwater control measures to implement during construction of the project. Where feasible, the drainage a nalysis shall quantify the existing and predicted post-construction peak runoff rates and amounts, both on-site and off-site immediately downgradient of the Project corridor. The drainage analysis shall identify any changes to the location of downgradient discharge of stormwater runoff and any potential impacts to off-site property that would result from those changes. The stormwater control measures to be implemented during construction shall include or be consistent with		
me a sures i dentified to satisfy the erosion and runoff control standards of the NPDES-required SWPPP. The identified stormwater control measures shall be installed when appropriate during the construction process, including during grading, initial site preparation, excavation, and construction as necessary to control stormwater runoff and erosion during all phases of the construction process.		
MM HWQ-1(d). Prepare Stormwater Control Plan prior to Construction and Implement Identified Stormwater Control Measures	Prior to and during construction	CFL and RTC
Prior to commencement of construction a ctivities, the CFL or its contractor shall prepare a Stormwater Control Plan, prepared by a registered professional engineer, a ddressing the post-construction stormwater best management practices to be implemented along the Project corridor. The plans hall include the location of the stormwater control measures and details regarding their size and materials. Stormwater control measures shall be developed to maximize on-site infiltration of stormwater and minimize off-site stormwater discharge during operation of the Proposed Project. Examples of stormwater control measures include a dditional or expanded above-ground retention and/or detention basins, subsurface infiltration devices such as perforated pipes, permeable pavement, and vegetated swales. The Stormwater Control Plan shall be reviewed by a licensed Geotechnical Engineer to ensure conformance with the Design-level Geotechnical Study for the Proposed Project required by Mitigation Measure GEO-1. The plan shall be prepared by a registered Professional Engineer and include, at a minimum, the following: A site map identifying all structural Stormwater Control Measures requiring O&M practices to function as designed O&M procedures for each structural Stormwater Control Measure including, but not limited to, bioswales, retention/detention basins, and culverts Short- and long-term maintenance requirements, frequency of maintenance recommendations, and cost for maintenance estimations All recommended annual maintenance shall be completed by October 15 of each year of Project operation. The frequency of maintenance activities not required on an annual basis shall be specified in the Stormwater Control Plan. The Stormwater Control Plan shall demonstrate that with implementation and proper maintenance of the proposed stormwater control measures all NPDES post-construction stormwater requirements would be met.		
NOISE		
MM N-2(a). Provide Notification of Construction Vibration The construction contractors hall provide written notification at least three weeks prior to the start of any construction activities involving use of vibratory equipment (e.g., a sphalt construction and unpaved should construction) to all residential	During construction	CFL and RTC

MITIGATION MEASURE	Implementation Timing	Responsible Agency or Party	
units located within 50 feet of the construction area that will produce the vibration. The notice shall inform residents of the estimated start date and duration of daytime vibration-generating construction activities			
MM N-2(b). Limit Construction to Daytime Hours The construction contractor shall limit construction activities within 150 feet of a sensitive receptor (e.g., residence) to between the hours of 8:00 a.m. to 7:00 p.m. on weekdays and 9:00 a.m. to 4:00 p.m. on Saturday or Sunday.	During construction	CFL and RTC	
MM N-4. Implement Noise-Reducing Measures for Construction Equipment Used within 150 feet of Residences During construction, the construction contractor shall employ the following noise-reducing measures where use of construction equipment occurs within 150 feet of residences (considered a sensitive receptor) on Coast Road, east and west of Old Dairy Gulch, and south of Panther/Yellowbank Beach): (1) Use a coustical shelters around air compressors, generators, and any other stationary construction equipment; (2) properly muffle and maintain all construction equipment powered by internal combustion engines; (3) prohibit unnecessary idling of internal combustion engines; and (4) whenever feasible, use electrical power to run air compressors and similar power tools.	During construction	CFL and RTC	
TRANSPORATION/CIRCULATION			
MM T-1. Public Outreach for Bicycling and Walking Prior to operation of the North Coast Rail Trail, the RTCs hall publish informational materials, in print and/or on-line, that explain how pedestrians and bicyclists can access the trail from within the City of Santa Cruz, including from other segments of the MBSST Network and other existing paved trails. The RTC also shall coordinate with the City of Santa Cruz to install signage in a highly visible location on the MBSST that includes a map of paved bicycle and pedestrian access routes to the North Coast.	Pri or to public use	RTC	
MM T-3(a). Design Roadway Crossings to Minimize Safety Hazards CFL or its contractor's hall design trail crossings with public roadways to minimize potential safety hazards. This shall include the following: Caution signs shall be installed along vehicular roadways preceding each trail crossing to warn motorists of trail users Right-of-way priority shall be given to the facility with the higher volume of traffic, and indicated with a ppropriate stop sign or yield sign given to the crosstraffic Crossings with public roads shall be designed so that the approaching driver and bicyclist or pedestrian have a view of each other within the appropriate stopping sight distance suggested by AASHTO Guidelines. This sight distance shall be provided through a combination of measures such as minor vegetation trimming and/or removal, sidewalk/shoulder curb extensions, roadway realignment or narrowing, etc.	Prior to and during construction	CFL and RTC	
MM T-3(b). Install Agricultural Vehicle and Trail Warning Signs Informational signs shall be installed along the trail, preceding agricultural road crossings, warning trail users of the presence of agricultural vehicles. Informational signs shall also be installed on the roadways preceding the trail crossings and where agricultural access points intersect with adjacent roadways, warning operators about the presence of pedestrians and bicyclists.	Prior to public use	CFL and RTC	

MITIGATION MEASURE	Implementation Timing	Responsible Agency or Party
MM T-3(c). Install Pedestrian Signage at Davenport Lot: South	Pri or to public use	CFL and RTC
To minimize jaywalking behavior by new trail users and pedestrians leaving the Davenport Lot: South, informational signage shall be installed to direct pedestrians who desire to cross Highway 1 to the formalized pedestrian crossing of Highway 1 at Ocean Street, a djacent to the improved Davenport Lot: North.		

CHAPTER 4: Section 4(f) Properties

4.1 Section 4(f)

This section provides an evaluation of the project relative to Section 4(f) of the Department of Transportation Act of 1966 (49 U.S.C. 303) and its implementing regulations, jointly codified by FHWA and the Federal Transit Administration in March 2008 as a Final Rule at 23 C.F.R. Part 744

Section 4(f) states that it is the policy of the federal government "that special effort should be made to preserve the natural beauty of the countryside and public park and recreation lands, wildlife and waterfowl refuges, and historic sites" (49 USC 303). FHWA may not approve the use of a Section 4(f) property unless there is no feasible or prudent avoidance alternative and all possible planning to minimize harm has been included.

As defined in 23 CFR 774.17 and 774.15, where applicable and not excepted, the "use" of a protected Section 4(f) property can be classified as a direct use, a temporary occupancy, or a constructive use. In addition, a finding of *de minimis* impact can be made if the impact to a Section 4(f) property is determined to be minimal. These uses, including *de minimis* finding, are defined below.

- **Direct Use.** A direct use of a Section 4(f) property takes place when the land is permanently incorporated into a transportation facility.
- **Temporary Occupancy.** A temporary occupancy results in a use of a Section 4(f) property when there is a temporary impact to the Section 4(f) property that is considered adverse in terms of the preservationist purposes of the Section 4(f) statute.
- Constructive Use. Constructive use occurs when the transportation project does not incorporate land from a Section 4(f) property, but the project's proximity impacts are so severe that the protected activities, features, or attributes that qualify a resource for protection under Section 4(f) are substantially impaired. Substantial impairment occurs only when the protected activities, features, or attributes of the resource are substantially diminished.
- *De minimis*. A finding of *de minimis* impact may be made for historic sites when no historic property is affected by the project or the project will have "no adverse effect" on the historic property in question. For parks, recreation areas, and wildlife and waterfowl refuges, a finding of *de minimis* impact may be made when impacts will not adversely affect the activities, features, and attributes that qualify the resource for protection under Section 4(f). A *de minimis* impact finding may be made without the evaluation of avoidance alternatives typically required in a Section 4(f) evaluation.

4.2 Section 4(f) Properties

The study area used to identify Section 4(f) properties differed depending on the Section 4(f) property type. Recreational resources were identified using CA State Parks boundary and the County of Santa Cruz planning documents, while historic resources were identified using the RTC right-of-way, with wider areas to accommodate proposed localized improvements. No wildlife or waterfowl refuges are located within the Project corridor, and therefore were not considered. Table 4.1 lists 4(f) properties within the Project area and whether the Proposed Project would result in a "use" of the property.

Table 4.1 Section 4(f) Resources Located within the Project Area and Preliminary Section 4(f) **Impact Determinations**

Property	Official with Jurisdiction	Type of Resource	Anticipated Section 4(f) Impact	
Wilder Ranch State Park	California Department of State Parks	State Park	Enhancement/Exception 23 CFR 774.13(g)	
California Coastal Trail	California Department of State Parks	Recreational: Coastal bluff trail approximately 5.5 miles between Wilder Ranch and Davenport. There are approximately 26 access points to the coastal trail along the Project corridor.	Temporary occupancy/ Exception 23 CFR 774.13(d)	
Wilder Ranch Trails	California	Recreational: Old Cove	Temporary occupancy/	
Old Cove Landing Trail	Department of State Parks	Landing Trail is a coastal bluff trail approximately 1.5 miles long with two access locations along the Project corridor.	Exception 23 CFR 774.13(d)	
County Beaches	Santa Cruz	Recreational: Public	Temporary occupancy/	
Davenport Beach Bonny Doon Beach Panther/Yellowbank	County	beaches	Exception 23 CFR 774.13(d)	
Wilder Ranch State Park Beaches	California	Recreational: Public beaches	Temporary occupancy/	
Shark Fin Cove Laguna Creek Four Mile Three Mile Strawberry Sand Plant Beach Fern Grotto	Department of State Parks	beaches	Exception 23 CFR 774.13(d)	
Santa Cruz Branch Rail Road	Santa Cruz Co. RTC	Historic property	No Section 4(f)impact	
Town of Davenport	SHPO	Historic property	Anticipated de minimis	
Wilder Ranch Old Coast Road	California Department of State Parks	Historic property	No Section 4(f) impact	

Property	Official with Jurisdiction	Type of Resource	Anticipated Section 4(f) Impact
CA-SCR-56	SHPO	Historic site	No Section 4(f) impact
CA-SCR-58	SHPO	Historic site	No Section 4(f) impact

4.2.1 Wilder Ranch State Park

The 7.5-mile multi-use trail under the Proposed Project would be constructed predominantly on publicly-owned land, with the alignment within or adjacent to RTC-owned rail corridor and through land owned by the California Department of Parks and Recreation (State Parks), Wilder Ranch State Park, including the Coast Dairies property. Wilder Ranch State Park is rich in prehistoric, pre-modern, and agricultural history as well as providing several recreational resources that are adjacent to the rail corridor.

The Wilder Ranch State Park General Plan (California State Parks Department [State Parks] 1980) recognizes the potential of Wilder Ranch State Park, at the southern terminus of the Project, to help meet California's recreation demands. The plan establishes goals to provide recreational opportunities for day and overnight use, protect cultural and natural resources, and provide educational elements throughout the park for both cultural and natural resources. While preserving and enhancing natural resources, the plan also acknowledges the historical use of the site for agricultural purposes and plans for the retention of agricultural crop production in the park through management of lease holds to farmers. The plan establishes recreational provisions that include walking, hiking, mountain biking, and equestrian use interspersed with educational opportunities.

The proposed trail would extend predominantly through undeveloped open space and agricultural land. A portion of the proposed trail at the southern end of the project area would incorporate portions of a trail and roadway at Wilder Ranch that are used by the public and State Park staff. Overall, the Proposed Project would incorporate approximately 15.9 acres of State Park land for development of the trail.

Section 4(f) has various exceptions to the requirement for Section 4(f) approval (23 CFR 774.13). These exceptions include transportation enhancement projects and mitigation activities, where:

- The use of the Section 4(f) property is solely for the purpose of preserving or enhancing an activity, feature, or attribute that qualifies the property for Section 4(f) protection.
- The official(s) with jurisdiction over the Section 4(f) resource agrees in writing to paragraph (g)(1) of this section.

The proposed action would result in the conversion of existing open space and recreational lands to a multi-use trail within Wilder Ranch State Park. The purpose of the Proposed project is to provide a safe and sustainable trail for recreationists of all abilities. The multi-use trail will improve pedestrian and bicycle safety and improve the trail system linkage with other existing and future planned trails in the area. Therefore, it has been determined the Proposed Project qualifies for the Section 4(f) exception per 23 CFR 774.13(g).

Coordination with the official with jurisdiction over Wilder Ranch State Park is on-going and will be completed prior to issuance of the decision document.

Recreational Resources

The Proposed Project multi-use trail would extend 7.5 miles along the coastal side of Highway 1 crossing through open space and agricultural land. The proposed multi-use trail would provide access to areas that are regularly used by recreators to access additional trails located adjacent to agricultural lands and along the coastal bluffs, local beaches, and the coastline. Recreational resources are identified in Figure 4.1a and 4.1b.

4.2.2.1 Trails

The Proposed Project alignment is adjacent to approximately seven miles of coastal bluff trails, including the Ohlone Bluff Trail and the Old Cove Landing Trail, which are managed for recreational use by California Department of State Parks. There are approximately 26 access points to the coastal bluff trails along the Project corridor. The proposed multi-use trail would provide direct access to the coastal bluff trails.

During construction, access to portions of the coastal bluff trails may be restricted thus resulting in temporary closures of trails. However, recreational activities such as hiking, biking, and sight-seeing, that warrant protection under Section 4(f) would not be adversely affected because there are miles of trails that can continue to be accessed and used. Closures to portions of the bluff trails would be temporary only lasting while construction of the multi-use trail is taking place in that location. The restricted access would not last the duration of construction. For the majority of the construction, access restrictions to a portion of the coastal bluff trails would be less than 30 days. In areas where construction activity is more complex, for example when building slope stabilization features, access restrictions in those areas may extend up to 60 days. The distance between coastal bluff trail access points ranges from 295 feet to nearly 5,000 feet (the length between access points for the Ohlone Bluff Trail). Coastal bluff trails in other portions of the Project corridor where construction activity is not underway would be accessible, within a relatively short distance, so that visitors could continue to experience hiking, biking and scenic views. Therefore, the activities that warrant protection under Section 4(f) aren't anticipated to be adversely affected.

Recreational activities that warrant protection under Section 4(f) aren't adversely affected because there are many miles of trails that can still be accessed and used.

4.2.2.2 **Beaches**

Santa Cruz County beaches adjacent to the proposed multi-use trail include Davenport, Bonny Doon, and Panther/Yellowbank. The county beaches are managed under the North Coast Beaches Master Plan (Santa Cruz County 1990) for recreational uses. The beaches within Wilder Ranch State Park are managed for recreational purposes under the Wilder Ranch General Management Plan. These beaches include Shark Fin Cove, Laguna Creek, Four Mile, Three Mile, Strawberry, Sand Plant Beach and Fern Grotto. Wilder Beach is closed to the public as it is managed as a nature reserve. Since it is closed to the public it is not considered further in this evaluation.

Similar to the impacts to trails, access to beaches adjacent to the Project corridor may be temporarily restricted during construction. However, access would be permitted on weekends throughout the construction period, so that access is never restricted more than five days. With 10 beaches along the Project corridor, if any one is restricted, nine others would be available.

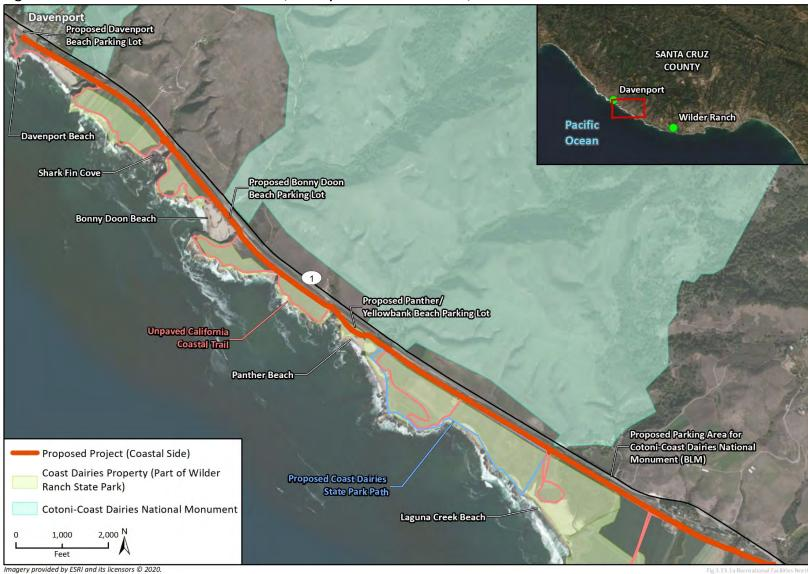
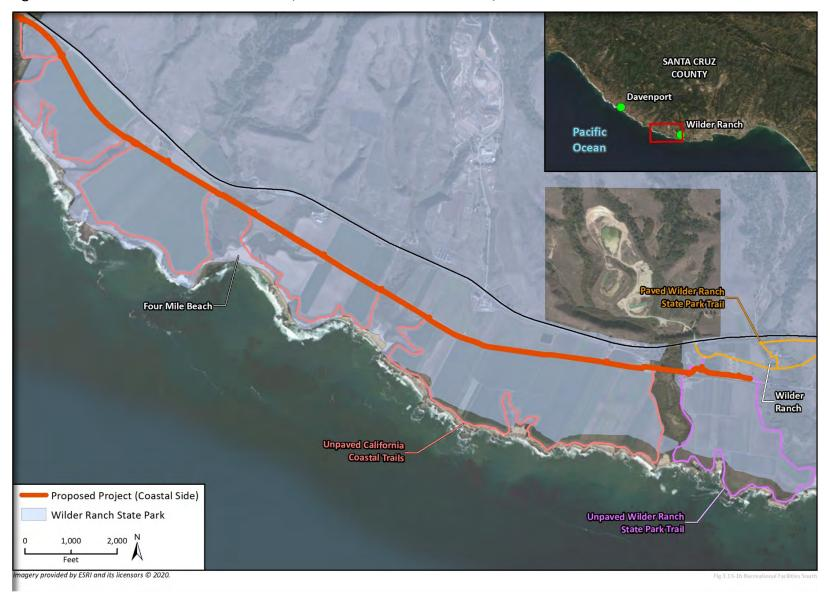


Figure 4-1a Recreational Facilities: North (Davenport to Scaroni Road)

Figure 4-1b Recreational Facilities: South (Scaroni Road to Wilder Ranch)



The maximum distance from a beach to the next nearest beach is 2.2 miles, in the case of Laguna Beach and Four Mile Beach. Therefore, given the continued access to beaches within a relatively short distance during construction, the activities that warrant protection under Section 4(f) aren't anticipated to be adversely affected.

There would be no long-term impacts to trail and beach recreation facilities

4.2.2.3 Temporary Access Conditions Being Met

23 CFR 774.13(d) states:

A temporary occupancy of land is so minimal that it does not constitute a use within the meaning of section 4(f) when the following conditions are satisfied:

(i) Duration must be temporary, i.e., less than the time needed for construction of the project, and there should be no change in ownership of the land;

The total timeline for construction of the Proposed Project would be approximately 12 months. The temporary impact to access to recreational trails is anticipated to be less than two months. The restriction to access to beaches would be no more than five days, as access to beaches would not be restricted during weekends.

(ii) Scope of the work must be minor, i.e., both the nature and the magnitude of the changes to the section 4(f) resource are minimal;

There would be no physical changes to the beaches adjacent to the Project corridor. Access locations to the coastal bluff trails would be altered by grading to allow a safe transition from the Proposed multi-use trail to the bluff trails. These transitional areas would be less than 50 feet wide constituting a minor change.

(iii) There are no anticipated permanent adverse physical impacts, nor will there be interference with the activities or purposes of the resource, on either a temporary or permanent basis;

No permanent adverse physical impacts will occur. No interference with the protected activities will occur on either a temporary or permanent basis. As stated above, there would be trails and beaches open for recreational activities throughout construction adjacent to the Project corridor, even if a portion of another trail or a beach is closed during construction.

(iv) The land being used must be fully restored, i.e., the resource must be returned to a condition which is at least as good as that which existed prior to the project; and

Beaches will not be physically impacted as a result of the Proposed Project. In areas where coastal bluff trails intersect with the Proposed multi-use trail, the bluff trail access will be graded to allow for a safe transition, leaving the access point in a better condition than currently exists.

(v) There must be documented agreement of the appropriate Federal, State, or local officials having jurisdiction over the resource regarding the above conditions.

Coordination is on-going with Santa Cruz County and California Department of State Parks to obtain their concurrence that there will not be an adverse use of the recreational trails and beaches under the Proposed Project. Coordination with the officials with jurisdiction will be completed prior to issuance of the decision document.

Therefore, the temporary use of the trails and beaches is exempt from further Section 4(f) evaluation.

4.2.3 Historic Resources

Historic sites were identified through a cultural resource survey and evaluated for significance in terms of eligibility for inclusion in the National Register of Historic Places (NRHP). The Project study area contains four historic properties that were recommended eligible for inclusion in the NRHP. Two sites include two prehistoric archeological sites (CA-SCR-56 and CA-SCR-58) that were recommended eligible because of what can be learned by data recovery. Section 4(f) only applies to archeological sites that are on or eligible for the NRHP and that warrant preservation in place. Section 4(f) does not apply if FHWA determines, after consultation with the SHPO and Native American tribes, that the archeological resource is important chiefly because of what can be learned by data recovery (even if it is agreed not to recover the resource) and has minimal value for preservation in place (FHWA 2012). Therefore, Section 4(f) would not apply to those sites.

The Davenport Branch Rail Line is recommended eligible for listing on the NRHP for its direct association with the Santa Cruz Portland Cement Company in Davenport and its embodiment of a unique construction method relating to its earthen trestle embankment. However, FHWA has made a preliminary determination that this property would not be adversely impacted with implementation of the Proposed Project. FHWA has established a regulatory provision that Section 4(f) approval is not required when a historic transportation facility is not adversely impacted (23 CFR 774.13(a)). Therefore Section 4(f) will not apply to this historic property.

The Wilder Ranch Old Coast Road is recommended eligible for listing on the NRHP for its association with early coastal transportation and agriculture. FHWA has made a preliminary determination that this historic property would not be adversely impacted as result of the Proposed Project. Similar to the Davenport Branch Rail Line discussion above, Section 4(f) approval is not required for this historic transportation feature.

The Town of Davenport was also recommended eligible for listing on the NRHP based on its association with the nearby Santa Cruz Portland Cement Company. This property is discussed further regarding the potential use of the property for the Proposed Project. For addition information on these historical properties see *Section 3.5, Cultural Resources*.

4.2.3.1 Use of Historic Resources

As described in *Section 3.5, Cultural Resources,* multi-use trail development would not diminish the integrity of the Town of Davenport property and there would be no change in the eligibility of this property for listing on the National Register of Historic Places (NRHP).

The recorded boundary of the Town of Davenport is intersected by the Project area. The Town of Davenport buildings and structures are located on the northeast (inland) side of Highway 1. As a result of the Proposed Project, a portion of the property within the Town of Davenport's historic resource boundary would be incorporated into the right-of-way for the Project. None of the buildings would be directly altered in any way as part of the Proposed Project. Improvements associated with the Proposed Project in the immediate vicinity of the town would be limited to one street crossing and parking lot improvements on the southwest (coastal) side of Highway 1. The Proposed Project would not alter the characteristics and

features that qualify the Town of Davenport for listing on the NRHP. Therefore, the Proposed Project would have no adverse impact to the Town of Davenport. FHWA anticipates making a *de minimis* determination for the Town of Davenport, pending ongoing SHPO consultation.

4.3 Avoidance, Minimization, and Mitigation Measures

The following measures have been incorporated into project design to reduce potential impacts to Section 4(f) properties:

- The area beyond the construction limits will not be disturbed.
- Temporarily disturbed areas will be restored to pre-existing conditions. Degraded areas
 impacted from construction-related activity will be replanted or reseeded with native plants
 from under guidance from California Department of State Parks biologists.
- Access to beaches will not be restricted during weekends.
- Access to trails will not be restricted longer than 30 days at a time.
- Install Historical Interpretive Exhibits Prior to Trail Use On-site interpretive exhibit with materials concerning the history and engineering features of the former Davenport Branch Line and its character-defining features will be developed. The exhibits will be installed at key locations along the trail to specifically highlight the importance of the Davenport Branch Line, including its earthen embankments and association with the Santa Cruz Portland Cement Company.

4.4 Agency Coordination

To apply an exemption under Section 4(f) of the Transportation Act of 1966 requires agency coordination with the officials having jurisdiction over the Section 4(f) property. This project has been developed in coordination with California State Parks and Santa Cruz County through scoping efforts, and project design and environmental compliance reviews. Coordination with these agencies is on-going and concurrence on FHWA's application of these exemptions will be obtained prior to issuance of the decision document. In addition, consultation with the SHPO per Section 106 of the National Historic Preservation Act will also include the notification of the intent to make a *de minimis* finding. Written concurrence from SHPO on the finding of no adverse effect to historic properties will also be obtained prior project implementation.

Section 4(f) Properties

CHAPTER 5: COMMENTS AND COORDINATION

Continuous coordination with the public and project stakeholders is essential to the development of a project and the associated environmental document. Early coordination with both project stakeholders and the public can aid in identifying project-related concerns and potential environmental impacts. This chapter summarizes the coordination efforts for the project.

5.1 Public Involvement Summary

The North Coast Rail Trail Project is part of the larger Coastal Rail Trail Monterey Bay Sanctuary Scenic Trail Network project. Following extensive public outreach for the entire trail corridor, the RTC prepared and adopted a Master Plan, which provides cost estimates, designs, and divides the trail network into 20 segments to be built as funding becomes available. Public scoping and outreach efforts for the entire trail corridor are summarized within the Master Plan (RTC 2016). The North Coast Rail Trail Project that is the basis of this EA is Segment 5 of the Master Plan trail network.

Scoping and Stakeholder Meetings

The RTC, in partnership with FHWA-CFLHD, has made a diligent effort to involve the interested and affected public the environmental compliance process for the North Coast Rail Trail project. FHWA-CFLHD and RTC began public scoping for this project in May 2016 with a press release and open house announcement published and posted on the SCCRTC website. The open house public meeting was held at the Veteran's Memorial Building in Santa Cruz, California on May 24, 2016. Over 80 people were in attendance. During the open house, the public was invited to ask questions and record comments on a large-scale map of the project area. These comments expressed a range of questions, concerns, and suggestions on the following topics:

- locations and management of bathrooms and trash collection,
- linkages and access points to other trails and adjacent public lands,
- farmer access point,
- railroad crossing points,
- bike racks,
- fencing along the tracks,
- impacts to natural resources, and
- turn lanes on Highway 1 at trail access points.

In addition, stakeholder meetings were conducted to hold focused discussions on the Proposed Project. RTC and FHWA-CFLHD met with the director of Wilder Ranch State Park and agricultural operators that lease or own property along the Proposed Project alignment. Concerns raised during that meeting were conflicts between trail use and agricultural operations, farmer's access to agricultural fields, and waste and trash management. A stakeholder meeting of business owners and private land owners along with the California Coastal Commission and Caltrans staff was held in Davenport, CA on December 6, 2016.

Stakeholders discussed various topics concerning the development of a multi-use trail including access points, potential conflicts among user groups, trail amenities, parking, and visitor safety.

NCRT EIR Public Meetings

In 2017 the RTC began the preparation of an Environmental Impact Report (EIR) regarding the Proposed Project in compliance with the California Environmental Quality Act (CEQA). As part of the CEQA process, the RTC conducted public scoping to solicit input on the potential topics to be addressed, range of project alternatives, and possible mitigation measures. The RTC held two public meetings in September 2017 in Davenport and Santa Cruz, California. During the scoping process, the RTC received written comments from nine agencies and 132 members of organizations and the public. The comments received are included in the North Coast Rail Trail EIR, *Appendix B* and a summary provided in *Chapter 1*, *Introduction* (RTC 2019).

The predominant comments received during scoping included the following:

- Evaluation of a "third" alternative (Farmers' Alternative) that would remove the rail and locate the
 trail along the same as the Alternative 1 (Trail Only) north of Scaroni Road, and would locate the trail
 along Highway 1 (instead of the rail corridor) south of Scaroni Road before returning to the rail
 corridor just north of Wilder Ranch
- Concerns about impacts on agricultural lands and conflicts with agricultural operation
- Concerns about retaining access to existing trails and farm roads
- Concerns about biological resources including listed species, wetlands, and Environmentally Sensitive Habitat Areas (ESHA) as defined by California Coastal Commission
- Concerns about inadequate parking, and safety across Highway 1

The Draft North Coast Rail Trail EIR (2018) addressed these concerns and an evaluation of alternatives in the EIR Chapter 5, *Alternatives*. The Draft EIR was circulated for a 45-day public review period from August 9 through September 24, 2018. The RTC also held public meetings on August 22 and 23, 2018. RTC revised the Draft EIR in response to the comments received and provided written responses addressing all significant environmental issues raised. The RTC published the Final EIR on February 7, 2019 and certified the Final EIR on March 7, 2019.

The public involvement that has been conducted for the NCRT EIR is incorporated by reference for this EA, which evaluates the EIR Preferred Alternative. The EA has focused on those issues and concerns that were raised throughout the public scoping and EIR public comment period as they relate to the Proposed Project Alternative.

5.2 Project Correspondence

Correspondence with various federal, state, and local agencies and organizations occurred throughout project development. Correspondence is categorized by subject below.

5.2.1 Cultural Resources

Cultural resources specialist from California State Parks were consulted prior to surveys within the Project study area, for identification of resources, and for preparation of the cultural resources report. Native American consultation was conducted by FHWA during the course of project development. FHWA-CFLHD is in the process of consulting with the SHPO regarding the area of potential effects, determinations of eligibility, and finding of adverse effects.

5.2.2 Biological Resources

Coordination with CA State Parks biologist began in 2016 with a request for technical assistance regarding sensitive species, general wildlife, and vegetation within the study area. FHWA-CFLHD has met on-site with the State Park biologist in June 2017, June 2018, and September 2019 to discuss potential impacts and mitigation opportunities within Wilder Ranch State Park. Coordination with the State Park biologist will continue throughout the project.

Consultation with USFWS began when an official species list was received through USFWS's Information for Planning and Consultation (IPaC) online system on April 15, 2016. The list of species was reviewed and verified again in November 2019. A representative from USFWS was in attendance at a field visit to the Project site in September 2019 to discuss potential impacts and mitigation measures to protect federal-listed species. In February 2020, FHWA-CFLHD initiated formal consultation with the agency (see Appendix 3x).

Consultation with NOAA NMFS began with a request for technical assistance in July 2016 regarding threatened and endangered species that may occur in the study area. A representative from NMFS was present at the September 2019 field visit to the Project site to review the Proposed Project and discuss potential impacts and consultation process. In February 2020, FHWA-CFLHD initiated informal consultation with the agency. NMFS requested additional information in February 2020 concerning culvert construction, which was then supplied by FHWA-CFLHD. On March 11, 2020, NOAA NMFS concurred with the finding that the project may affect, but is not likely to adversely affect federal-listed salmonid populations, designated critical habitats or EFH. Correspondence with NOAA NMFS is provided in Appendix F.

Discussion of species of special concern that may occur in the study area was initiated with CDFW during the CEQA EIR process. In September 2019, a representative of CDFW met with FHWA-CFLHD, RTC and other regulatory agencies for a field review of the Proposed Project. Coordination with CDFW is on-going.

5.2.3 Coastal Resources

The Proposed Project alignment occurs within the California Coastal Zone. California participates in the federal Coastal Zone Management Program established under the federal Coastal Zone Management Act (CZMA). This program encourages coastal states to develop and implement coastal zone management plans. California has developed a coastal zone management plan and enacted its own law, the California Coastal Act of 1976, to protect the coastline. The policies established by the California Coastal Act are similar to those for the CZMA; they include the protection and expansion of public access and recreation, the protection, enhancement and restoration of environmentally sensitive areas, protection of agricultural lands, and the protection of scenic beauty. The California Coastal Commission is responsible for implementation and oversight under the California Coastal Act.

Coordination with the California Coastal Commission was initiated in 2016 at the inception of the Project and has been on-going. The Commission staff have attended site visits and scoping and stakeholder meetings. They provided agency comment of the RTC North Coast Rail Trail EIR. And have been in discussion with FHWA-CFLHD and RTC regarding user access to the coast and sensitive coastal resources.

Analysis of the Proposed Project's consistency with the California Coastal Act will be based on the analysis of impacts in Chapter 3, *Environmental Consequences* of this EA and submitted to the California Coastal Commission for review following issuance of FHWA-CFLHD project decision.

5.2.4 Wetlands

Correspondence with the USACE was initiated on August 2016. Coordination and correspondence with the USACE will continue after completion of this EA to acquire the necessary CWA permits.

5.2.5 Section 4(f)

The Proposed Project would have impacts to resources identified as protected resources under Section 4(f) of the Department of Transportation Act of 1966 (49 U.S.C. 303). In order to apply an exemption under Section 4(f) requires agency coordination with the officials having jurisdiction over the Section 4(f) property. Coordination with California Department of State Parks and Santa Cruz County is on-going and concurrence on FHWA's application of exemptions to park and recreational resources will be obtained prior to issuance of the decision document. In addition, consultation with the SHPO per Section 106 of the National Historic Preservation Act will also include the notification of the intent to make a *de minimis* finding regarding historic properties under Section 4(f).

CHAPTER 6: LIST OF PREPARERS

This EA was prepared by the Federal Highway Administration's Central Federal Lands Highway Division (CFLHD) and is the lead agency under the National Environmental Policy Act (NEPA). The Santa Cruz County Regional Transportation Commission (RTC), was the lead agency for the preparation of the North Coast Rail Trail Environmental Impact Report (NCRT EIR 2019) under the California Environmental Quality Act (CEQA).

The Environmental Assessment incorporated by reference technical analyses and information contained in the NCRT EIR 2019. The EIR was prepared by RTC's consultant team, Rincon Consultants, Inc. (Rincon) and Harris & Associates (Harris) with support from Ecosystem West (ESW), Kimley-Horn (K-H), Pacific Crest Engineering (PCE), and RRM Design Group. Key individuals associated with the management and preparation of the EIR can be found in Chapter 6: List of Preparers and References of the 2019 NCRT EIR.

Central Federal Lands Highway Division

- Dustin Robbins, PE, Project Manager
- Wendy Longley, PE, Former Project Manager
- Steve Short, Lead Design Engineer
- Doug Smith, Former Lead Design Engineer
- Timberley Belish, Environmental Protection Specialist
- Thomas Parker, Environmental Protection Specialist
- Dominic Monarco, Geotechnical Engineer
- Megan Frye, Hydraulics Specialist
- Kelly Wade, Environmental Team Lead

Santa Cruz County Regional Transportation Commission

- Guy Preston, Executive Director
- George Dondero, Former Executive Director
- Luis Mendez, Deputy Director
- Grace Blakeslee, Transportation Planner
- Cory Caletti, Former Senior Transportation Planner/Rail Trail Program Manager

List of Preparers

CHAPTER 7: REFERENCES

References

Chapter 1.0 Purpose and Need

- Santa Cruz County Friends of the Rail & Trail (Rail and Trail). 2018. "Purpose and Mission." Friends of the Rail Trail. https://santacruztrail.org/railtrail/purpose-mission. Accessed May 10, 2018.
- Santa Cruz County Regional Transportation Commission (RTC). 2013. *Monterey Bay Sanctuary Scenic Trail Network Master Plan Final Environmental Impact Report*. Santa Cruz, CA. November 7, 2013.
- _____. 2014. Monterey Bay Sanctuary Scenic Trail Network Master Plan. Santa Cruz, CA. February 6, 2014.
- . 2019. North Coast Rail Trail Environmental Impact Report. Santa Cruz, CA. March 07, 2019.

Chapter 2.0 Alternatives

- California Department of Parks and Recreation (State Parks). 2018. "'Rules and Regulations' Briefed." Last updated 2018. <u>www.parks.ca.gov/?page_id=21300</u>). Accessed May 2018.
- Santa Cruz County Regional Transportation Commission (RTC). 2014. *Monterey Bay Sanctuary Scenic Trail Network Master Plan*. Santa Cruz, CA. February 6, 2014.

Chapter 3.0 Environmental Consequences

- Santa Cruz County Regional Transportation Commission (RTC). 2019. North Coast Rail Trail Environmental Impact Report. Santa Cruz, CA. March 07, 2019
 - Section 3.1 Resources with Negligible to No Impacts or Not Existing in the Project Area
- California Air Resources Board (CARB). 2019. *Area Designations for State Ambient Air Quality Standards*. Air Quality Planning Branch. July 2019.
- Santa Cruz County Regional Transportation Commission (RTC). 2014. *Monterey Bay Sanctuary Scenic Trail Network Master Plan*. Santa Cruz, CA. February 6, 2014.
- _____. 2019. North Coast Rail Trail Environmental Impact Report. Santa Cruz, CA. March 07, 2019
- Santa Cruz, County of. 1990. North Coast Beaches Unified Plan. Santa Cruz, CA. December 1990.
- _____. 1994. General Plan and Local Coastal Program for the County of Santa Cruz, California. Santa Cruz, CA. Effective December 19, 1994.
- United States Environmental Protection Agency (USEPA). 2020. *Nonattainment Areas for Criteria Pollutants* (Green Book). April 1, 2020. https://www.epa.gov/green-book.
 - Section 3.2 Aesthetics and Visual Resources
- Santa Cruz County Regional Transportation Commission (RTC). 2014. *Monterey Bay Sanctuary Scenic Trail (MBSST) Network Final Master Plan*. Santa Cruz, CA. February 6, 2014.
- _____. 2019. North Coast Rail Trail Environmental Impact Report. Santa Cruz, CA. March 07, 2019

 Section 3.3 Agricultural Resources
- California Department of Conservation (DOC). 2014. 2012-2014 Land Use Conversion, Table A-35. [tabular dataset]. Sacramento, CA.

- California Department of Pesticide Regulation (DPR). 2013. "Pest Management." California Environmental Protection Agency. Last modified 2013. http://www.cdpr.ca.gov/. Accessed August 2018.
- Dow AgroSciences. 2012. "Telone II Soil Fumigant." [specimen label]. Indianapolis, IN: Dow Chemical Corporation. Revised January 5, 2012.
- Jacobs Farm. 2018. "Jacobs Farm: Healthy Soils, Healthy Plants, Healthy People." http://www.jacobsfarm.com/. Accessed February 2018.
- National Pesticide Information Center. 2017. "Pesticide Drift." January 23, 2017. http://npic.orst.edu/reg/drift.html. Accessed November 2018.
- North Coast Farmers, represented by Siri Rodoni, letter to Cory Caletti, Senior Transportation Planner, Santa Cruz County Regional Transportation Commission, regarding Comments on Scope of Draft Environmental Impact Report North Coast Rail Trail Project. October 14, 2017.
- North Dakota State University. 2017. Air Temperature Inversions Causes, Characteristics and Potential Effects on Pesticide Drift. November 20, 2017. https://www.ag.ndsu.edu/publications/crops/air-temperature-inversions-causes-characteristics-and-potential-effects-on-pesticide-spraydrift#section-21. Accessed November 2018.
- Rodoni Farms. 2015. "Home." Rodoni Farms. https://rodonifarms.com/. Accessed February 2018.
- Santa Cruz County Agricultural Commissioner. 2013. Economic Contributions of Santa Cruz County Agriculture. Crop Report Plus Series. Santa Cruz, CA.
 2016. 2016 Crop Report. Santa Cruz, CA.
 2017a. Pesticide User Records, North Coast Area. November 2012 to November 2017.
 2017b. "Telone II Field Fumigation 2017 Permit Conditions." Santa Cruz, CA.
 Santa Cruz County Regional Transportation Commission (RTC). 2014. Monterey Bay Sanctuary Scenic Trail Network Master Plan. Santa Cruz, CA. February 6, 2014.
- _____. 2019. North Coast Rail Trail Environmental Impact Report. Santa Cruz, CA. March 07, 2019
- Spohrer, Chris. 2018. /// from Chris Spohrer, District Superintendent, California State Parks, to Cory Caletti, RTC, in response to RTC's request that State Parks review equestrian use of the trail and the Farmers' Alternative.
- Swanton Berry Farm. 2018. "Home." Swanton Berry Farm. http://www.swantonberryfarm.com/. Accessed February 2018.
- U.S. Environmental Protection Agency (USEPA). 2017. "Pesticide Volatilization." December 27, 2017. https://www.epa.gov/reducing-pesticide-drift/pesticide-volatilization. Accessed November 2018.
- U.S. Food and Drug Administration (FDA). 2017. "FSMA Final Rule on Produce Safety: Standards for Growing, Harvesting, Packing, and Holding of Produce for Human Consumption." Food Safety Modernization Act (FSMA). Washington, DC.

Section 3.4 Biological Resources

- CalFish. 2012. "Anadromous Fish Distribution." Coho Distribution Geospatial Data.

 https://www.calfish.org/ProgramsData/Species/AnadromousFishDistribution.aspx (accessed June 2018)
- California Department of Fish and Wildlife (CDFW). 2014. ///Check SFDB.
- California Department of Fish and Wildlife (CDFW) Natural Diversity Database (CNDDB). 2018. Special Animals List. Periodic publication. 66 pp. April 2018. https://nrm.dfg.ca.gov/FileHandler.ashx?DocumentID=109406&inline (accessed May 2018).
- California Native Plant Society (CNPS) Rare Plant Program. 2018. "Inventory of Rare and Endangered Plants of California (online edition, v8-030.39)." [tabular database]. http://www.rareplants.cnps.org (accessed May 2018).
- Eyester, Carleton. 2018. Avian Ecologist at Point Blue Conservation Science. Personal Communication via e-mail, regarding 2018 snowy plover nesting sites, with Inger Marie Laursen, Biologist, EcoSystems West Consulting Group. May 7, 2018.

 . 2020a. Biological Assessment [National Marine Fisheries Service (NMFS)]. Prepared for U.S.
- Department of Transportation, Federal Highway Administration. Central Federal Lands Highway Division. Lakewood, CO. November 2020.
- _____. 2020b. Biological Assessment [U.S. Fish and Wildlife Service (USFWS)]. Prepared for U.S. Department of Transportation, Federal Highway Administration. Central Federal Lands Highway Division. Lakewood, CO. November 2020.
- _____. 2020c. Biological Evaluation. Prepared for U.S. Department of Transportation, Federal Highway Administration. Central Federal Lands Highway Division. Lakewood, CO. December 2020.
- Heady, Paul. 2018. Bat Biologist, Central Coast Bat Research Group. Personal Communication via phone, regarding bats expected to occur in coast live oak forest on the north coast, with Erin McGinty, Biologist, EcoSystems West Consulting Group. April 12, 2018.
- Holland, R.F. 1986. Preliminary Descriptions of the Terrestrial Natural Communities of California. State of California, the Resource Agency, Department of Fish and Game. October 1986.
- National Oceanic and Atmospheric Administration (NOAA) National Marine Fisheries Service (NMFS) (= NOAA Fisheries). 1999. Designated Critical Habitat; Central California Coast and Southern Oregon/Northern California Coasts Coho Salmon, Final Rule and Correction. Federal Register. 50 CFR Part 226. May 5, 1999.
- ______. 2016b. Viability Assessment for Pacific Salmon and Steelhead Listed Under the Endangered Species Act: Southwest. Technical Memorandum. July 2016.
- Pacific Gas & Electric Company (PG&E). 2015. Nesting Bird Management Plan. Final Draft. August.
- Santa Cruz County Regional Transportation Commission (RTC). 2014. *Monterey Bay Sanctuary Scenic Trail Network Master Plan.* Santa Cruz, CA. February 6, 2014.
- . 2019. North Coast Rail Trail Environmental Impact Report. Santa Cruz, CA. March 07, 2019
- Sawyer, J. and T. Keeler-Wolf. 2009. A Manual of California Vegetation, Second Edition. California Native Plant Society, Sacramento, California.

- U.S. Fish and Wildlife Service (USFWS). 1985. Recovery Plan for the San Francisco Garter Snake (*Thamnophis sirtalis tetrataernia*), Portland, Oregon. USFWS.
 _____. 2002. Recovery Plan for the California red-legged frog (*Rana aurora draytonii*). U. S. Fish and Wildlife Service, Portland, Oregon. vii+173pp.
 _____. 2006. San Francisco Garter Snake (*Thamnophis sirtalis tetrataernia*) 5-year review: Summary and Evaluation, Sacramento, CA. USFWS.
 _____. 2010. Revised Designation of Critical Habitat for California Red-Legged Frog; Final Rule. Federal Register Vol. 75, No. 51 March 17, 2010. Viewed online at: http://frwebgate.access.gpo.gov/cgibin/getdoc.cgi?dbname=2010_register&docid=fr17mr10-23
 - Section 3.5 Cultural Resources
- Allen, R., Baxter, R. S., Curry, B.A., Hylkema, M. G., and Vastola, K. 2012. *Historical and Archaeological Studies at Wilder Ranch State Historic Park*. Confidential Cultural Resources Study on file with Wilder Ranch State Park.
- Federal Highway Administration (FHWA). 2017. *Monterey Bay Sanctuary Scenic Trail CA FLAP SCR T5 (1)*Santa Cruz County, California: Preliminary Draft Biological Evaluation. Prepared by Jacobs.

 December 2017.
- Geomatrix Consultants, Inc. 1997. *Preliminary Site Assessment Davenport and Santa Cruz Branch Lines, Santa Cruz and Monterey Counties, California*. Prepared for Santa Cruz County Regional Transportation Commission (RTC). Santa Cruz, CA. March 1997.
- Griggs, G. 2011. Santa Cruz Sentinel. Our Ocean Backyard: The Old Coast Road. January 1, 2011.
- Hunter, Chris. 2004. *Ocean Shore Railroad*. Charleston, SC, Chicago, IL, Portsmouth, NY, and San Francisco, CA: Arcadia Publishing. 8.
- Jefferson, G. T., Fierstine, H. L., Wesling, J. R., and Ku, T. L. 1992. "Pleistocene Terrestrial Vertebrates from near Point San Luis, and Other Localities in San Luis Obispo County, California." *Bulletin of the Southern California Academy of Sciences*. 91(1): 26-38.
- Jones, E. T. 2014. *Cultural Resources Assessment for the North Coast System Rehabilitation Phase 3 Coast Segment*. Confidential report on file with the City of Santa Cruz Water Department.
- Leachman, E. and M. Prybylski. 2017. Reconnaissance Level Historic Resources Survey Letter Report Lone Star (CEMEX) Restoration/Reuse Project in Santa Cruz, California. Final Technical Background Report. Prepared for Lisa Plowman, RRM Design, on behalf of Amec Foster Wheeler. Santa Barbara, CA. March 24, 2017.
- Lydon, S. 2018. "Are those Real or Fake? The Mysterious Ramparts on Santa Cruz County's North Coast." Sandy Lydon's Central Coast Secrets. [website] http://www.sandylydon.com/new-page-2/. Accessed May 2, 2018.
- McLeod, PhD, Samuel A. 2018. Vertebrate Paleontology Collections Manager, Natural History Museum, Los Angeles County. Letter in response to request for unpublished museum collections records to Heather Clifford, Associate Paleontologist/Geologist, Rincon Consultants, Inc. February 28, 2018.
- Robertson, DB. 1998. *Encyclopedia of Western Railroad History: California.* Caldwell, ID: Caxton Press. 113. (screen capture from Google books).



- GeoSearch. 2018. Radius Report: Target Property: North Coast Rail Trail, Santa Cruz County, California. Prepared for Rincon Consultants. Monterey, CA. February 27, 2018.
- Greene-Roesel, Ryan and Susanne Fogt. 2004. "Considering Contamination in a Rail-Trail Conversion." *Connections* (8:1) Winter 2004, 1-6.
- Rails-to-Trails Conservancy. 2004. *Understanding Environmental Contaminants Lessons Learned and Guidance to Keep Your Rail-Track Project on Track*. Washington, DC. September 24, 2004.

- Sanford, David. 2018. Deputy Agricultural Commissioner, County of Santa Cruz Department of Agriculture. Personal communication via email regarding pesticide use records and Telone II regulations with Megan Jones, Senior Program Manager, Rincon Consultants; Juan Hidalgo, Agricultural Commissioner, County of Santa Cruz Department of Agriculture; Cory Caletti, Senior Transportation Planner, RTC; Kate Giberson, Director, Harris & Associates; and Carolyn Neer, Planning Intern, Rincon Consultants. October 24, 2018.
- Santa Cruz County Agricultural Commissioner. 2017a. Pesticide User Records, North Coast Area. November 2012 to November 2017.
- . 2017b. "Telone II Field Fumigation 2017 Permit Conditions." Santa Cruz, CA.
- Santa Cruz County Regional Transportation Commission (RTC). 2019. 2019. North Coast Rail Trail Environmental Impact Report. Santa Cruz, CA. March 07, 2019
- Spohrer, Chris. 2018. /// from Chris Spohrer, District Superintendent, California State Parks, to Cory Caletti, RTC, in response to RTC's request that State Parks review equestrian use of the trail and the Farmers' Alternative.
- United States Environmental Protection Agency (USEPA). <u>2008. Health Effects Support Document.</u> <u>Washington, D.D. January 2008.</u>
- _____. 2013. Recognition and Management of Pesticide Poisonings: Sixth Edition: 2013: Chapter 7.
- _____. 2017a. "Learn About Asbestos." Available at: https://www.epa.gov/asbestos/learn-about-asbestos#asb
- _____. 2017b. "Summary of the Federal Insecticide, Fungicide, and Rodenticide Act." Last Modified: August 24, 2017.
 - Section 3.7 Hydrology and Water Quality
- Central Coast Regional Water Quality Control Board (CCRWQCB). 2017. Water Quality Control Plan for the Central Coast Basin, September 2017 Edition. California Environmental Protection Agency. Sacramento, CA. September 2017.
- California Geological Survey (CGS). 2002. California Geomorphic Provinces Note 36. Sacramento, CA.
- California Department of Water Resources (DWR). 2009. *California Water Plan Update 2009 Volume 3 Regional Reports, Central Coast Integrated Water Management*. Bulletin 160-09. <u>Sacramento, CA.</u>
- California State Water Resources Control Board (SWRCB). 2018. Final 2012 California Integrated Report (Clean Water Act Section 303(d) List/305(b) Report). Sacramento, CA. April 16, 2018.
- Regional Water Quality Control Board, Central Coast Region (CCRWQCB). 2019. Water Quality Control Plan for the Central Coast Basin, June 2019 Edition. Sacramento, CA.
 - Section 3.8 Paleontological Resources
- Brabb, E.E.. 1997. *Geologic map of Santa Cruz County, California*. [map]. Tabular and vector digital data prepared by S. Graham, C. Wentworth, D. Knifong, R. Gramer, and J. Blissenbach. 1:62,500. U.S. Geological Survey (USGS), Open-File Report OF-97-489.

- California Geologic Survey (CGS). 2002. *California Geomorphic Provinces*. Note 36. Sacramento, CA. 2002.
- Clark, J.C. 1981. "Stratigraphy, paleontology, and geology of the Central Santa Cruz Mountains, California Coast Ranges." U.S. Geological Survey Professional Paper 1168. Washington, DC. 1981.
- Natural Resources Conservation Service (NRCS). 2018. "Official Soil Series Descriptions, Santa Cruz County, California (CA087)." [screen capture of tabular dataset] United States Department of Agriculture. http://websoilsurvey.sc.egov.usda.gov/App/HomePage.htm. (accessed April 2018).
- Santa Cruz County and Santa Clara County Regional Transportation Commission. 2019. North Coast Rail Trail Environmental Impact Report. Santa Cruz, CA. March 07, 2019
- Society of Vertebrate Paleontology (SVP). 2010. Standard Procedures for the Assessment and Mitigation of Adverse Impacts to Paleontological Resources. Society of Vertebrate Paleontology Impact Mitigation Guidelines Revision Committee.
- Woodring, W. P., M. N. Bramlette, and Kew, W.S.W. 1946. *Geology and Paleontology of Palos Verdes Hills, California*. Geology Survey, Professional Paper 207. United States Department of the Interior. Washington, DC. 1946.
 - Section 3.9 Recreation
- Blom, Ben. 2017. Field Manager, Bureau of Land Management, Central Coast Field Office. Personal communication via letter in comment on Notice of Preparation of the Draft EIR for the North Coast Rail Trail Project, Cory Caletti, Senior Transportation Planner, SCCRTC, October 20, 2017.
- California State Parks and Recreation Department (State Parks). 1980. Wilder Ranch State Park General Plan. Sacramento, CA. May 9, 1980.
- Santa Cruz County and Santa Clara County Regional Transportation Commission (RTC). 2011. Santa Cruz County Bicycle Plan. Department of Public Works. Santa Cruz, CA. March 2011.
- Santa Cruz County Regional Transportation Commission (RTC). 2014. *Monterey Bay Sanctuary Scenic Trail Network Final Master Plan*. Santa Cruz, CA. February 6, 2014.
- . 2019. North Coast Rail Trail Environmental Impact Report. Santa Cruz, CA. March 07, 2019
- The Trust for Public Land. 2001. *Coast Dairies Long-Term Resources Protection and Access Plan.* Santa Cruz, CA. June, 2001.
 - Section 3.10 Transportation/Circulation
- Kimley-Horn. 2018. *North Coast Rail Trail EIR: Transportation Impact Analysis*. Prepared for Santa Cruz County Regional Transportation Commission. Santa Cruz, CA. March 2018.
- North Coast Farmers, represented by Siri Rodoni, letter to Cory Caletti, Senior Transportation Planner, Santa Cruz County Regional Transportation Commission, regarding Comments on Scope of Draft Environmental Impact Report North Coast Rail Trail Project. October 14, 2017.
- Santa Cruz, County of. 1994. *General Plan and Local Coastal Program for the County of Santa Cruz, California*. Santa Cruz, CA. Effective December 19, 1994.
- Santa Cruz County Regional Transportation Commission (RTC). 2019. North Coast Rail Trail Environmental Impact Report. Santa Cruz, CA. March 07, 2019

- Vo, Phong. 2018. Senior Transportation Engineer, Kimley-Horn and Associates, Inc. Personal communication via email regarding vehicle miles traveled and parking capacity with Jonathan Berlin, Senior Environmental Planner, Rincon Consultants, Inc. July 27, 2018.
 - Section 3.11 Wetlands and Other Waters of the U.S.
- Brinson, M.M. 1993. A hydrogeomorphic classification of wetlands. U.S. Army Corps of Engineers, Wetlands Research Program, Technical Report WRP-DE-4.
- Cowardin, L.M., V. Carter, F.C. Golet, and E.T. LaRoe. 1979. Classification of wetlands and deepwater habitats of the United States. U.S. Fish and Wildlife Service, Office of Biological Services Program. FWS/OBS-79/31.
- State Water Resources Control Board (SWRCB). 2018. Porter-Cologne Water Quality Control Act, Water Code Division 7 and Related Sections (As Amended and Including Statutes 2017). January 2018. 290 pp.
- Santa Cruz County Regional Transportation Commission (RTC). 2019. North Coast Rail Trail Environmental Impact Report. Santa Cruz, CA. March 07, 2019
- U.S. Army Corps of Engineers (USACE). 2010. Regional Supplement to the Corps of Engineers Wetland Delineation Manual: Western Mountains, Valleys, and Coast Region (Version 2.0). Eds. J. S. Wakeley, R. W. Lichvar, and C. V. Noble. ERDC/ELTR-10-3. Vicksburg, MS: U.S. Army Engineer Research and Development Center. May 2010.

Section 3.12 Cumulative Impacts

- Association of Monterey Bay Governments (AMBAG). 2014. 2035 Metropolitan Transportation Plan/Sustainable Communities Strategy. Monterey, CA. June 2014.
- Davenport County Sanitation District (DCSD). 2015. Davenport Recycled Water System Feasibility Study. Prepared by GHD. April 2015.
- Kimley-Horn 2018. *North Coast Rail Trail EIR Transportation Impact Analysis*. Prepared for the Santa Cruz County Regional Transportation Commission. Santa Cruz, CA. April 22, 2018.
- Santa Cruz, County of. 1994. Santa Cruz County General Plan and Local Coastal Program. Santa Cruz, CA. May 24, 1994.
- 2017a. Davenport Cement Plant Coastal Restoration and Reuse Plan, Community Workshop #2 [PowerPoint Presentation]. December 5, 2017.
 2017b. Davenport Cement Plant Final Technical Background Report. May 2017.
- Santa Cruz County Regional Transportation Commission (RTC). 2018. *Unified Corridor Investment Study* (UCS). Santa Cruz, CA.
- _____. 2019a. North Coast Rail Trail Environmental Impact Report. Santa Cruz, CA. March 07, 2019

Chapter 4.0 Section 4(f) Resources

- California State Parks and Recreation Department (State Parks). 1980. Wilder Ranch State Park General Plan. Sacramento, CA. May 9, 1980.
- Santa Cruz, County of. 1990. North Coast Beaches Unified Plan. Santa Cruz, CA. December 1990.

NORTH COAST RAIL TRAIL

CA FLAP SCR T5(1) SANTA CRUZ COUNTY, CA

ENVIRONMENTAL ASSESSMENT

Appendices



Prepared For:



U.S. Department of Transportation Federal Highway Administration Central Federal Lands Highway Division Lakewood, Colorado

October 23, 2020

APPENDIX A Plant Species Observed in the Study Area

Plant Species Observed in the Study Area

Latin Name	Common name	Family
Achillea millefolium	yarrow	Asteraceae
Agrostis lacuna-vernalis	vernal pool bentgrass	Poaceae
Ambrosia chamissonis	beach bur-sage	Asteraceae
Ammophila arenaria	European beachgrass	Poaceae
Apium graveolens	celery	Apiacea
Artemisia pycnocephala	coastal sagewort	Asteraceae
Avena fatua	oat grass	Poaceae
Baccharis pilularis	coyote brush	Asteraceae
Baccharis salicifolius	mulefat	Asteraceae
<i>Brassica</i> sp.	mustard	Brassicaceae
Briza major	rattlesnake grass	Poaceae
Briza minor	little rattlesnake grass	Poaceae
Bromus catharticus	rescuegrass	Poaceae
Bromus diandrus	ripgut brome	Poaceae
Carduus pycnocephalus	Italian thistle	Asteraceae
Castilleja sp.	paintbrush	Orobanchaceae
Clarkia sp.	clarkia	Onagraceae
Conium maculatum	poison hemlock	Apiacea
convulvulus arvensis	bindweed	Convolvulaceae
Conyza canadensis	horseweed	Asteraceae
Cortaderia jubata	Jubata grass	Poaceae
Delairea odorata	Cape ivy	Asteraceae
Distichlis spicata	saltgrass	Poaceae
Echium candicans	Pride of Madeira	Boraginaceae
elymus glaucus	blue wildrye	Poaceae
Epilobium sp.	willow herb	Onagraceae
Equisetum sp.	horsetail	Equisetaceae
Erigeron glaucus	seaside daisy	Asteraceae
Eriogonum latifolium	coast buckwheat	Polygonaceae
Eriophyllum staechadifolium	lizard tail	Asteraceae
Erodium sp.	storksbill	Geraniaceae
Eschscholzia californica	California poppy	Papaveraceae
Euphorbia sp.	spurge	Euphorbiaceae
Festuca bromoides	brome fescue	Poaceae
Festuca myuros	sixweeks grass	Poaceae
Festuca perennis	perennial wildrye	Poaceae
Foeniculum vulgare	fennel	Apiacea
gnaphalium sp.	cudweed	Asteraceae
Grindelia sp.	gumplant	Asteraceae
Helminthotheca echioides	bristley oxtongue	Asteraceae

Latin Name	Common name	Family
Heracleum maximum	cow parsnip	Apiacea
Hesperocyparis macrocarpa	Monterey cypress	Cupressaceae
Heteromeles arbutifolia	California toyon	Rosaceae
Hirschfeldia incana	short pod mustard	Brassicaceae
Holcus lanatus	velvet grass	Poaceae
Hordeum sp.	meadow barley	Poaceae
Hypochaeris radicata	rough cats ear	Asteraceae
Juncus sp.	rush	Juncaceae
Lactuca seriola	prickly lettuce	Asteraceae
Lemna sp.	duckweed	Araceae
Limonium sinuatum	sea-lavender	Plumbaginaceae
Lotus corniculatus	trefoil	Fabaceae
Lupinus arboreus	yellow bush lupine	Fabaceae
Lupinus sp.	lupine	Fabaceae
Lysimachia arvensis	scarlet pimpernell	Myrsinaceae
Lythrum salicaria	purple loosestrife	Lythraceae
Malva pseudolavatera	Cretan mallow	Malvaceae
Marah fabacea	wild cucumber	Cucurbitaceae
Matricaria discoidea	pineapple weed	Asteraceae
Medicago polymorpha	California burclover	Fabaceae
Mimulus aurantiacus var. aurantiacus	sticky monkey flower	Phrymaceae
Morella californica	Wax myrtle	Myricaceae
Oenanthe sarmentosa	water parseley	Apiacea
Oenothera sp.	prim rose	Onagraceae
Opuntia sp.	beavertail	Cactaceae
Osmorhiza sp.	sweet cicely	Apiaceae
Pinus sp.	pine	Pinaceae
Plantago coronopus	cut leaf plantain	Plantaginaceae
Plantago lanceolata	English plantain	Plantaginaceae
polypogon interruptus	ditch beard grass	Poaceae
Polypogon monspeliensis	annual beard grass	Poaceae
Pseudotsuga menziesii	Douglas-fir	Pinaceae
Pteridium aquilinum var. pubescens	bracken fern	Dennstaedtiaceae
Quercus agrifolia	Coast live oak	Fagaceae
Raphanus sativus	radish	Brassicaceae
Rosa californica	California rose	Rosaceae
Rubus armeniacus	Himalayan blackberry	Rosaceae
Rumex salicifolius	willow dock	Polygonaceae
Salix laevigata	red willow	Salicaceae
Salix lasiolepis	arroyo willow	Salicaceae
Sambucus racemosa var. racemosa	red elderberry	Adoxaceae
schoenoplectus sp.	bulrush	Cyperaceae

Latin Name	Common name	Family	
Scrophularia californica	California bee plant	Scrophulariaceae	
Sedum sp.	stonecrop	crassulaceae	
Senecio vulgaris	common groundsel	Asteraceae	
Spergularia sp.	sand spurrey	Caryophyllaceae	
Stachys ajugoides	hedge nettle	Lamiaceae	
Tetragonia tetragonoides	New Zealand spinach	Aizoaceae	
Toxicodendron diversilobum	poison oak	Anacardiaceae	
Tropaeolum majus	garden nasturtium	Tropaeolaceae	
Typha latifolia	cattail	Typhaceae	
Urtica dioica ssp. Gracilis	stinging nettle	Urticaceae	
Verbena sp.	vervain	Verbenaceae	
Vicia sativa	spring vetch	Fabaceae	
Zantedeschia aethiopica	callalily	Araceae	

APPENDIX B Habitats within the Study Area

Figure 1a - Study Area Habitat Types

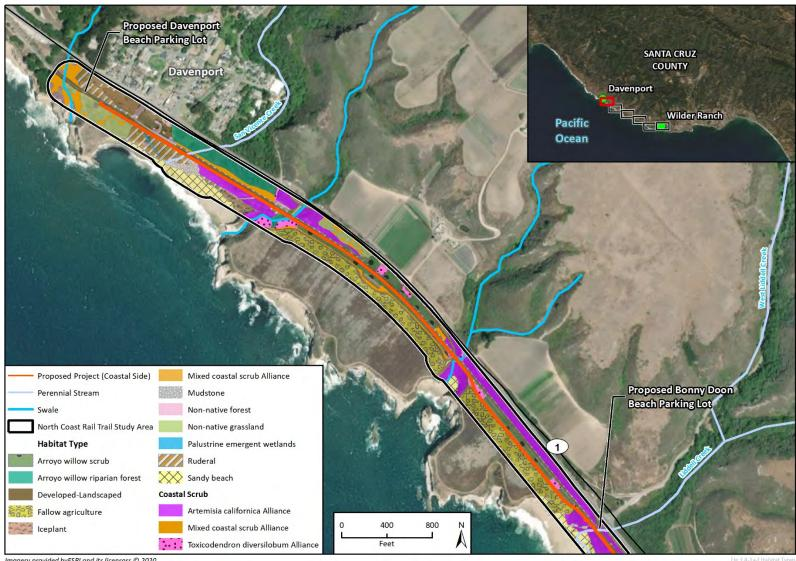
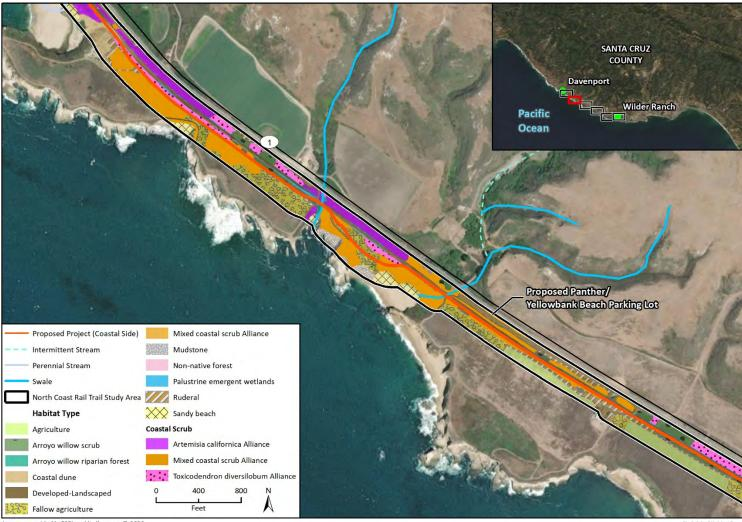


Figure 1b Study Area Habitat Types



g 3.4-1a-f Habitat Types

Figure 1c - Study Area Habitat Types

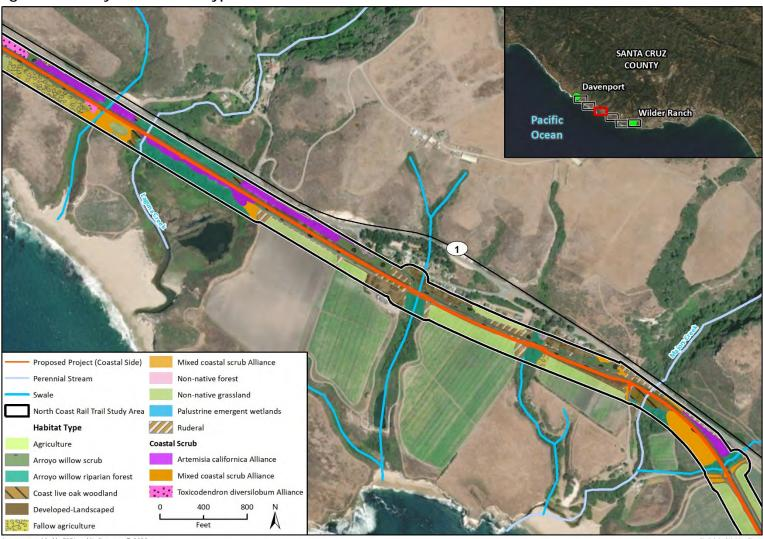


Figure 1d - Study Area Habitat Types

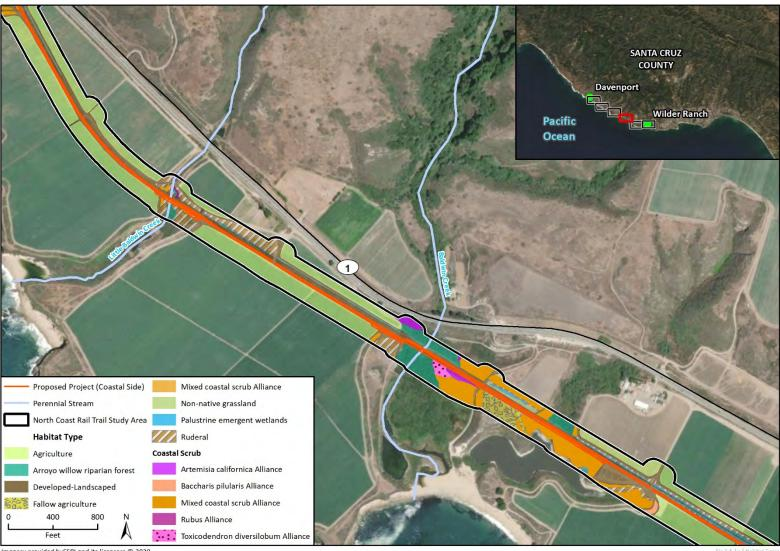
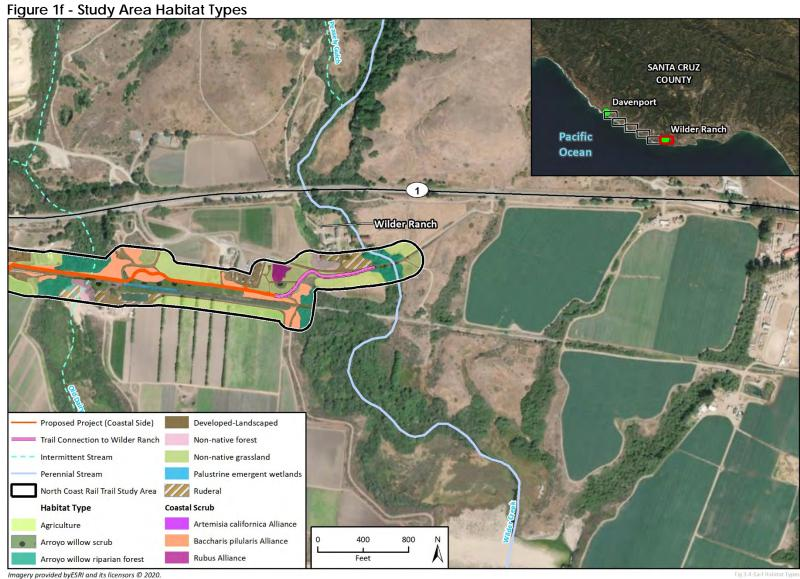


Figure 1e - Study Area Habitat Types





Additional data provided by EcoSystems West, 2018.

APPENDIX C Federal ESA Listed Species

Table 1 - Federal ESA Listed Species with Potential to Occur within the Action Area

Species Name	Status	Habitat/Range	Critical Habitat	Potential to be Affected by Proposed Project?
		Amphibians		
California red-legged frog <i>Rana</i> <i>draytonii</i>	Threate ned	Found at elevations up to 1,500 feet in Mediterranean climatic zones. Requires aquatic, riparian, and upland habitat areas for different life events. Breeds primarily in aquatic habitat deeper than 2 feet with shrubby riparian or emergent vegetation; specifically found in deep pools, backwaters in streams and creeks, ponds, marshes, sag ponds, dune ponds, and lagoons. ^{1,2} The species has been documented within the action area.	The entire action area is within critical habitat.	Yes. Suitable habitat is present and this species is known to occur within the action area.
California tiger salamander Ambystoma californiense	Threate ned	Primarily inhabits annual grasslands and open woodlands. It requires upland habitat that is occupied by small burrowing mammals that create underground burrow systems utilized by the salamanders throughout the year. Upland habitats surrounding known breeding pools are typically dominated by grassland, oak savanna, or oak woodland. Large areas of upland habitat, with multiple breeding ponds, are necessary for the species to persist. ³	Critical habitat is located approximately 22 miles northeast of the action area.	No. Suitable habitat may exist near the action area but records indicate the closest species occurrence is 18 miles southeast of the action area.
		Birds		
California least tern Sternula antillarum browni	Endang ered	Occurs in California on seacoasts, beaches, bays, estuaries, lagoons, lakes, and rivers. Nests in colonies on open, flat beaches or mudflats alongside lagoons, estuaries, or artificial islands made of dredge spoils. Colonies identified in San Francisco Bay. ⁴	Critical habitat has not been designated for the species.	No. Suitable habitat is not present. Suitable habitat exists near the action area but records indicate the closest species occurrence is 33 miles north of the action area.
Least bell's vireo Vireo bellii pusillus	Endang ered	Inhabits structurally diverse stands of shrubs and small trees (commonly early successional habitats) along rivers and streams. It is an obligate riparian species during the breeding season while it tends to occur in mesquite scrub vegetation arroyos and hedgerows along agricultural fields and rural residential areas in the winter. ⁵	Critical habitat is located in southern California and not in the vicinity of the action area.	No. Suitable habitat exists near the action area but records indicate the closest species occurrence is 31 miles east of the action area.

Species Name	Status	Habitat/Range	Critical Habitat	Potential to be Affected by Proposed Project?
Marbled murrelet Brachyramp hus marmoratus	Threate ned	Spend the majority of their lives on the ocean, but come inland to nest. They generally nest in old-growth forests, characterized by large trees, multiple canopy layers, and moderate to high canopy closure. Nests are typically located close to the ocean so the birds can fly to and from nest sites. ^{6,7}	A southern portion of the action area limits cross through approximately 1.4 miles of critical habitat (Unit CA-15).	No. Suitable habitat is not present along the action area. The proposed project would not impact any physical or biological features within the area designated as critical habitat. Therefore, the proposed project is anticipated to have no effect on critical habitat.
Southwester n willow flycatcher Empidonax traillii extimus	Endang ered	Breeds in areas from near sea level to approximately 8,500 feet in vegetation alongside rivers, streams, or other wetlands (riparian habitat). For nesting, the species requires dense riparian habitats with microclimatic conditions dictated by the local surroundings.8	Critical habitat is located in southern California and not in the vicinity of the action area.	No. While suitable habitat may exist near the project area, there are no records within 100 miles of the project area and the species is not known to breed north of Santa Barbara County.
Western snowy plover Charadrius alexandrines nivosus	Threate ned	Most commonly nests on coastal beaches, in sand pits, dune-backed beaches near creek and river mouths, and near salt pans and estuaries on flat, open areas with sparse to absent vegetation usually within 100 meters of water.9	The closest area of critical habitat is located within 2,000 feet of the southern end of the project.	No. While areas of suitable habitat are located along the beaches in the vicinity of the project area, none of these areas would be impacted by the project and are beyond the action area. The nearest occurrence, documented in 1987, is at Laguna Beach 0.25 mile west of the action area. The difference in elevation between the project and suitable habitat provides a barrier to potential project effects.
		Insects		
Ohlone tiger beetle Cicindela ohlone	Endang ered	Endemic to Santa Cruz County along coastal terraces with remnant patches of native grassland habitat. Associated with soil types characterized by shallow, pale, poorly drained clay or sandy clay soil. Typically found along trails or barren areas among low, sparse vegetation within the grassland habitat. ¹⁰	Critical habitat has not been designated for the species.	No. Species has been document approximately 1 mile from the action area. However, species unlikely to occur in project area as it mostly borders agricultural habitats considered unsuitable.
Zayante band-winged grasshopper Trimerotropi s infantilis	Endang ered	Sandy soils and open parklands. The species is known only from the Zayante sandhills of Santa Cruz County, California, where its distribution occurs within an area less than four square miles. Within this area, populations are concentrated between the communities of Mt. Hermon to the southwest, Scotts Valley to the East, and Quail Hollow County Park to the north. ¹¹	Critical habitat is located approximately 4 miles northeast of the action area.	No. Although suitable habitat is present in the vicinity of the action area, the project would not disturb the areas that the species is endemic to.

Species Name	Status	Habitat/Range	Critical Habitat	Potential to be Affected by Proposed Project?			
Name		Fish	Hasitat	by Troposcurroject:			
Tidewater Goby Eucyclogobi us newberryi	Endang ered	Tidewater gobies are adapted to habitats within coastal lagoons and the highest reaches of the brackish zone of larger estuaries, from San Diego County to Del Norte County. They are most commonly found in water less than 1 meter (3.3 feet) deep. ¹²	Critical habitat is present outside the action area, at the lagoons near the mouths of Laguna Creek and Baldwin Creek.	No. Although suitable habitat is present in the vicinity of the action area, no work would be done in areas of potential habitat or in perennial or intermittent creeks which may flow into potential habitat.			
CCC Coho Salmon, ESU Oncorhynch us kisutch	Endang ered	CCC coho salmon spend the first half of their life cycle rearing and feeding in streams and small freshwater tributaries. Spawning habitat includes small streams with stable gravel substrates. The remainder of their life cycle is spent foraging in estuarine and marine waters of the Pacific Ocean.	Yes. Critical habitat within the action area includes accessible reaches of all rivers (including estuarine areas and tributaries) between Punta Gorda and San Lorenzo River in California.	Yes. The species has been identified in San Vincent Creek.			
CCC Steelhead, DPS Oncorhynch us mykiss	Threate ned	CCC steelhead are found along the entire Pacific Coast. Deep low-velocity pools in streams are important wintering habitats. Spawning habitat consists of gravel substrates free of excessive silt.	Yes. Critical habitat within the action area includes San Vicente Creek, Liddell Creek, Laguna Creek, Majors Creek, and Baldwin Creek.	Yes. Species has been identified in San Vicente Creek, Liddell Creek, Laguna Creek, Majors Creek, and Baldwin Creek.			
		Reptiles					
San Francisco garter snake Thamnophis sirtalis tetrataenia	Endang ered	Most commonly occur in the vicinity of persistent water (mainly ponds, lakes, marshes, and sloughs), although they may also occur along temporary ponds and seasonal waterbodies. Areas with dense emergent vegetation adjacent to these waterbodies are preferred. ¹³	Critical habitat has not been designated for the species.	Yes. Suitable habitat may exist along project area in aquatic habitats. Records indicate the closest species occurrence is approximately 6 miles north of the northern end of the project area limits.			
	Plants						

Species Name	Status	Habitat/Range	Critical Habitat	Potential to be Affected by Proposed Project?
Ben Lomond spineflower Chorizanthe pungens var. hartwegiana	Endang ered	Found on sandy Zayante soils that are the basis for the Zayante sandhill communities in the Santa Cruz Mountains. The plant's entire distribution is within Santa Cruz County, and populations are located on private lands and within State and County parks. ¹⁴	Critical habitat has not been designated for the species.	No. Suitable habitat is not present in the project area. Known locations are east of the action area.
Ben Lomond wallflower Erysimum teretifolium	Endang ered	Known only from the sandhills of Santa Cruz County, and is distributed over an area approximately 9 miles from east to west and 5 miles from north to south. Within this area, most of the populations occur in an area between the communities of Ben Lomond, Mount Hermon, and Glenwood, while outliers are located in the Bonny Doon area (approximately 5 miles to the west) and one is located in Beulah Park (approximately 3 miles to the south). 15	Critical habitat has not been designated for the species.	No. Suitable habitat is not present. Closest recorded occurrences are 3 miles northeast and at higher elevations than the action area.
Marsh Sandwort Arenaria paludicola	Endang ered	Found in wetland areas with standing water or saturated acidic soils from sea level to 1,480 feet. Only two populations of the species are known to occur in the United States. 16	Critical habitat has not been designated for the species.	No. Species not known to occur in the vicinity of the action area.
Menzies' wallflower Erysimum menziesii	Endang ered	Known from at least 16 extant occurrences, distributed predominately in the nearshore dune community of four disjunct dune systems in northern and central California: Humboldt Bay in Humboldt County, Ten Mile River in Mendocino County, the Marina Dunes at Monterey Bay, and the Monterey Peninsula in Monterey County. ¹⁷	Critical habitat has not been designated for the species.	No . Suitable habitat is not present. Known locations are south of the action area.
Santa Cruz tarplant Holocarpha macradenia	Threate ned	Historically, habitat occurred on grasslands and prairies on coastal terraces in elevations below 330 feet, from Monterey County north to Contra Costa and Marin Counties. Soils are associated with coastal terrace prairies. ¹⁸	Critical habitat is located approximately 4 miles northeast of the action area.	No. Thirteen of the natural populations occur in Santa Cruz County. 15 While suitable habitat may be present in the vicinity of the action area, these areas would not be impacted.
Scotts Valley Polygonum Polygonum hickmanii	Endang ered	The species is a narrow endemic plant and restricted to Scotts Valley, Santa Cruz County, California. Grows on gently-sloping to nearly-level thin soil over outcrops of Santa Cruz mudstone and Purisima sandstone. The species occurs in populations at two sites approximately one mile apart at the northern end of Scotts Valley (the Polo Ranch, and north of Casa Way). ¹⁹	Critical habitat is located approximately 9 miles northeast of the action area.	No. The project would not impact areas where the species is known to occur.

Species Name	Status	Habitat/Range	Critical Habitat	Potential to be Affected by Proposed Project?
Scotts Valley spineflower Chorizanthe robusta var. hartwegii	Endang ered	The species is a narrow endemic plant restricted to Scotts Valley, Santa Cruz County, California. The variety grows in colonies in wildflower fields on patches of exposed bedrock overlain with a thin layer of soil. The geographic range comprises approximately 0.5 square mile. ²⁰	Critical habitat is located approximately 9 miles northeast of the action area.	No. The project would not impact areas where the species is known to occur.

References:

Marine fish and invertebrate species will be addressed in a separate National Marine Fisheries Services Biological Assessment, along with any marine mammals and reptiles. 1 (USFWS, 2002), 2 (USFWS, 2010b), 3 (USFWS, 2015) 4 (NatureServe, 2015). 5 (USFWS, 1998a), 6 (USFWS, 2004a), 7 (USFWS, 2011a), 8 (USFWS, 2014a) 9 (USFWS, 2007a), 10 (USFWS, 2009a), 11 (USFWS, 2009b), 12 (USFWS, 2005) 13 (USFWS, 1985), 14 (USFWS, 2012), 15 (USFWS, 2008a), 16 (USFWS, 1998b), 17 (USFWS, 2008b), 18 (USFWS, 2014b), 19 (USFWS, 2009c) 20 (USFWS, 2009d).

APPENDIX D California Red-legged Frog Habitat

Figure 1a - California Red-legged Frog Habitat

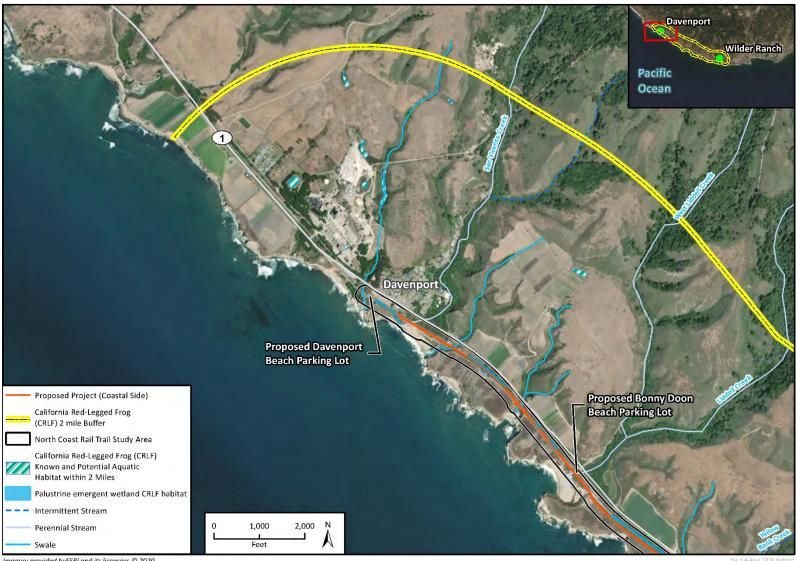


Figure 1b - California Red-legged Frog Habitat

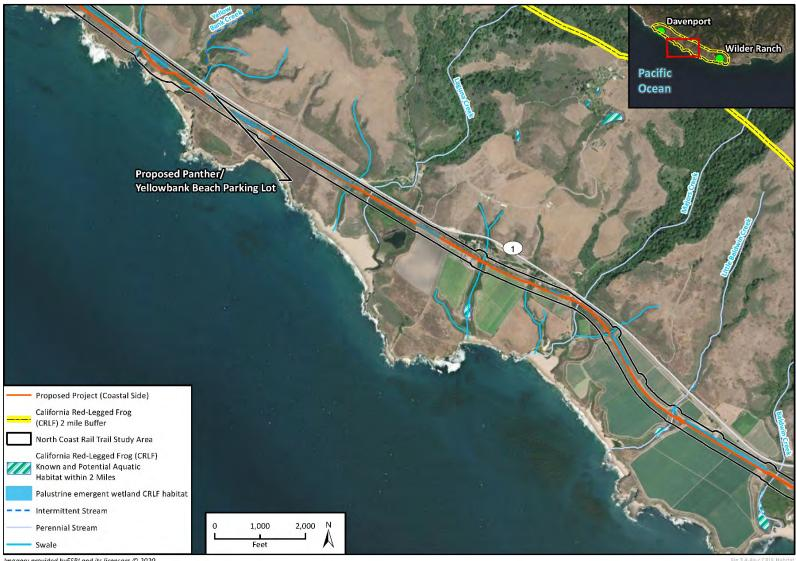


Figure 1c - California Red-legged Frog Habitat



APPENDIX E Special Status Species with Potential to Occur in Project Area

Table 1: Special Status Species with the Potential to Occur within the Project Area

Species Name	Status Federal ¹ / State ² / CDFW ³ / CNPS ⁴	General Habitat Association	Habitat Present/ Closest Occurrence to Project Area⁵	Potential Project Impacts	Finding
			Animals		====
American badger <i>Taxidea taxus</i>	-I-ISSC	Most abundant in drier open stages of most shrub, forest, and herbaceious habitats, with friable soils. Needs sufficient food, friable soils and open uncultivated ground. Preys on burrowing rodents.	Yes. Suitable habitat exists and the species has historically occurred near the project area. The closest recorded CNDDB occurrence is 3 miles east of the project area from 2004.	Yes. The proposed action may impact this species due to construction-related activities, including: increased presence of human activity, ground disturbance, as well as vibrational, visual and noise disturbances. However, these effects are anticipated to be minimal and would be short-term in nature. This species is not afforded any federal or state regulatory protection and will not be discussed elsewhere in this document.	ESA: N/A CESA: N/A CEQA: Less than significant effect.
American Peregrine Falcon Falco peregrinus anatum	-/-/FP	Coastal sage scrub communities including gray pine-oak woodland, chaparral, Pacific ponderosa pine forest, mountain meadow, riparian deciduous woodland, and mixed-conifer. Nesting occurs on cliff edges, tall trees, buildings, and other man-made structures.	Yes. Suitable habitat characteristics are present in the vicinity of the project area and the project area is located within the mapped year-long range for species. An active nest was identified on a cliff face adjacent to the project area during field surveys conducted by Jacobs on June 27, 2016. Species has also been documented in Majors Creek watershed (Santa Cruz County Regional Transportation Commission, 2014).	Yes. The proposed action may impact this species and disrupt foraging behaviors due to construction-related activities, including: increased presence of human activity, as well as vibrational, visual, and noise disturbances. However, these effects are anticipated to be minimal and would be short-term in nature. This species is evaluated further in this document.	ESA: N/A CESA: May affect but the project is not anticipated to result in any take of this species. CEQA: Less than significant effect with mitigation measures.
Bald Eagle Haliaeetus leucocephalus	-/SE/FP	Seacoasts, rivers, large lakes, and other large areas of open water. Nest, perch, and roost primarily in old-growth and mature stands of conifers or hardwoods.	No. The project area is located with the overall range for the species; however, CNDDB records don't indicate any occurrences in the project vicinity. The closest CNDDB recorded occurrence is approximately 50 miles to the northwest.	No. The proposed action is not anticipated to affect the species through noise and visual disturbances because it is unlikely the species would be present during project activities.	ESA: N/A CESA: No effect. CEQA: No effect.

Species Name	Status Federal ¹ / State ² / CDFW ³ / CNPS ⁴	General Habitat Association	Habitat Present/ Closest Occurrence to Project Area ⁵	Potential Project Impacts	Finding
Bank Swallow Riparia riparia	-/ST/-	Colonial nester. Nests primarily in riparian and other lowland habitats west of the desert. Requires vertical banks/cliffs with fine-textured/sandy soils near streams, rivers, lakes, ocean to dig nesting hole.	Yes. Suitable habitat exists and the species has historically occurred near the project area. The closest recorded CNDDB occurrence is 3 miles east of the southern end of project area.	Yes. The proposed action may impact this species and disrupt foraging behaviors due to construction-related activities, including: increased presence of human activity, as well as vibrational, visual, and noise disturbances. However, these effects are anticipated to be minimal and would be short-term in nature. This species is evaluated further in this document.	ESA: N/A CESA: May affect but the project is not anticipated to result in any take of this species. CEQA: Less than significant effect with mitigation measures.
Black Swift Cypseloides niger	-I-/SSC	Breeds in small colonies on cliffs behind or adjacent to waterfalls in deep canyons and sea-bluffs above the surf; forages widely. Coastal belt of Santa Cruz and Monterey Counties; central and southern Sierra Nevada; San Bernardino & San Jacinto Mountains.	Yes. Suitable habitat exists and the species has historically occurred near the project area. There are numerous recorded occurrences west of the project area along the seaside cliffs.	Yes. The proposed action may impact this species and disrupt foraging behaviors due to construction-related activities, including: increased presence of human activity, as well as vibrational, visual, and noise disturbances. However, these effects are anticipated to be minimal and would be short-term in nature. This species is not afforded any federal or state regulatory protection and will not be discussed elsewhere in this document.	ESA: N/A CESA: N/A CEQA: Less than significant effect.
Burrowing Owl Athene cunicularia	-/-/SSC	Occur in open, dry annual or perennial grasslands, deserts and scrublands characterized by low-growing vegetation. Dependent upon burrowing mammals.	Yes. Suitable habitat exists and the species has occurred near the project area. The closest CNDDB documented sighting is from 2008 at Wilder Ranch State Park.	Yes. The proposed action may impact this species and disrupt foraging behaviors due to construction-related activities, including: increased presence of human activity, as well as vibrational, visual, and noise disturbances. However, these effects are anticipated to be minimal and would be short-term in nature. This species is not afforded any federal or state regulatory protection and will not be discussed elsewhere in this document.	ESA: N/A CESA: N/A CEQA: Less than significant effect.

Species Name	Status Federal ¹ / State ² / CDFW ³ / CNPS ⁴	General Habitat Association	Habitat Present/ Closest Occurrence to Project Area ⁵	Potential Project Impacts	Finding
California Black Rail Laterallus mamaicensis conturniculus	-/ST/FP	Inhabits freshwater marshes, wet meadows, and shallow margins of saltwater marshes bordering larger bays. Needs water depth of 1 inch that does not fluctuate during the year and dense vegetation for nesting habitat.	No. Suitable habitat exists in the vicinity of the project although not within the project limits. The closest recorded CNDDB occurrence is approximately 7 miles north at Waddell Creek Lagoon from 1998.	No. The proposed action is not anticipated to affect the species through noise and visual disturbances because it is unlikely the species would be present during project activities.	ESA: N/A CESA: No effect. CEQA: No effect.
California red- legged frog Rana draytonii	FT/-/SSC	Found at elevations up to 1,500 feet in Mediterranean climatic zones. Requires aquatic, riparian, and upland habitat areas for different life events. Breeds primarily in aquatic habitat deeper than 2 feet with shrubby riparian or emergent vegetation; found in deep pools, backwaters in streams and creeks, ponds, marshes, sag ponds, dune ponds, and lagoons.	Yes. Suitable habitat is present and this species has been observed along the project area in wetlands adjacent to the existing rail corridor.	Yes. The proposed action may impact this species due to construction-related activities, including: erosion and sediment releases, increased presence of human activity, as well as vibrational, visual and noise disturbances. However, these effects are anticipated to be minimal and would be short-term in nature. This species is not afforded any state regulatory protection and will not be discussed elsewhere in this document. This species was analyzed further in the BA that was prepared for the USFWS.	ESA: May affect, is likely to adversely affect. CESA: N/A CEQA: Less than significant effect with mitigation measures.
Coho salmon – Central California Coast ESU Oncorhynchus kisutch	FE/SE/-	Require beds of loose, silt-free, coarse gravel for spawning. Also need cover, cool water & sufficient dissolved oxygen.	Yes. According to CalFish distribution data, CCC coho salmon have been documented in San Vincente Creek and Laguna Creek, both of which bisect the project area.	Yes. The proposed action may impact this species due to construction-related activities, including: erosion and sediment releases. However, erosion and sediment control measures will be put in place to minimize effects to downstream water bodies.	ESA: May affect, but is not likely to adversely affect. CESA: May affect but the project is not anticipated to result in any take of this species. CEQA: Less than significant effect with mitigation measures.

Species Name	Status Federal ¹ / State ² / CDFW ³ / CNPS ⁴	General Habitat Association	Habitat Present/ Closest Occurrence to Project Area ⁵	Potential Project Impacts	Finding
Cooper's Hawk Accipiter cooperii	-/-/WL	Variety of forest types and stand- structures. Prefers dense forest, large trees, and high canopy closures.	Yes. Suitable habitat exists and the species has occurred near the project area. The closest recorded CNDDB occurrence is 6 miles northeast of the project area from 1996.	Yes. The proposed action may impact this species and disrupt foraging behaviors due to construction-related activities, including: increased presence of human activity, as well as vibrational, visual, and noise disturbances. However, these effects are anticipated to be minimal and would be short-term in nature. This species is not afforded any federal or state regulatory protection and will not be discussed elsewhere in this document.	ESA: N/A CESA: N/A CEQA: Less than significant effect with mitigation measures.
Golden Eagle Aquila chrysaetos	-/-/FP;WL	Rolling foothills, mountain areas, sage-juniper flats, and desert. Cliff-walled canyons provide nesting habitat in most parts of range; also, large trees in open areas.	Yes. The project area is located with the overall range for the species. While nesting habitat is limited along the project area, the species may forage in the area. The closest CNDDB occurrence is a nest, observed active in 1989, approximately 22 miles northeast of the project.	Yes. The proposed action may impact this species and disrupt foraging behaviors due to construction-related activities, including: increased presence of human activity, as well as vibrational, visual, and noise disturbances. However, these effects are anticipated to be minimal and would be short-term in nature. This species is evaluated further in this document.	ESA: N/A CESA: May affect but the project is not anticipated to result in any take of this species. CEQA: Less than significant effect with mitigation measures.
Foothill yellow-legged frog <i>Rana boylii</i>	-I-/SSC	Partly-shaded, shallow streams and riffles with a rocky substrate in a variety of habitats. Sometimes found in isolated pools, vegetated backwaters, and deep, shaded, spring-feed pools. Cobble-sized substrate for egg-laying. From sea level to 6,370 feet.	Yes. Potential habitat for this species may exist along the drainages that cross the project area and the project is within the range for the species. The closest CNDDB occurrence is approximately 7 miles east along Soquel Creek where numerous observations have been made between 1992 and 2008.	Yes. The proposed action may impact this species due to construction-related activities, including: erosion and sediment releases, increased presence of human activity, as well as vibrational, visual and noise disturbances. However, these effects are anticipated to be minimal and would be short-term in nature. This species is not afforded any federal or state regulatory protection and will not be discussed elsewhere in this document.	ESA: N/A CESA: N/A CEQA: Less than significant effect with mitigation measures.

Species Name	Status Federal ¹ / State ² / CDFW ³ / CNPS ⁴	General Habitat Association	Habitat Present/ Closest Occurrence to Project Area ⁵	Potential Project Impacts	Finding
Marbled murrelet Brachyramph us marmoratus	FT/SE/-	Spends the majority of their lives on the ocean, but come inland to nest. Generally nests in old-growth forests characterized by large trees, multiple canopy layers, and moderate to high canopy closure. Nests are typically located close to the ocean so the birds can fly to and from nest sites.	No. Suitable habitat is not present. The closest CNDDB occurrence was a nest at Big Basin Redwoods State Park, located approximately 11 miles north of the project area. However, this observation is from 1974.	No. There is no nesting habitat along the project area. This species may occur in offshore areas and in the redwood forest in the region; however, project activities are not anticipated to impact the species.	ESA: No effect. CESA: No effect. CEQA: No effect.
Monterey dusky-footed woodrat Neotoma macrotis luciana	-I-/SSC	Common to abundant in forest habitats of moderate canopy and moderate to dense understory; can be abundant in chaparral habitats.	Yes. Suitable habitat is present along the project area in forested and riparian areas. This species was observed within valley foothill riparian habitat within Wilder Ranch State Park (Santa Cruz County Regional Transportation Commission, 2014).	Yes. The proposed action may impact this species due to construction-related activities, including: erosion and sediment releases, increased presence of human activity, as well as vibrational, visual and noise disturbances. However, these effects are anticipated to be minimal and would be short-term in nature. This species is not afforded any federal or state regulatory protection and will not be discussed elsewhere in this document.	ESA: N/A CESA: N/A CEQA: Less than significant effect.
Osprey Pandion haliaetus	-/-/WL	Ocean shore, bays, fresh-water lakes, and larger streams. Large nests built in tree-tops within 15 miles of good fish-producing body of water.	Yes. Suitable habitat exists near the project area and the species may occur. The closest CNDDB occurrence is a nest located approximately 9 miles northeast from the project area.	Yes. The proposed action may impact this species due to construction-related activities, including: erosion and sediment releases, increased presence of human activity, as well as vibrational, visual and noise disturbances. However, these effects are anticipated to be minimal and would be short-term in nature. This species is not afforded any federal or state regulatory protection and will not be discussed elsewhere in this document.	ESA: N/A CESA: N/A CEQA: Less than significant effect with mitigation measures.

Species Name	Status Federal ¹ / State ² / CDFW ³ / CNPS ⁴	General Habitat Association	Habitat Present/ Closest Occurrence to Project Area ⁵	Potential Project Impacts	Finding
Saltmarsh common yellowthroat Geothlypis trichas sinuosa	-/-/SSC	San Francisco Bay region, in fresh and salt water marshes. Requires thick, continuous cover down to water surface for foraging; tall grasses, tule patches, willows for nesting.	Yes. Suitable habitat exists and the species is known to occur in the project vicinity. The closest CNDDB occurrence from 1988 is located approximately 3 miles north of the northern end of the project area.	Yes. The proposed action may impact this species and disrupt foraging behaviors due to construction-related activities, including: increased presence of human activity, as well as vibrational, visual, and noise disturbances. However, these effects are anticipated to be minimal and would be short-term in nature. This species is not afforded any federal or state regulatory protection and will not be discussed elsewhere in this document.	ESA: N/A CESA: N/A CEQA: Less than significant effect with mitigation measures.
San Francisco garter snake Thamnophis sirtalis tetrataenia	FE/SE/-	Vicinity of freshwater marshes, ponds and slow-moving streams in San Mateo County & extreme northern Santa Cruz County.	Yes. Suitable habitat may exist along project area in aquatic habitats. Records indicate the closest species occurrence is approximately 6 miles north of the project area and near Año Nuevo Point.	Yes. The proposed action may impact this species due to construction-related activities, including: erosion and sediment releases, increased presence of human activity, as well as vibrational, visual and noise disturbances. However, these effects are anticipated to be minimal and would be short-term in nature. This species is evaluated further in this document.	ESA: May affect, but is not likely to adversely affect. CESA: May affect but the project is not anticipated to result in any take of this species. CEQA: Less than significant effect with mitigation measures.
Santa Cruz long-toed salamander Ambystoma macrodactyl um croceum	FE/SE/FP	Wet meadows near sea level in a few restricted locales in Santa Cruz and Monterey counties. Aquatic larvae prefer shallow water, using clumps of vegetation or debris for cover. Adults utilize mammal burrows.	No. Species occurs in a few specific locations which are not located along the project area. There are numerous CNDDB occurrences within the County; however, they are greater than 11 miles from the southern end of project area.	No. Suitable habitat is not present within the project area.	ESA: No effect. CESA: N/A CEQA: No effect.

Species Name	Status Federal ¹ / State ² / CDFW ³ / CNPS ⁴	General Habitat Association	Habitat Present/ Closest Occurrence to Project Area ⁵	Potential Project Impacts	Finding
Tidewater goby Eucyclogobiu s newberryi	FE/-/SSC	Inhabits brackish waters less than 3 feet deep of major stream drainages along the California coast. Breeds in lagoons near ocean waters in coarse, unconsolidated sandy areas. Rarely found upstream in freshwater and downstream in saline waters.	No. Suitable habitat is not present within the project area limits, and connectivity between habitat and the project area does not exist. According to the CNDDB, the species has been documented in Laguna Creek and Baldwin Creek.	No. Although suitable habitat is present in the vicinity of the project area, no work would be done in areas of potential habitat or in perennial or intermittent creeks which may flow into potential habitat.	ESA: No effect. CESA: N/A CEQA: No effect
Townsend's big-eared bat Corynorhinus townsendii	-/CT/SSC	Coniferous forests, mixed meso- phytic forests, deserts, native prairies, riparian communities, active agricultural areas, and coastal habitat types. Caves, mines, and structures with suitable microclimates.	Yes. Suitable habitat for the species occurs in the project vicinity and the project is located within the species range. The nearest recorded occurrence is approximately 9 miles north of the northern end of the project area.	Yes. Though hibernacula and roosting habitat may occur near the project area, no aspects of this project would affect these habitats. The proposed action may impact this species due to construction-related activities including noise, vibration, and visual disturbances; however, they are anticipated to be minimal and short-term in nature. This species is evaluated further in this document.	ESA: N/A CESA: May affect but the project is not anticipated to result in any take of this species. CEQA: Less than significant effect with mitigation measures.
Tricolored Blackbird Agelaius tricolor	-/SC/SSC	Breeds in open waters with protected nesting substrates such as willows and cattails. Winters in areas with grasslands, agricultural fields, dairy farms, and feed lots.	Yes. Suitable habitat exists and the species is known to occur near the project area. There are three CNDDB recorded occurrences within 3 miles of the project area.	Yes. The proposed action may impact this species and disrupt foraging behaviors due to construction-related activities, including: increased presence of human activity, as well as vibrational, visual, and noise disturbances. However, these effects are anticipated to be minimal and would be short-term in nature. This species is evaluated further in this document.	ESA: N/A CESA: May affect but the project is not anticipated to result in any take of this species. CEQA: Less than significant effect with mitigation measures.

Species Name	Status Federal ¹ / State ² / CDFW ³ / CNPS ⁴	General Habitat Association	Habitat Present/ Closest Occurrence to Project Area ⁵	Potential Project Impacts	Finding
Western pond turtle Emys (Actinemys) marmorata	-I-/SSC	Associated with ponds, lakes, rivers, streams, creeks, marshes, irrigation ditches with abundant vegetation, rocky or muddy bottoms, in woodland, forest, and grassland. Logs, rocks, cattail mats, exposed banks. 0 - 5,900 feet.	Yes. The project is within the mapped range for this species and potentially suitable habitat for this species occurs within the vicinity of the project area in drainages and lagoons. The closest recorded occurrence is approximately 1.5 miles southeast of the project area.	Yes. The proposed action may impact this species due to construction-related activities, including: erosion and sediment releases, increased presence of human activity, as well as vibrational, visual and noise disturbances. However, these effects are anticipated to be minimal and would be short-term in nature. This species is not afforded any federal or state regulatory protection and will not be discussed elsewhere in this document.	ESA: N/A CESA: N/A CEQA: Less than significant effect.
Western Snowy Plover Charadrius alexandrines nivosus	FT/-/SSC	Most commonly nests on coastal beaches, in sand pits, on dune-backed beaches near creek and river mouths, and near salt pans and estuaries on flat, open areas with sparse to absent vegetation usually within 100 meters of water.	No. Suitable nesting habitat exists in the vicinity of project area. However, project activities are not anticipated to affect individuals or habitat.	No. While known areas of breeding and nesting habitat are located in the vicinity of the project area, these areas are sufficiently located far enough away. Additionally, the difference in elevation between the project and suitable habitat provides a barrier to potential project effects so that project activities are not anticipated to impact the species.	ESA: No effect. CESA: No effect. CEQA: No effect.
White-tailed Kite Elanus leucurus	-/-/FP	Coastal valleys and valley lowlands. Rarely found away from agricultural lands. Forages in open grasslands, meadows, farmlands, and emergent wetlands.	Yes. Suitable habitat exists and the species has been observed along the project area (Santa Cruz County Regional Transportation Commission, 2014). The closest recorded occurrence is a nest observed active in 2004, approximately 3 miles northeast of the project area.	Yes. The proposed action may impact this species and disrupt foraging behaviors due to construction-related activities, including: increased presence of human activity, as well as vibrational, visual, and noise disturbances. However, these effects are anticipated to be minimal and would be short-term in nature. This species is evaluated further in this document.	ESA: N/A CESA: May affect but the project is not anticipated to result in any take of this species. CEQA: Less than significant effect with mitigation measures.
Plants Plants					

Species Name	Status Federal ¹ / State ² / CDFW ³ / CNPS ⁴	General Habitat Association	Habitat Present/ Closest Occurrence to Project Area ⁵	Potential Project Impacts	Finding
Blasdale's bent grass Agrostis blasdalei	- <i>l-l-</i> /1B.2	Coastal dunes, coastal bluff scrub, coastal prairie. Sandy or gravelly soil close to rocks; often in nutrient-poor soil with sparse vegetation. 5-365 meters above mean sea level (amsl).	Yes. Species reported less than 1,000 feet west of the project area. However focused botanical surveys were completed for this species and it was not found.	No. None anticipated.	ESA: N/A CESA: N/A CEQA: No effect.
Vernal pool bent grass Agrostis lacuna- vernalis	-l-l-/1B.1	Currently only known within or around the margins of vernal pools (mima mounds), however known occurrences, and therefore habitat locations, of the species are relatively new.	Yes. Species was identified on top of a coastal mesa within a potential mitigation area.	Yes. Impacts to this species may occur as a result of the potential California red-legged from mitigation site, if the area is not avoided.	ESA: N/A CESA: N/A CEQA: Less than significant with mitigation.
Bent- flowered fiddleneck Amsinckia lunaris	-l-l-l1B.2	Cismontane woodland, valley and foothill grassland. 50-500 meters amsl.	No. Suitable cismontane woodland habitat is not present in the project area. Closest reported occurrences are 4 miles north and at higher elevations than the project area.	No. None anticipated.	ESA: N/A CESA: N/A CEQA: No effect.
Slender silver moss Anomobryum julaceum	-/-/4.2	Broadleafed upland forest, lower montane coniferous forest, north coast coniferous forest. Moss which grows on damp rocks and soil; acidic substrates. Usually seen on roadcuts. 100-1000 meters amsl.	No. Suitable habitat is not present in the project area. Closest reported occurrences are 4 miles north and are at higher elevations than the project area.	No. None anticipated.	ESA: N/A CESA: N/A CEQA: No effect.

Species Name	Status Federal ¹ / State ² / CDFW ³ / CNPS ⁴	General Habitat Association	Habitat Present/ Closest Occurrence to Project Area ⁵	Potential Project Impacts	Finding
Coast rockcress Arabis blepharophyll a	-/-/-4.3	Rocky habitat in broadleafed upland forest, coastal bluff scrub, coastal prairie, & coastal scrub.	No . There are no verified reported occurrences within 50 miles of the project area.	No. None anticipated.	ESA: N/A CESA: N/A CEQA: No effect.
Anderson's manzanita Arctostaphylo s andersonii	-/-/-/1B.2	Broadleaved upland forest, chaparral, north coast coniferous forest. Open sites, redwood forest. 60-760 meters amsl.	No. There is no suitable habitat present in the survey area and no manzanita species were observed during focused botanical survey. Closest recorded occurrences are 3.5 miles northeast and at a higher elevation than the project area.	No. None anticipated.	ESA: N/A CESA: N/A CEQA: No effect.
Schreiber's manzanita Arctostaphylo s glutinosa	-l-l-/1B.2	Closed-cone coniferous forest, chaparral. Mudstone or diatomaceous shale outcrops; often with <i>Pinus attenuata</i> . 170-685 meters amsl.	No. There is no suitable habitat present in the survey area and no manzanita species were observed during focused botanical survey. Closest recorded occurrences are 6 miles north and at a higher elevation than the project area.	No. None anticipated.	ESA: N/A CESA: N/A CEQA: No effect.
Ohlone manzanita Arctostaphylo s ohloneana	-/-/-/1B.1	Coastal scrub, closed cone coniferous forests. Monterey shale. 450-530 meters amsl.	No. There is no suitable habitat present in the survey area and no manzanita species were observed during focused botanical survey. Closest recorded occurrences are 6 miles north and at a higher elevation than the project area.	No. None anticipated.	ESA: N/A CESA: N/A CEQA: No effect.
Pajaro manzanita Arctostaphylo s pajaroensis	-/-/-/1B.1	Chaparral (sandy).	No. There is no suitable habitat present in the survey area and no manzanita species were observed during focused botanical survey. Closest recorded occurrences are 13 miles east and at a higher elevation than the project area.	No. None anticipated.	ESA: N/A CESA: N/A CEQA: No effect.

Species Name	Status Federal ¹ / State ² / CDFW ³ / CNPS ⁴	General Habitat Association	Habitat Present/ Closest Occurrence to Project Area ⁵	Potential Project Impacts	Finding
Bonny Doon manzanita Arctostaphylo s silvicola	-/-/1B.2	Chaparral, closed-cone coniferous forest, lower montane coniferous forest. Only known from Zayante (inland marine) sands in Santa Cruz County. 150-520 meters amsl.	No. There is no suitable habitat present in the survey area and no manzanita species were observed during focused botanical survey. Closest recorded occurrences are 2 miles north at a higher elevation than the project area.	No. None anticipated.	ESA: N/A CESA: N/A CEQA: No effect.
Marsh sandwort Arenaria paludicola	FE/SE/- /1B.1	Boggy areas in freshwater marshes and swamps. Sandy soil. 3-170 meters amsl.	No. There are no suitable marshes or swamps within the project area. However, the closest recorded occurrence is less than 1,000 ft south of the eastern most end of the project area; and is a reintroduced population at Wilder Ranch State Park. There is only one known extant wild population in the U.S. at Oso Flaco Lake (156 miles south of the project area).	No. None anticipated.	ESA: No effect. CESA: No effect. CEQA: No effect.
Brewer's calandrinia Calandrinia breweri	-/-/4.2	sandy or loamy, disturbed sites and burns in chaparral or coastal scrub. 10-1220 meters amsl.	Yes. Suitable habitat is present in the project area. Closest recorded occurrence is in an adjacent quadrangle (Laurel) 5 miles to the northeast.	Yes. The proposed action may impact this species due to ground disturbing activities in coastal scrub habitat. However, due to a history of disturbance at the site, there is a low likelihood the species is present. Impacts, if any were to occur, are not anticipated to jeopardize the continued existence of the species.	ESA: N/A CESA: N/A CEQA: Less than significant.
Santa Cruz Mountains pussypaws Calyptridium parryi var. hesseae	<i>-l-l-l</i> 1B.1	Chaparral, cismontane woodland. Sandy or gravelly openings. 305-1530 meters amsl.	No. There is no suitable habitat for this species. The project area is outside to known elevational range of the species. The closest recorded occurrence is 8 miles northeast of the project area.	No. None anticipated.	ESA: N/A CESA: N/A CEQA: No effect.

Species Name	Status Federal ¹ / State ² / CDFW ³ / CNPS ⁴	General Habitat Association	Habitat Present/ Closest Occurrence to Project Area ⁵	Potential Project Impacts	Finding
Swamp harebell Campanula californica	-/-/-/1B.2	Bogs and fens, closed-cone coniferous forest, coastal prairie, meadows and seeps, freshwater marsh, north coast coniferous forest. Uncommon where it occurs. 1-405 meters amsl.	No. No suitable marsh habitat is present in the project area. The only recorded occurrence in a 50 mile radius is historic (1944) and is located 6 miles northeast in a bog, at a higher elevation than the project area.	No. None anticipated.	ESA: N/A CESA: N/A CEQA: No effect.
Bristly sedge Carex comosa	-/-/-/2B.1	Marshes and swamps, coastal prairie, valley and foothill grassland. Lake margins, wet places; site below sea level is on a Delta island. 5-1620 meters amsl.	Yes. Marginal suitable wetland habitat is present in the project area; however the closest recorded occurrence is 12 miles east of the project area.	No. Due to a history of significant disturbance throughout the wetlands and the overall site, and the distance from the closest recorded occurrence, bristly sedge is not anticipated to occur in the project area and no impacts are anticipated.	ESA: N/A CESA: N/A CEQA: No effect.
Deceiving sedge Carex saliniformis	-/-/-/1B.2	Coastal prairie, coastal scrub, meadows and seeps, marshes and swamps (coastal salt). Mesic sites. 3-230 meters amsl.	Yes. Marginal suitable wetland habitat is present in the project area, however closest recorded occurrence is historic (1944), presumed extirpated, and 6 miles east of the project area.	No. Due to a history of significant disturbance throughout the wetlands and the overall site, as well as the historic record of the species, deceiving sedge is not anticipated to occur in the project area and no impacts are anticipated.	ESA: N/A CESA: N/A CEQA: No effect.
Johnny-nip Castilleja ambigua var. ambigua	-l-l-l4.2	Coastal bluff scrub, coastal prairie, coastal scrub, marshes and swamps, valley and foothill grassland, vernal pools margins. 0-435 meters amsl.	Yes. Suitable habitat is present in the project area, closest recorded occurrence is at the Moore Creek Preserve east of Wilder Ranch State Park.	Yes. The proposed action may impact this species due to ground disturbing activities coastal scrub and coastal bluff scrub habitat. However, due to a history of disturbance at the site, and the minimal amount of coastal scrub habitat, there is a very low likelihood the species is present. Impacts, if any were to occur, will be minimal and will not jeopardize the continued existence of the species.	ESA: N/A CESA: N/A CEQA: Less than significant.

Species Name	Status Federal ¹ / State ² / CDFW ³ / CNPS ⁴	General Habitat Association	Habitat Present/ Closest Occurrence to Project Area ⁵	Potential Project Impacts	Finding
Ben Lomond spineflower Chorizanthe pungens var. hartwegiana	FE/-/- /1B.1	Lower montane coniferous forest. Zayante coarse sands in maritime ponderosa pine sandhills. 105-475 meters amsl.	No. Suitable coniferous forest is not present in the project area. The closest recorded occurrence is 2 miles southeast and at a higher elevation than the project area.	No. None anticipated.	ESA: No Effect CESA: N/A CEQA: No effect.
Scotts Valley spineflower Chorizanthe robusta var. hartwegii	FE/-/- /1B.1	Meadows, valley and foothill grassland. In grasslands with mudstone and sandstone outcrops. 105-245 meters amsl.	No . Suitable grassland habitat is not present in the project area. The closest recorded occurrence is 6 miles northeast and at a higher elevation than the project area.	No. None anticipated.	ESA: No Effect CESA: N/A CEQA: No effect.
Robust spineflower Chorizanthe robusta var. robusta	FE/-/- /1B.1	Cismontane woodland, coastal dunes, coastal scrub, chaparral. Sandy terraces and bluffs or in loose sand. 9-245 meters amsl.	Yes. Marginal suitable coastal scrub habitat is present in the project area. However, most populations of the species are extirpated and it is now known from only eight sites. The closest recorded occurrence is within the Pogonip Open Space Preserve 3 miles northeast. All occurrences reported in the quadrangle are at elevations higher than the project area. No Chorizanthe species were observed during <i>Agrostis blasdalei</i> surveys.	No. Due to a history of significant disturbance at the site, and the minimal amount of habitat available within the project area, robust spineflower is not anticipated to occur in the project area. No impacts are expected.	ESA: No effect. CESA: N/A CEQA: No effect.
Franciscan thistle Cirsium andrewsii	-/-/-/1B.2	Coastal bluff scrub, broadleaved upland forest, coastal scrub, coastal prairie. Sometimes serpentine seeps. 0-150 meters amsl.	Yes. Suitable coastal bluff scrub and coastal scrub habitat is present in the project area. However, the closest recorded occurrence (approximately 10 miles northwest) is historic and unverified.	No . Due to there being no current occurrences of this species recorded within 40 miles of the project area, no impacts are anticipated.	ESA: N/A CESA: N/A CEQA: No effect.

Species Name	Status Federal ¹ / State ² / CDFW ³ / CNPS ⁴	General Habitat Association	Habitat Present/ Closest Occurrence to Project Area ⁵	Potential Project Impacts	Finding
San Francisco collinsia Collinsia multicolor	-/-/-/1B.2	Closed-cone coniferous forest, coastal scrub. On decomposed shale (mudstone) mixed with humus; sometimes on serpentine. 30-250 meters amsl.	No . Suitable habitat (soils) is not present within the project area. There are several reported occurrences 3-7 mile northwest of the project area; however they are all on the eastern side of highway one.	No. None anticipated.	ESA: N/A CESA: N/A CEQA: No effect.
Clustered lady's- slipper Cypripedium fasciculatum	-/-/-4.2	Usually serpentinite seeps and streambanks in lower montane coniferous forest or north coast coniferous forest. 100 - 2435 meters amsl.	No. Suitable serpentinite habitat is not present in the project area. The exact location of the closest recorded occurrence is unknown; however it is located in the adjacent Laurel quadrangle at a higher elevation than the project area.	No. None anticipated.	ESA: N/A CESA: N/A CEQA: No effect.
Mountain lady's- slipper Cypripedium montanum	-1-1-14.2	Broadleafed upland forest, cismontane woodland, lower montane coniferous forest, or north coast coniferous forest. 185 - 2225 meters amsl.	No. Suitable woodland habitat is not present in the project area. The exact location of the closest recorded occurrence is unknown; however it is located in the adjacent quadrangles at a higher elevation than the project area.	No. None anticipated.	ESA: N/A CESA: N/A CEQA: No effect.
Tear drop moss Dacryophyllu m falcifolium	-/-/1B.3	North Coast coniferous forest. Limestone substrates and rock outcrops. 50-275 meters amsl.	No. Suitable coniferous forest is not present in the project area. Closest recorded occurrence is 2.5 miles northeast and at a higher elevation than the project area.	No. None anticipated.	ESA: N/A CESA: N/A CEQA: No effect.
California bottle-brush grass Elymus californicus	-/-/4.3	Broadleafed upland forest, cismontane woodland, north coast coniferous forest, riparian woodland. 15 - 470 meters amsl.	Yes. Marginal woodland habitat is present in the project area. The closest current record is 4 miles north of the project area near Swanton. However, there is no undisturbed riparian woodland habitat in the project area and therefore the potential to support this species is very low.	Yes. The proposed action may impact this species due to ground disturbing activities in woodland habitat. However, due to a history of disturbance at the site and the minimal amount of potential habitat, there is a very low likelihood the species is present. Impacts, if any were to occur, will be minor and are not anticipated to jeopardize the continued existence of the species.	ESA: N/A CESA: N/A CEQA: Less than significant.

Species Name	Status Federal ¹ / State ² / CDFW ³ / CNPS ⁴	General Habitat Association	Habitat Present/ Closest Occurrence to Project Area ⁵	Potential Project Impacts	Finding
Ben Lomond buckwheat Eriogonum nudum var. decurrens	-/-/-/1B.1	Chaparral, cismontane woodland, lower montane coniferous forest. Ponderosa pine sandhills in Santa Cruz County. 50-800 meters amsl.	No. Suitable habitat is not present in the project area. The closest recorded occurrences are 6 miles northeast and at higher elevations than the project area.	No. None anticipated.	ESA: N/A CESA: N/A CEQA: No effect.
Sand-loving wallflower Erysimum ammophilum	-/-/1B.2	Chaparral (maritime), coastal dunes, coastal scrub. Sandy openings. 0-60 meters amsl.	Yes. Suitable coastal scrub habitat is present in the project area. However, the closest verified occurrences are along Monterey Bay 14 miles southwest of the project area.	No . Due to the distance of the closest verified occurrence, sand-loving wallflower is not anticipated to be in the project area and no impacts are anticipated	ESA: N/A CESA: N/A CEQA: Less than significant.
Menzies' wallflower Erysimum menziesii	FE/SE/- /1B.1	Coastal dunes, coastal bluff scrub (Marina dunes at Monterey Bay and Monterey Peninsula)	No. Suitable habitat is not present. The species is only known to occur in two locations 20 plus miles south and southwest of the project area.	No. None anticipated.	ESA: No effect. CESA: No effect. CEQA: No effect.
Santa Cruz wallflower Erysimum teretifolium	FE/SE/- /1B.1	Lower montane coniferous forest, chaparral. Inland marine sands (Zayante coarse sand). 180-515 meters amsl.	No . Suitable habitat is not present. Closest recorded occurrences are 3 miles northeast and at higher elevations than the project area.	No. None anticipated.	ESA: No effect. CESA: No effect. CEQA: No effect.
Minute pocket moss Fissidens pauperculus	-/-/1B.2	North coast coniferous forest. Moss growing on damp soil along the coast. In dry streambeds and on stream banks. 10-1024 meters amsl.	No . Suitable habitat is not present. Closest recorded occurrences are 4 miles northeast and at higher elevations than the project area.	No. None anticipated.	ESA: N/A CESA: N/A CEQA: No effect.

Species Name	Status Federal ¹ / State ² / CDFW ³ / CNPS ⁴	General Habitat Association	Habitat Present/ Closest Occurrence to Project Area ⁵	Potential Project Impacts	Finding
Stinkbells Fritillaria agrestis	-/-/-/4.2	Cismontane woodland, chaparral, valley and foothill grassland. Sometimes on serpentine; mostly found in nonnative grassland or in grassy openings in clay soil. 10-1555 meters amsl.	No. Suitable habitat is not present. Closest recorded occurrence is 10 miles northwest of the project area.	No. None anticipated.	ESA: N/A CESA: N/A CEQA: No effect.
San Francisco gumplant	-/-/-/3.2	Sandy or serpentinite sites in coastal bluff scrub, coastal scrub, or valley and foothill	Yes. Suitable coastal bluff scrub and coastal scrub habitat is present. However variety is no longer recognized in the current CA flora. Recognized name is <i>Grindelia</i>	No. None anticipated.	ESA: N/A CESA: N/A CEQA: No effect.
Grindelia hirsutula (var. maritima)		grassland. 15-400 meters amsl.	hirsutula and the species has no special- status status.		
Santa Cruz cypress Hesperocypar is abramsiana var. abramsiana	FT/FE/- /1B.2	Chaparral, closed-cone coniferous forest, lower montane coniferous forest. Restricted to the Santa Cruz Mountains, on sandstone & granitic-derived soils; often with <i>Pinus attenuate</i> and redwoods. 280-800 meters amsl.	No. Suitable habitat is not present in the project area. Closest recorded occurrence is 3 miles northeast and at higher elevations than the project area.	No. None anticipated.	ESA: No effect. CESA: No effect. CEQA: No effect.
Loma Prieta hoita Hoita strobilina	-/-/1B.1	Serpentinite, mesic sites in chaparral, cismontane woodland, or riparian woodland. 30-860 meters amsl.	No. Suitable habitat is not present in the project area. Closest recorded occurrence is 16 miles northeast and at higher elevations than the project area.	No. None anticipated.	ESA: No effect. CESA: No effect. CEQA: No effect.

Species Name	Status Federal ¹ / State ² / CDFW ³ / CNPS ⁴	General Habitat Association	Habitat Present/ Closest Occurrence to Project Area ⁵	Potential Project Impacts	Finding
Santa Cruz tarplant Holocarpha macradenia	FT/FE/- /1B.1	Coastal terrace prairie habitat. Light, sandy soil or sandy clay; often with nonnatives. 10-220 meters amsl.	No. Suitable coastal terrace prairie habitat is not present in the project area. All known populations of the species are east of the project area. The closest recorded occurrence is 4 miles northeast.	No. None anticipated.	ESA: No effect. CESA: No effect. CEQA: No effect.
Kellogg's horkelia Horkelia cuneata var. sericea	-/-/-/1B.1	Sandy or gravelly openings in closed-cone coniferous forest, coastal scrub, coastal dunes, chaparral. Old dunes, coastal sandhills; 10-200 meters amsl.	Yes. Suitable coastal scrub habitat is present in the project area. Closest recorded occurrences are 6 miles northwest and northeast of the project area.	Yes. The proposed action may impact this species due to ground disturbing activities in coastal scrub habitat. However, due to a history of disturbance at the site and the minimum amount of potential habitat, there is a very low likelihood the species is present. Impacts, if any were to occur, would be minimal and are not anticipated to jeopardize the continued existence of the species.	ESA: N/A CESA: N/A CEQA: Less than significant.
Point Reyes horkelia Horkelia marinensis	-/-/-/1B.2	Coastal dunes, coastal prairie, coastal scrub. Sandy flats and dunes near coast; in grassland or scrub plant communities. 2-775 meters amsl.	Yes. Marginal suitable coastal scrub habitat is present in the project area. Closest recorded occurrence is 1 mile northeast of the project area.	Yes. The proposed action may impact this species due to ground disturbing activities in coastal scrub habitat. However, due to a history of disturbance at the site and the minimal amount of coastal scrub habitat within the project area, there is a very low likelihood the species is present. Impacts, if any were to occur, are not anticipated to jeopardize the continued existence of the species.	ESA: N/A CESA: N/A CEQA: Less than significant.
Smooth lessingia Lessingia micradenia var. glabrata	-/-/1B.2	Serpentinite, often roadsides in chaparral or cismontane woodland. 120-420 meters amsl.	No. Suitable habitat is not present in the project area. Closest recorded occurrences are 20 miles northeast of the project area.	No. None anticipated.	ESA: N/A CESA: N/A CEQA: No effect.

Species Name	Status Federal ¹ / State ² / CDFW ³ / CNPS ⁴	General Habitat Association	Habitat Present/ Closest Occurrence to Project Area ⁵	Potential Project Impacts	Finding
Arcuate bush-mallow Malacothamn us fasciculatus (M. arcuatus)	-/-/1B.2	Chaparral, cismontane woodland. Gravelly alluvium. 1-735 meters amsl.	No. Suitable habitat is not present in the project area. Closest recorded occurrences are 16 miles northeast & north of the project area.	No. None anticipated.	ESA: N/A CESA: N/A CEQA: No effect.
Mt. Diablo cottonweed Micropus amphibolus	-/-/3.2	Rocky sites in broadleafed upland forest, chaparral, cismontane woodland, or valley and foothill grassland. 45-825 meters amsl.	No. Suitable habitat is not present in the project area. Closest recorded locations are within Wilder Ranch State Park at higher elevations than the project area.	No. None anticipated.	ESA: N/A CESA: N/A CEQA: No effect.
Marsh microseris Microseris paludosa	-l-l-l1B.2	Closed-cone coniferous forest, cismontane woodland, coastal scrub, valley and foothill grassland. 5-300 meters amsl.	Yes. Marginal suitable coastal scrub habitat is present in the project area. However, closest recorded occurrences are 3 miles north and at higher elevations than the project area.	Yes. The proposed action may impact this species due to ground disturbing activities in coastal scrub habitat. However, due to a history of disturbance at the site and the minimal amount of coastal scrub habitat within the project area, there is a very low likelihood the species is present. Impacts, if any were to occur, will be minimal and are not anticipated to jeopardize the continued existence of the species.	ESA: N/A CESA: N/A CEQA: Less than significant.
Elongate copper moss <u>Mielichhoferia</u> <u>elongata</u>	-/-/4.3	Cismontane woodland. Moss growing on very acidic, metamorphic rock or substrate; usually in higher portions in fens. Often on substrates naturally enriched with heavy metals (e.g. copper). 500-1300 meters amsl.	No. Suitable habitat is not present in the project area. However, closest recorded occurrence is 1 mile northwest of the northern edge of the project area.	No. None anticipated.	ESA: N/A CESA: N/A CEQA: No effect.

Species Name	Status Federal ¹ / State ² / CDFW ³ / CNPS ⁴	General Habitat Association	Habitat Present/ Closest Occurrence to Project Area ⁵	Potential Project Impacts	Finding
Santa Cruz County monkeyflow er Mimulus rattanii ssp. decurtatus	-/-/4.2	Gravelly margins in chaparral or lower montane coniferous forest. 90-1220 meters amsl.	No . Suitable habitat is not present in the project area. Closest recorded occurrence is 6 miles northeast and at higher elevations than the project area.	No. None anticipated.	ESA: N/A CESA: N/A CEQA: No effect.
Northern curly-leaved monardella Monardella sinuata ssp. nigrescens	- <i>I-I-I</i> 1B.2	Sandy soils in coastal dunes, coastal scrub, chaparral, lower montane coniferous forest. 0-300 meters amsl.	Yes. Suitable coastal scrub habitat is present in the project area. However, closest recorded occurrences are 7 miles northeast and at higher elevations than the project area.	Yes. The proposed action may impact this species due to ground disturbing activities in coastal scrub habitat. However, due to a history of disturbance at the site and the minimal amount of coastal scrub habitat within the project area, there is a very low likelihood the species is present. Impacts, if any were to occur, will be minimal and are not anticipated to jeopardize the continued existence of the species.	ESA: N/A CESA: N/A CEQA: Less than significant.
Woodland woollythread s Monolopia gracilens	- <i>l-l-</i> /1B.2	Chaparral, valley and foothill grassland, cismontane woodland, broadleafed upland forest, north coast coniferous forest. Open grassy sites; sandy to rocky soils. Often seen on serpentine after burns but may have only weak affinity to serpentine. 100-1200 meters amsl.	No. Suitable habitat is not present within the project area. Closest current record is 8 miles northeast and at a higher elevation than the project area.	No. None anticipated.	ESA: N/A CESA: N/A CEQA: No effect.

Species Name	Status Federal ¹ / State ² / CDFW ³ / CNPS ⁴	General Habitat Association	Habitat Present/ Closest Occurrence to Project Area ⁵	Potential Project Impacts	Finding
Dudley's lousewort Pedicularis dudleyi	-/SR/- /1B.2	Chaparral, north coast coniferous forest, valley and foothill grassland. Deep shady woods of older coast redwood forests; also in maritime chaparral. 60-900 meters amsl.	No. Suitable habitat is not present within the project area. The closest extant occurrence is 16 miles north and at a higher elevation than the project area.	No. None anticipated.	ESA: N/A CESA: No effect. CEQA: No effect.
Santa Cruz Mountains beardtongue Penstemon rattanii var. kleei	-l-l-l1B.2	Chaparral, lower montane coniferous forest, north coast coniferous forest. Sandy shale slopes; sometimes in the transition between forest and chaparral. 400-1100 meters amsl.	No. Suitable habitat is not present within the project area. The closest recorded occurrence is 4 miles northeast and at a higher elevation than the project area.	No. None anticipated.	ESA: N/A CESA: N/A CEQA: No effect.
White-rayed pentachaeta Pentachaeta bellidiflora	FE/FE/- /1B.1	Valley and foothill grassland, cismontane woodland. Open dry rocky slopes and grassy areas, often on soils derived from serpentine bedrock. 35-610 meters amsl.	No. Suitable habitat is not present within the project area. There are no occurrences recorded post 1955 within 40 miles of the project area.	No. None anticipated.	ESA: No effect. CESA: No effect. CEQA: No effect.
Monterey pine Pinus radiata	<i>-l-l-l</i> 1B.1	Closed-cone coniferous forest, cismontane woodland. Three primary stands are native to California. Dry bluffs and slopes. 60-125 meters amsl.	No. The project area is not located within one of the three native stands (Año Nuevo, Cambria, or Monterey Peninsula). Elsewhere, the species is treated as an invasive species. Año Nuevo is located approximately 3 miles northwest of the project area.	No. None anticipated.	ESA: N/A CESA: N/A CEQA: No effect.

Species Name	Status Federal ¹ / State ² / CDFW ³ / CNPS ⁴	General Habitat Association	Habitat Present/ Closest Occurrence to Project Area ⁵	Potential Project Impacts	Finding
White- flowered rein orchid Piperia candida	<i>-l-l-l</i> 1B.2	North coast coniferous forest, lower montane coniferous forest, broadleafed upland forest. Sometimes on serpentine. Forest duff, mossy banks, rock outcrops, and muskeg. 45-1615 meters amsl.	No. Suitable habitat is not present within the project area. The closest recorded occurrence is 9 miles north and at a higher elevation than the project area.	No. None anticipated.	ESA: N/A CESA: N/A CEQA: No effect.
Choris' popcornflow er Plagiobothrys chorisianus var. chorisianus	-l-l-l1B.2	Mesic sites in chaparral, coastal scrub, coastal prairie. 15-160 meters amsl.	Yes. Marginal suitable coastal scrub habitat is present in the project area. The closest recorded occurrence is 5 miles northwest of the project area.	Yes. The proposed action may impact this species due to ground disturbing activities in coastal scrub habitat. However, due to a history of disturbance at the site and the minimal amount of coastal scrub habitat within the project area, there is a very low likelihood the species is present. Impacts, if any were to occur, are not anticipated to jeopardize the continued existence of the species.	ESA: N/A CESA: N/A CEQA: Less than significant.
San Francisco popcornflow er Plagiobothrys diffusus	-/SE/- /1B.1	Valley and foothill grassland, coastal prairie. Historically from grassy slopes with marine influence. 45-360 meters amsl.	No. Suitable grassland or prairie habitat is not present. However, closest recorded occurrences are 1 mile northeast of the eastern end of the project area, at a higher elevation than the project area itself.	No. None anticipated.	ESA: N/A CESA: No effect. CEQA: No effect.
Scotts Valley polygonum Polygonum hickmanii	FE/SE/- /1B.1	Valley and foothill grassland. Purisima sandstone or mudstone with a thin soil layer; vernally moist due to runoff. 210-230 meters amsl.	No . Suitable habitat is not present in the project area. Closest recorded occurrences are 9 miles northeast and at higher elevations than the project area.	No. None anticipated.	ESA: No effect. CESA: No effect. CEQA: No effect.

Species Name	Status Federal ¹ / State ² / CDFW ³ / CNPS ⁴	General Habitat Association	Habitat Present/ Closest Occurrence to Project Area ⁵	Potential Project Impacts	Finding
Lobb's aquatic buttercup Ranunculus lobbii	-1-1-14.2	Mesic sites in cismontane woodland, north coast coniferous forest, valley and foothill grassland, or vernal pools. 15-470 meters amsl.	No. Suitable habitat is not present in the project area. The closest recorded occurrence is historic (1976) from the hills of Wilder Ranch State Park at a higher elevation than the project area.	No. None anticipated.	ESA: N/A CESA: N/A CEQA: No effect.
Pine rose	-/-/-/1B.2	Closed-cone coniferous	No. Suitable habitat is not present in the	No. None anticipated.	ESA: N/A CESA: N/A CEQA: No effect.
Rosa pinetorum		forest, cismontane woodland. 5-1090 meters amsl.	project area. The closest extant population is recorded 23 miles south on the Monterey Peninsula.		
Hoffmann's sanicle Sanicula hoffmannii	-/-/4.3	serpentinite or clay in broadleafed upland forest, coastal bluff scrub, chaparral, cismontane woodland, coastal scrub, or lower montane coniferous forest. 30-300 meters amsl.	No. Suitable habitat is not present In the project area. The closest recorded populations are approximately 3 miles north of Davenport.	No. None anticipated.	ESA: N/A CESA: N/A CEQA: No effect.
Chaparral ragwort	-/-/2B.2	-l-/2B.2 Chaparral, cismontane woodland, coastal scrub. Drying alkaline flats. 20-855 meters amsl.	No. Suitable habitat is not present in the project area. The only recorded occurrence of the species within the vicinity is at the Bonny Doon Ecological Reserve 3 miles north and at a much higher elevation than the project area.	No. None anticipated.	ESA: N/A CESA: N/A CEQA: No effect.
Senecio aphanactis					OLUM. NO CHECK.
Maple-leaved checkerbloo m Sidalcea malachroides	-1-1-14.2	Broadleafed upland forest, coastal prairie, coastal scrub, north coast coniferous forest, riparian forest. Woodlands and clearings near coast; often in disturbed areas. 0-730 meters amsl.	Yes. There is marginal suitable coastal scrub habitat present in the project area. However, the closest reported occurrences are 12 miles east and at higher elevations than the project area.	No . Due to the distance of the closest verified occurrence and the history of significant disturbance at the site, maple-leaved checkerbloom is not expected to be in the project area and no impacts are anticipated.	ESA: N/A CESA: N/A CEQA: No effect.

Species Name	Status Federal ¹ / State ² / CDFW ³ / CNPS ⁴	General Habitat Association	Habitat Present/ Closest Occurrence to Project Area ⁵	Potential Project Impacts	Finding
San Francisco campion Silene verecunda ssp. verecunda	<i>-l-l-l</i> 1B.2	Coastal scrub, valley and foothill grassland, coastal bluff scrub, chaparral, coastal prairie. Often on mudstone or shale; one site on serpentine. 30-645 meters amsl.	Yes. Marginal suitable coastal scrub habitat is present in the project area. The closest recorded occurrence is 5 miles northwest of the project area.	Yes. The proposed action may impact this species due to ground disturbing activities in coastal scrub habitat. However, due to a history of disturbance at the site and the minimal amount of coastal scrub habitat within the project area, there is a very low likelihood the species is present. Impacts, if any were to occur, will be minor and will not jeopardize the continued existence of the species.	ESA: N/A CESA: N/A CEQA: Less that significant.
Santa Cruz microseris Stebbinsoseri s decipiens	-l-l-l1B.2	Broadleafed upland forest, closed-cone coniferous forest, chaparral, coastal prairie, coastal scrub, valley and foothill grassland. Open areas in loose or disturbed soil, usually derived from sandstone, shale or serpentine, on seaward slopes. 10-500 meters amsl.	Yes. Marginal suitable coastal scrub habitat is present in the project area. The closest recorded occurrence is 5 miles northwest of the project area.	Yes. The proposed action may impact this species due to ground disturbing activities in coastal scrub habitat. However, due to a history of disturbance at the site and the minimal amount of coastal scrub habitat within the project area, there is a very low likelihood the species is present. Impacts, if any were to occur, will be minor and will not jeopardize the continued existence of the species.	ESA: N/A CESA: N/A CEQA: Less that significant.
Slender- leaved pondweed Stuckenia filiformis ssp. alpina	-l-l-l2B.2	Marshes and swamps. Shallow, clear water of lakes and drainage channels. 300- 2150 meters amsl.	No. Suitable habitat is not present in the project area. All the recorded occurrences are historic and labeled as "needs work".	No. None anticipated.	ESA: N/A CESA: N/A CEQA: No effect

Species Name	Status Federal ¹ / State ² / CDFW ³ / CNPS ⁴	General Habitat Association	Habitat Present/ Closest Occurrence to Project Area ⁵	Potential Project Impacts	Finding
Santa Cruz clover Trifolium buckwestioru m	<i>-l-l-l</i> 1B.1	Moist grassland and gravelly margins in coastal prairie, broadleafed upland forest, cismontane woodland. 105-610 meters amsl.	No . Suitable habitat is not present in the project area. Closest recorded occurrences are 4 miles east and at higher elevations than the project area.	No. None anticipated.	ESA: N/A CESA: N/A CEQA: No effect.
Coastal Brackish Marsh	-l-/S/-	Marsh & swamp wetlands.	No. Coastal brackish marsh habitat is not present in the project area. Closest recorded occurrence is 7 miles northwest.	No. None anticipated.	ESA: N/A CESA: N/A CEQA: No effect.
Maritime Coast Range Ponderosa Pine Forest	-l-ISI-	Lower montane coniferous forest.	No. Maritime coast range ponderosa pine forest is not present in the project area. Closest recorded occurrence is 3 miles northeast.	No. None anticipated.	ESA: N/A CESA: N/A CEQA: No effect.
Monterey Pine Forest	-l-lSl-	Closed-cone coniferous forest.	No. Monterey pine forest is not present in the project area. Closest recorded occurrence is 5 miles northwest.	No. None anticipated.	ESA: N/A CESA: N/A CEQA: No effect.
Northern Coastal Salt Marsh	-l-ISI-	Marsh & swamp wetlands.	No. Northern coastal salt marsh is not present in the project area. Closest recorded occurrence is 2.5 miles northwest.	No. None anticipated.	ESA: N/A CESA: N/A CEQA: No effect.
Northern Interior Cypress Forest	-l-ISI-	Closed-cone coniferous forest.	No. Northern interior cypress forest is not present in the project area. Closest recorded occurrence is 3 miles northwest.	No. None anticipated.	ESA: N/A CESA: N/A CEQA: No effect.
Northern Maritime Chaparral	-l-/S/-	Chaparral.	No. Northern maritime chaparral is not present in the project area. Closest recorded occurrence is 3 miles northeast.	No. None anticipated.	ESA: N/A CESA: N/A CEQA: No effect.

Species Name	Status Federal ¹ / State ² / CDFW ³ / CNPS ⁴	General Habitat Association	Habitat Present/ Closest Occurrence to Project Area ⁵	Potential Project Impacts	Finding
STATUS CODES:		3: CDFW Status		CNPS threat code extensions	
1: Federal Status		FP – Fully Protected		.1 – Seriously endangered in California.	
FE – Federally listed	l as	SSC – Species of Special Concern		.2 – Fairly endangered in California.	
endangered	1	WL – Watch List		.3 – Not very endangered in California.	
FT – Federally listed threatened FC– Federal candidated FPE– Federally propendangered FPT– Federally propendangered	ate for listing posed as	4: CNPS Status 1A – Plants presumed extinct in Calif 1B – Plants rare, threatened, or endat 2 – Plants rare, threatened, or endat 3 – Plants about which we need mot 4 – Watch list, limited distribution	ngered in California and elsewhere ngered in California, but more common elsewhere	5: Occurrence Data Closest occurrence data obtained from (CDFW, 2016a) or thro 2016). Occurrence data was not available for all of the species report.	
2: State Status					
SE – State listed as	endangered				
ST – State listed as t	threatened				
SR – State listed as	rare				
SC – State Candidat					
CT – Candidate threa	atened				



APPENDIX F Agency Correspondence

Page intentionally left blank



Central Federal Lands Highway Division

February 10, 2020

12300 West Dakota Avenue Suite 380 Lakewood, CO 80228 Office: 720-963-3394 Fax: 720-963-3596 wendy.longley@dot.gov

> In Reply Refer To: HFPM-16

Ms. Lisa Van Atta; Attention: Mandy Ingham Assistant Regional Administrator National Oceanic and Atmospheric Administration National Marine Fisheries Service 777 Sonoma Avenue, Suite 325 Santa Rosa, CA 95404

Re: Initiation of Informal Section 7 Consultation and Essential Fish Habitat (EFH) Assessment for Monterey Bay Sanctuary Scenic Trail CA FLAP SCR T5 (1) Santa Cruz County, California

Dear Ms. Ingham;

The Federal Highway Administration, Central Federal Lands Highway Division (FHWA-CFLHD), and the Santa Cruz County Regional Transportation Commission (SCCRTC) are proposing the construction of a segment of the proposed Monterey Bay Sanctuary Scenic Trail (MBSST), in Santa Cruz County, California (CA). The proposed project consists of construction of 7.4 miles of new multi-use trail for pedestrians and bicyclists north of Santa Cruz, CA that would run parallel to an existing rail line. The proposed trail would begin at Davenport, CA and proceed south to its terminus at the Wilder Ranch State Park parking area. In addition, the proposed project would include improvements to the Yellowbank Beach Parking lot and the Davenport Parking lots. Pedestrian access to the trail from a third parking lot, the Bonny Doon parking area would also be improved (see Figure 1).

The enclosed biological assessment (BA) addresses potential project impacts on federally listed threatened and endangered species, including the endangered Central California Coast Coho Salmon and Central California Coast Steelhead.

The BA concludes the following:

- Construction activities could potentially increase sediment and chemical runoff in the
 action area in the short term. However, due to the existing, well-established vegetative
 buffer, the distance of the waterways that provide habitat, and project avoidance and
 minimization measures, the project is anticipated to result in insignificant and
 discountable effects to the CCC coho salmon and the CCC steelhead. Therefore, the
 proposed project may affect, but is not likely to adversely affect the CCC coho salmon and
 the CCC steelhead.
- While the proposed project could result in temporary impacts to water quality adherence to the project avoidance and minimization measures would minimize these effects. Therefore, the proposed project may affect, but is not likely to adversely affect (diminish, destroy, nor adversely modify) critical habitat for the CCC coho salmon and the CCC steelhead. Additionally, EFH within the action area may experience short-term effects although the project is not anticipated to modify or degrade any EFH components.

To comply with Section 7(a) of the Endangered Species Act of 1973, as amended (16 U.S.C. 1531 et seq.) (ESA), FHWA is requesting informal consultation with National Marine Fisheries Service on the CCC coho salmon and CCC steelhead.

In parallel, FHWA is also requesting consultation with U.S. Fish and Wildlife Service for the non marine and non anadramous specis that fall under their purview through a separate Biological Assessment. As detailed in that BA, these include evaluation of the California Red Legged Frog (Rana drayfonii) and the San Francisco Garter Snake (Thamnophis sirtalis tetrataenia).

The enclosed essential fish habitat (EFH) assessment has been prepared to evaluate the potential effects of the proposed MBSST project on Essential Fish Habitat (EFH) in the project area, in accordance with Section 305(b) of the Magnuson-Stevens Fishery Conservation and Management Act (MSA). No activities would occur within EFH under the proposed action; however, indirect impacts may occur to EFH from increased siltation, turbidity, or release of pollutants associated with construction activities in, over, or adjacent to the streams. Streams in the project area have relatively continuous surface connections to the pacific ocean. Based on the project design and implementation of BMPs, the project may result in temporary minimal impacts associated with the trail construction activities. The assessment concludes that the EFH within the action area may experience short-term effects although the project is not anticipated to modify or degrade any EFH components. Any effects would be most likely contained only within the stream and occur only over a short duration with no long-term effects. In compliance with the consultation requirements under the MSA, FHWA is seeking your concurrence with this determination.

If you require further information or have questions, please contact Timberly Belish, Environmental Protection Specialist, by email at timberley.belish@dot.gov or by phone at (720) 963-3683. We appreciate your assistance with this project.

Sincerely.

Wendy Longley Project Manager

Enclosure:

Biological Assessment and Essential Fish Habitat Assessment for the Monterey Bay Sanctuary Scenic Trail CA FLAP SCR T5 (1) Santa Cruz County, California



UNITED STATES DEPARTMENT OF COMMERCE National Oceanic and Atmospheric Administration

NATIONAL MARINE FISHERIES SERVICE West Coast Region 777 Sonoma Avenue, Room 325 Santa Rosa, California 95404-4731

March 11, 2020

Refer to NMFS No: WCRO-2020-00224

Wendy Longley Project Manager 12300 West Dakota Avenue, Suite 380 Lakewood, Colorado 80228

Re: Endangered Species Act Section 7(a)(2) Concurrence Letter and Magnuson-Stevens Fishery Conservation and Management Act Essential Fish Habitat Response for the Monterey Bay Sanctuary Scenic Trail (MBSST) in Santa Cruz, California

Dear Ms. Longley:

On February 10, 2020, NOAA's National Marine Fisheries Service (NMFS) received your request for a written concurrence that the Federal Highway Administration, Central Federal Lands Highway Division (FHWA-CFLHD), and the Santa Cruz County Regional Transportation Commission's (RTC) construction of a segment of the proposed Monterey Bay Sanctuary Scenic Trail (MBSST), in Santa Cruz County, California is not likely to adversely affect (NLAA) species listed as threatened or endangered or critical habitats designated under the Endangered Species Act (ESA). This response to your request was prepared by NMFS pursuant to section 7(a)(2) of the ESA, implementing regulations at 50 CFR 402, and agency guidance for preparation of letters of concurrence.

NMFS also reviewed the proposed action for potential effects on essential fish habitat (EFH) designated under the Magnuson-Stevens Fishery Conservation and Management Act (MSA), including conservation measures and any determination made regarding the potential effects of the action. This review was pursuant to section 305(b) of the MSA, implementing regulations at 50 CFR 600.920, and agency guidance for use of the ESA consultation process to complete EFH consultation.

This letter underwent pre-dissemination review using standards for utility, integrity, and objectivity in compliance with applicable guidelines issued under the Data Quality Act (section 515 of the Treasury and General Government Appropriations Act for Fiscal Year 2001, Public Law 106-554). The document will be available within two weeks at NMFS' Environmental Consultation Organizer (ECO) at this link. https://www.fisheries.noaa.gov/resource/tool-app/environmental-consultation-organizer-eco. A complete record of this consultation is on file at the NMFS North-Central California Coast Office in Santa Rosa, California.

Consultation History

FHWA-CFLHD requested technical assistance with NMFS by phone on July 14, 2016, to discuss the threatened or endangered species that may occur in the project vicinity of a trail segment of the



MBSST. FHWA-CFLHD requested informal consultation with NMFS by email on February 10, 2020. On February 21, 2020, NMFS sent a request for additional information to FHWA-CFLHD by email. On February 21, 2020, FHWA-CFLHD sent an email with the additional information requested, which NMFS reviewed for completeness on February 24, 2020. On February 24, 2020, NMFS requested clarification on culvert construction activities and FHWA-CFLHD responded by email on February 25, 2020. On February 25, 2020, NMFS initiated consultation.

Proposed Action and Action Area

The North Coast Rail Trail Project (Project), which is a segment of the MBSST, would construct a new multi-use trail for pedestrians and bicyclists on the coastal side of the existing railroad tracks in Santa Cruz County, California. The Project is located in unincorporated northern Santa Cruz County along the Pacific Ocean coastline. The Project includes a paved path with striping, parallel-unpaved path and/or shoulders, fencing, and parking improvements with trail connections at three locations along the alignment. The trail would extend approximately 7.5 miles parallel to the rail line from the Wilder Ranch State Park parking lot to the Davenport Beach parking area. In addition, the Project would include improvements to the Panther/Yellowbank Beach Parking lot, the Davenport Parking lot and the Bonny Doon parking lot (Figure 1).



Figure 1. North Coast Rail Trail Project

Source: MBSST BA, FHWA-CFLHD 2020

The Project would be constructed predominantly on undeveloped, publicly owned land, with the alignment within or adjacent to the RTC-owned rail corridor and through land owned by the California Department of Parks and Recreation. The entire alignment and three parking areas are in the Coastal Zone and are therefore subject to a California Coastal Commission federal consistency determination under the Coastal Zone Management Act.

Construction activities in this Project include:

Trail Construction. The Project consists of developing an approximately 7.5 mile multi-use trail that would include an asphalt paved path with unpaved shoulders composed of compacted gravel or decomposed granite. In addition, three parking lots along Highway 1 would be improved providing visitor amenities and ADA access, where feasible, to the trail. In some areas where the railroad tracks extend through a rail cut with slopes on either side, the trail would follow the higher grade on the coastal side to minimize cutting into the slope and/or minimize impacts to sensitive resources. These areas, as well as other portions of the trail, would be located on existing farm roads.

The typical trail cross-section would be 16-feet-wide and include:

- 12-foot-wide paved path with striping to separate north and south bound users;
- 2-foot-wide unpaved shoulder on each side;
- safety fencing between the trail and tracks in locations where the rail and trail are on the same grade and there is no vegetated buffer; and
- · fencing in select locations to minimize trespass into active agricultural fields.

To allow continued access for farm equipment in the southern portion of the project, the ocean-side shoulder of the trail will be widened to 19 feet. Preliminary design includes approximately 0.6 miles of widened shoulder in five separate locations.

Bank Stabilization. There are several locations where slope stabilization measures (e.g., a reinforced soil slope or other retaining structure) will be needed. If the existing railway bench is not wide enough to support the trail, it may be widened by cutting or filling the existing slope. Depending on the steepness of the existing slopes and any sensitive resources in the area, natural or reinforced soil fills or other retaining structures will be used in these locations. Where retaining structures are needed, walls may be constructed from: soldier piles with timber lagging, mechanically stabilized earth, or segmental precast concrete wall systems with a façade with architectural treatments. To support the trail widening in steep slopes, reinforced soil slope (RSS) or wire mesh baskets would be used. Planting of native vegetation will occur where walls or embankments can support it. No bank stabilization would occur below the ordinary high water mark of perennial and intermittent streams designated as critical habitat for Central California Coast (CCC) steelhead or Central California Coast (CCC) coho salmon.

Parking Lot Improvements. Trail connections from and improvements to Davenport Beach, Bonny Doon Beach and Panther/Yellowbank Beach parking areas would occur as part of the Project. Paving and striping parking spaces at the currently unpaved Davenport Beach Lot and Panther/Yellowbank Beach Lot are included. Improvements in these parking areas would also include restroom facilities, trash/recycling containers, bike racks, benches and an Americans with Disabilities Act (ADA) accessible path to the trail. The Bonny Doon Beach parking area is paved and the Project would include minor expansion of the paved area to accommodate bike racks and trash/recycling containers. There would be no ADA-compliant access to the path in this location.

Trail Crossings. There are numerous crossing locations over the rail alignment along the 7.5-milelong rail corridor, including 16 that are formal paved or unpaved roads for farm or personal vehicles.

Additionally, there are numerous informal trails used by pedestrian/bicyclists to access the coast and informal roads used by farmers. The Project would establish or retain a total of 17 formal crossings, close 4 existing formal crossings and eliminate 6 informal crossings. The proposed new formal crossings include those located at the three parking lots previously discussed to access the Project trail.

Culvert Installation or Replacement. There are nine locations where the trail would cross an identified drainage. Including several streams that flow underneath Highway 1 and the Project sites through a bridge or culvert. Dense vegetation and/or several feet of elevation separate the stream banks from construction activities. There are several ditches along the existing rail bench where stormwater would surface flow from the new paved trail to the adjacent unpaved pervious areas. To improve drainage along the proposed trail, approximately 30 culverts ranging in size from 18-inch-diameter to 30-inch-diameter will be installed or replaced at locations along or perpendicular to the trail alignment to allow stormwater to pass beneath the trail bed.

Fencing and Gates. The Project would include installation of fencing between the trail and agricultural lands at some locations where a natural barrier does not exist to prevent trail users from entering agricultural land. In areas where a physical barrier exists (i.e., dense vegetation) fencing would not be installed. Where steep slopes are adjacent to the trail, fencing may be installed for safety purposes. Fencing may be installed on the inland side of the trail to separate trail users and the railroad. The fencing will be constructed using posts (4 feet 6 inches in height), and multiple (5-7) smooth wire strands. This type of fence will accommodate wildlife passage.

Trail Amenities. Amenities in the form of benches, bike racks, informational and interpretative signs, restrooms and trash/recycling containers will be installed along the trail. Most of the amenities would be located in the three parking lots, as described above. Rest areas will be placed approximately ½ mile to 1 mile apart depending on terrain and beach access. No restrooms will be located on the trail. There will be no lighting along the trail or at the parking lots. The restroom facilities in the Davenport Beach lot and the Panther/Yellowbank Beach lot will have low-level lighting. There will be no landscaping along the trail or in the parking lots. Areas disturbed by construction activities will be revegetated with native species.

Construction and Equipment Staging and Stockpile Area. Construction and equipment staging and stockpiling will occur on existing disturbed areas within the construction corridor. The existing dirt trail along the rail line may also be used for staging. In general, construction activities for the Project include excavation of material sources, cleaning and grubbing, grading, placement of crushed aggregate base and paved surface, revegetation, installation of signs, and related safety features. Construction activity would generally be within the 16-foot-wide trail alignment, but there could be temporary disturbance within 10 feet of either side of the alignment. In environmentally sensitive areas, construction activities outside the trail corridor will be minimized to the extent feasible.

Utility Relocations and Installations. There are existing gas, electric, telecommunication, water and sanitary sewer utilities in some locations within the rail corridor and in the project vicinity. Project construction may require relocation of some utilities. Furthermore, construction of new utility facilities to service toilets at the Davenport parking area will occur. The CFLHD and the RTC will coordinate with utility providers regarding relocation and final design.

Timing and Duration. Final Project design is likely to be complete in 2020 and construction could begin in 2021. The estimated construction length is approximately 12 months.

Project Avoidance and Minimization Measures (AMMs).

- No in-water work occurs within intermittent or perennial streams.
- Work adjacent to streams shall not occur between November 1 and May 1, unless otherwise approved by NMFS.
- Heavy equipment use in saturated soils will be avoided where and when possible.
- All construction equipment shall show no signs of fuel or oil leaks.
- No construction staging will occur in wetland or riparian habitats.
- Areas disturbed by construction activities will be top-soiled as feasible. Disturbed areas will
 receive seeding with a locally native mix and mulched, or an appropriate erosion control
 blanket.
- Measures will be taken to prevent and contain the discharge of chemicals and hazardous
 materials and trained personnel will be on site to respond immediately as needed.
- Construction shall be limited to daylight hours.
- Equipment washout and fueling areas will be located a minimum of 100 feet from waters, wetlands, or sensitive resources as identified by a qualified biologist. The washout areas will fully contain polluted water and materials for subsequent removal from site.
- Several Best Management Practices (BMPs) on spill prevention and erosion and sediment control will follow the FHWA standard specifications for construction of roads and bridges on Federal Highway Projects as applicable to trail construction

For a complete list of AMMs please refer to the BA (FHWA-CFLHD, 2020) prepared for this Project.

We considered whether the proposed action would cause any other activities and determined that it would cause the following activities. The Project is a segment of the MBSST trail and it is reasonably certain that an extension to this segment will occur to complete the trail alignment. However, this trail segment known as the North Coast Rail Trail, is undergoing a separate consultation process as plans and funding are available now. It is likely that future consultations will be requested for other segments of the trail as funding becomes available to design and build those segments. Therefore, each trail segment beyond this Project will be subject to similar regulatory review and permitting unique to its action area. If permits or funds do not become available for future trail segments to complete the MBSST, this Project will still have independent utility as a recreation trail.

Background and Action Agency's Effects Determination

The FHWA-CFLD determined that the proposed action may affect, but is not likely to adversely affect listed fish species and their critical habitat. This is based on the location and timing of the proposed work, and the effectiveness of the BMPs to prevent and avoid impacts.

Available information indicates the following listed species (Evolutionarily Significant Units [ESU]) or (Distinct Population Segments [DPS]) under the jurisdiction of NMFS may be affected by the proposed project:

Central California Coast (CCC) steelhead (Oncorhynchus mykiss) DPS

Threatened (71 FR 834; January 5, 2006)

Critical habitat (70 FR 52488; September 2, 2005);

Central California Coast (CCC) coho salmon (O. kisutch) ESU

Endangered (70 FR 37160, June 28, 2005)

Critical habitat (64 FR 24049; May 5, 1999).

The life history of steelhead is summarized by NMFS (1996; 2016). The life history of coho salmon in California is summarized by NMFS (1995; 2016a). Both species are anadromous salmonids, spending some time in both freshwater and saltwater. In California coastal streams, adult steelhead migration occurs between December and April, peaking in March and April, while smolt outmigration occurs between January and June, peaking in March through May (Fukushima and Lesh 1998). Adult coho salmon migration in California occurs between November and February, and smolt outmigration occurs between March and June, peaking March through May (Fukushima and Lesh 1998). Based on the AMMs, only juveniles are likely to be present in the action area during near water construction activities (May 1-Oct 31). However, because no in-water work will occur during this project, direct effects to juvenile salmonids are not expected.

Critical habitat for CCC steelhead in the action area includes San Vicente Creek, Liddell Creek, Laguna Creek, Majors Creek, and Baldwin Creek. Critical habitat for CCC coho salmon within the action area includes any accessible reaches of all rivers (including estuarine areas and tributaries). CCC coho salmon have been identified in San Vicente Creek and Laguna Creek (Calfish, 2012). The essential features and/or physical and biological features (PBFs) of critical habitat essential for the conservation of CCC steelhead and CCC coho salmon are those sites and habitat components that support freshwater migration corridors and are free of obstruction and excessive predation. The PBFs also include water quantity and quality conditions and natural cover such as submerged and overhanging large wood, aquatic vegetation, large rocks and boulders, side channels, and undercut banks supporting juvenile and adult mobility and survival.

Regarding EFH, the FHWA-CFLHD has determined that the proposed action may adversely affect EFH. The Project action area is located within an area identified as EFH for various life stages of fish species managed under the Pacific Coast Salmon Fishery Management Plan and the Pacific Coast Groundfish Fishery Management Plan. This determination is based on temporary impacts to water quality and habitat. Therefore, the FHWA-CFLHD requests initiation of EFH consultation pursuant to section 305(b) of the Magnuson-Stevens Fishery Conservation and Management Act, 16 U.S.C. § 1855(b).

ENDANGERED SPECIES ACT

Effects of the Action

Under the ESA, "effects of the action" are all consequences to listed species or critical habitat that are caused by the proposed action, including the consequences of other activities that are caused by the proposed action. A consequence is caused by the proposed action if it would not occur but for the proposed action and it is reasonably certain to occur. Effects of the action may occur later in time and may include consequences occurring outside the immediate area involved in the action (50 CFR 402.02). In our analysis, which describes the effects of the proposed action, we considered 50 CFR

402.17(a) and (b). When evaluating whether the proposed action is not likely to adversely affect listed species or critical habitat, NMFS considers whether the effects are expected to be completely beneficial, insignificant, or discountable. Completely beneficial effects are contemporaneous positive effects without any adverse effects to the species or critical habitat. Insignificant effects relate to the size of the impact and should never reach the scale where take occurs. Discountable effects are those extremely unlikely to occur.

NMFS has evaluated the proposed project for potential adverse effects to ESA-listed salmonids and their designated critical habitat. The effects of the proposed actions are reasonably likely to include: 1) temporary and minor increases in turbidity; 2) potential for construction debris and materials to contaminate streams; and 3) temporary reductions in riparian vegetation.

Temporary and Minor Increases in Turbidity

Construction activities at Project sites may result in disturbance of sediment through equipment access, and construction activities related to trail construction, bank stabilization and culvert repair or replacement. Mobilization of disturbed soils through wind and/or rain events following construction are possible. Instream and near-stream construction activities have been shown to result in temporary increases in turbidity (reviewed in Furniss et al. 1991, Reeves et al. 1991, Spence et al. 1996). Increases in sediment may affect fish in a variety of ways. High concentrations of suspended sediment can disrupt normal feeding behavior and efficiency (Bjornn et al. 1977, Berg and Northcote 1985) and reduce growth rates. Even small pulses of turbid water can cause salmonids to disperse form established territories (Waters 1995), which can displace fish into less suitable habitat and/or increase competition and predation, decreasing survival as a result.

The action area includes adjacent areas 300 feet down gradient of the active work and staging sites to account for potential indirect, water quality effects resulting from construction activities. NMFS anticipates these activities may affect water quality and critical habitat in the action area in the form of small, short-term increases in turbidity during higher flow events during the first winter storms post-construction. All construction activities will occur on terrestrial land buffered from nearby streams that flow under the trail alignment through bridges or culverts. Several feet of elevation and dense vegetation separate the trail alignment and intermittent or perennial streams. There will be no work below the OHWM and no construction activities will take place adjacent to streams between November 1 and May 1 as an additional precaution to avoid impacts to adult and juvenile migration. There are no known spawning grounds in the action area so no risk of sediment deposition that could harm redds or alevins. To minimize mobilization of sediment, erosion control AMMs will be used. Based on the distance between construction activities and critical habitat, the work window, and the AMMs implemented, NMFS expects turbidity effects will be insignificant to ESA-listed salmonids and critical habitat.

Potential Release of Construction Debris or Materials into Streams

Construction operations in, over, and near surface water have the potential to release debris, hydrocarbons, concrete, and similar contaminants into surface waters. Potential construction debris that could result from a project of this type include sediment, asphalt, gravel and construction chemicals. If introduced into the water, this debris could impair water quality by altering the pH, reducing oxygen concentrations, or by introducing toxic materials to the aquatic habitat. These effects have the potential to temporarily degrade habitat and harm exposed fish. However, because

the Project incorporates AMMs and best management practices (BMPs) to address spills and prevent the introduction of materials and debris into streams, the work will done in upland areas, and there is considerable distance and dense vegetation between the activities and the streams, the potential for the Project to degrade water quality and harm ESA-listed salmonids and their critical habitat is extremely unlikely, and therefore discountable.

Temporary Reductions in Riparian Vegetation

Construction of the multi-use trail and associated improvements would result in riparian vegetation removal. Riparian vegetation helps maintain stream habitat conditions necessary for salmonids. Riparian zones and wetland/aquatic vegetation serve important functions in stream ecosystems such as providing shade (Poole and Berman 2001), sediment storage and filtering (Cooper et al. 1987, Mitsch and Gosselink 2000), nutrient inputs (Murphy and Meehan 1991), water quality improvements (Mitsch and Gosselink 2000), channel and stream bank stability (Platts 1991), source of woody debris that creates fish habitat diversity (Bryant 1983, Lisle 1986, Shirvell 1990), and both cover and shelter for fish (Bustard and Narver 1975, Wesche et al. 1987, Murphy and Meehan 1991).

Riparian vegetation removal will occur along the trail construction pathway. Most of the riparian trees removed do not provide cover or biological input into critical habitat streams as they are far from the stream bank. However, removal of vegetation increases erosion rates and may increase sediment transport to streams following construction if there is no restoration of vegetation or stabilization of the disturbed areas with BMPs. Temporary soil stabilization and hydroseeding BMPs would be implemented to stabilize constructed cut and fill slopes along the trail. Due to the abundant riparian vegetation present in the action area, removal of upland riparian trees and shrubs would not present a significant or meaningful loss of riparian habitat. Based on the above, NMFS expects the impacts of riparian vegetation removal to be insignificant to salmonids and their critical habitat.

Conclusion

Based on this analysis, NMFS concurs with FHWA-CFLHD that the proposed action is not likely to adversely affect the subject listed species and designated critical habitats.

Reinitiation of Consultation

Reinitiation of consultation is required and shall be requested by FHWA-CFLHD or by NMFS, where discretionary Federal involvement or control over the action has been retained or is authorized by law and (1) the proposed action causes take; (2) new information reveals effects of the action that may affect listed species or critical habitat in a manner or to an extent not previously considered; (3) the identified action is subsequently modified in a manner that causes an effect to the listed species or critical habitat that was not considered in the written concurrence; or (4) a new species is listed or critical habitat designated that may be affected by the identified action (50 CFR 402.16). This concludes the ESA portion of this consultation.

MAGNUSON-STEVENS FISHERY CONSERVATION AND MANAGEMENT ACT

Under the MSA, this consultation is intended to promote the protection, conservation and enhancement of EFH as necessary to support sustainable fisheries and the managed species'

contribution to a healthy ecosystem. For the purposes of the MSA, EFH means "those waters and substrate necessary to fish for spawning, breeding, feeding, or growth to maturity", and includes the associated physical, chemical, and biological properties that are used by fish (50 CFR 600.10), and "adverse effect" means any impact which reduces either the quality or quantity of EFH (50 CFR 600.910(a)). Adverse effects may include direct, indirect, site-specific or habitat-wide impacts, including individual, cumulative, or synergistic consequences of actions.

NMFS determined the proposed action would adversely affect EFH under the Pacific Coast Salmon FMP and the Pacific Groundfish FMP due to temporary impacts to water quality that may occur as the result of temporary and minor increase in turbidity, potential release of construction debris or materials, and vegetation removal. These effects are analyzed in the ESA section of this letter, and are applicable for this EFH effects analysis because there are no Habitat Areas of Particular Concern under the Groundfish FMPs located in the Action Area for this proposed project. This project includes best management practices and minimization measures described above that are anticipated to avoid and minimize potential impacts to EFH. In addition, the effects described above are minor and temporary, therefore, NMFS has no EFH Conservation Recommendations to offer at this time that would further reduce impacts to EFH.

The FHWA-CFLHD must reinitiate EFH consultation with NMFS if the proposed action is substantially revised in a way that may adversely affect EFH, or if new information becomes available that would affect the conclusions of this EFH consultation (50 CFS 600.920(1)). This concludes the MSA portion of this consultation.

Please direct questions regarding this letter to Yvette Redler-Medina, Central Coast Office in Santa Cruz, California at (831) 460-7564 or by email at Yvette.Redler-Medina@noaa.gov.

Sincerely,

A. Inghem Amanda Ingham Central Coast Branch Chief

North-Central Coast Office

cc: Thomas Parker, FHWA-CFLHD, Lakewood, CO, Thomas.W.Parker@dot.gov Copy to ARN File # 151422WCR2020SR00039

REFERENCES

Berg, I., and Northcote, T.G. (1985) Changes in Territorial, Gill-Flaring and Feeding Behavior in Juvenile Coho Salmon (*Oncorhymus kisutch*) Following Short-Term Pulses of Suspended Sediments. Canadian Journal of Fisheries and Aquatic Sciences, 42, 1410-1417.

Bjornn, T.C., and D.W. Reiser (1991). Habitat requirements of salmonids in W.R. Meehan (ed.), Influence of forest and rangeland management on salmonids fishes and their habitats. Special Publication 19. Bethesda, MD: American Fisheries Society.

- Bryant, M.D. 1983. The role and management of woody debris in west coast salmonid nursery streams. North American Journal of Fisheries Management 3:322-330.
- Bustard, D.R., and D.W. Narver. 1975. Aspects of the winter ecology of juvenile coho salmon (*Oncorhynchus kisutch*) and steelhead trout (*Salmo gairdneri*). Journal of the Fisheries Research Board of Canada 32(5):667-680.
- Calfish. 2012. Coho Distribution Geospatial Data, Available at: http://www.calfish.org/ DataandMaps/CalFishDataDownloads/tabid/93/Default.aspx: Erice Haney, Tom Christy, Steven Goldman, Jim Hotchkiss CDFG, Connie Shannon PSMFC.
- Cooper J.R., J.W. Gilliam, R.B. Daniels, and W.P. Robarge (1987). Riparian areas as filters for agricultural sediment. Soil Science Society of America Journal. 51:416–420.
- FHWA-CFLHD (2020) Biological Assessment and Essential Fish Habitat Assessment for Monterey Bay Sanctuary Scenic Trail, USDOT, FHWA- Central Federal Lands Highway Division, January 2020
- Fukushima, L., and E. W. Lesh. 1998. Adult and juvenile anadromous salmonid migration timing in California streams. California Department of Fish and Game 84(3):133-145.
- Furniss, M.J., T.D. Roelofs, and C.S. Lee (1991). Road construction and maintenance. Pages 297-323 in W. R. Meehan (ed.). Influences of Forest and Rangeland Management on Salmonid Fishes and their Habitats. American Fisheries Society Special Publication 19.
- Lisle, T.E. 1986. Effects of woody debris on anadromous salmonid habitat, Prince of Wales Island, Southeast Alaska. North American Journal of Fisheries Management 6:538-550.
- Mitsch, William J., and James G. Gosselink. 2000. The value of wetlands: importance of scale and landscape setting, Ecological Economics, Volume 35, Issue 1: 25-36NMFS (National Marine Fisheries Service). 1995. Status review of coho salmon from Washington, Oregon, and California. U.S. Department Of Commerce, NOAA Technical Memorandum, NMFS-NWFSC-24.
- Murphy, M.L., and W.R. Meehan. 1991. Stream Ecosystems. Pages 17–46 in: W.R. Meehan (ed.), Influences of Forest and Rangeland Management on Salmonid Fishes and their Habitats, American Fisheries Society, Bethesda, MD, Special Publication 19.
- NMFS (National Marine Fisheries Service). 1996. Status review of West Coast steelhead from Washington, Idaho, Oregon, and California. National Marine Fisheries Service, Northwest Fisheries Science Center and Southwest Region Protected Resources Division, NOAA Technical Memorandum, NMFS-NWFSC-27.
- NMFS (National Marine Fisheries Service). 2016. 2016 5-Year Review: Summary & Evaluation of Central California Coast Steelhead, National Marine Fisheries Service, West Coast Region, North Central-Coast Office, Santa Rosa, California.

- NMFS (National Marine Fisheries Service). 2016a. 5-Year Status Review: Summary & Evaluation of Central California Coast Coho Salmon, National Marine Fisheries Service, West Coast Region, Southwest Fisheries Science Center, and Northwest Fisheries Science Center.
- Platts, W.S. 1991. Livestock grazing. In: Influence of forest and rangeland management on Salmonid fishes and their habitats. American Fisheries Society, Special Publication 19:389-423.
- Poole, G.C., and C.H. Berman (2001). An ecological perspective on in-stream temperature: natural heat dynamics and mechanisms of human-caused thermal degradation. Environmental Management 27: 787-802.
- Reeves, G.H., J.D. Hall, T.D. Roelofs, T.L. Hickman, and C.O. Baker (1991). Rehabilitating and modifying stream habitats. In W.R. Meehan (ed.) Influences of Forest and Rangeland Management on Salmonid Fishes and their Habitats. American Fisheries Society Special Publication 19: 519-557.
- Shirvell, C.S. 1990. Role of instream rootwads as juvenile coho salmon and steelhead trout cover habitat under varying streamflows. Canadian Journal of Fisheries and Aquatic Sciences 47:852-860.
- Spence, B.C., G.A. Lomnicky, R.M. Hughes, and R.P. Novitzki (1996). An ecosystem approach to salmonid conservation. TR-4501-96-6057. ManTech Environmental Research Services, Inc. Report prepared for National Marine Fisheries Service, Portland, Oregon.
- Waters, Thomas F. 1995. Sediment in Streams. Sources, Biological Effects, and Control. American Fisheries Society Monograph 7. American Fisheries Society, Bethesda, Maryland.
- Wesche, T.A., C.M. Goertler, and C.B. Frye. 1987. Contribution of Riparian Vegetation to Trout Cover in Small Streams. North American Journal of Fisheries Management 7:151-153.



Central Federal Lands Highway Division

February 10, 2020

12300 West Dakota Avenue Suite 380 Lakewood, CO 80228 Office: 720-963-3394 Fax: 720-963-3596 wendy.longley@dot.gov

> In Reply Refer To: HFPM-16

Leilani Takano, Assistant Field Supervisor U.S. Fish and Wildlife Service Ventura Fish and Wildlife Office, North Coast Division 2493 Portola Road, Suite B Ventura, CA 93003

Re: Section 7 Consultation for Monterey Bay Sanctuary Scenic Trail CA FLAP SCR T5 (1) Santa Cruz County, California

Dear Ms. Takano:

The Federal Highway Administration, Central Federal Lands Highway Division (FHWA-CFLHD), and the Santa Cruz County Regional Transportation Commission (SCCRTC) are proposing the construction of a segment of the proposed Monterey Bay Sanctuary Scenic Trail (MBSST), in Santa Cruz County, California (CA). The proposed project consists of construction of 7.4 miles of new multi-use trail for pedestrians and bicyclists north of Santa Cruz, CA that would run parallel to an existing rail line. The proposed trail would begin at Davenport, CA and proceed south to its terminus at the Wilder Ranch State Park parking area. In addition, the proposed project would include improvements to the Yellowbank Beach Parking lot and the Davenport Parking lots. Pedestrian access to the trail from a third parking lot, the Bonny Doon parking area would also be improved (see Figure 1).

The enclosed biological assessment (BA) addresses potential project impacts on federally listed threatened and endangered species, including the endangered California red legged frog (Rana draytonii), and the San Francisco Garter Snake (Thamnophis sirtalis tetrataenia). The BA concludes the following:

- The California red legged frog are likely to occur in the action area because suitable habitat and past occupation of habitats have been documented. Because the proposed project has the potential to result in take to CRLFs, it is anticipated that the project may affect, and is likely to adversely affect the CRLF. Based on the scope of the proposed project, permanent and temporary impacts to CRLF critical habitat are unavoidable. Implementation of mitigation and minimization measures reduce the severity of these impacts. Because the project would permanently and temporarily affect physical and biological features of CRLF critical habitat, it is anticipated that the project may affect, and is likely to adversely affect CRLF critical habitat.
- The San Francisco Garter Snake are unlikely to occur in the action area however suitable
 habitat is present and the species has been documented north of the action area. Based on
 the available information, it is inferred that the likelihood of occurrence for the SFGS in
 the action area is low and consequently, potential effects to the SFGS are considered to be

discountable. As a result, it is anticipated that the project may affect, but is not likely to adversely affect the SFGS.

To comply with Section 7(a) of the Endangered Species Act of 1973, as amended (16 U.S.C. 1531 et seq.)(ESA), FHWA is requesting formal consultation with the U.S. Fish and Wildlife Service on the California red legged frog and San Francisco garter snake.

In parallel, FHWA is also requesting consultation with the National Marine Fisheries Service for the marine listed species and Essential Fish Habitat.

If you require further information or have questions, please contact Timberly Belish, Environmental Protection Specialist, by email at timberley.belish@dot.gov or by phone at (720) 963-3683. We appreciate your assistance with this project.

Sincerely

Wendy Longley Project Manager

Enclosure:

Biological Assessment and Essential Fish Habitat Assessment for the Monterey Bay Sanctuary Scenic Trail CA FLAP SCR T5 (1) Santa Cruz County, California

APPENDIX B

AVOIDANCE, MINIMIZATION AND MITIGATION MEASURES



1.1 Avoidance, Minimization, and Mitigation Measures

The following table summarizes the mitigation measures for each resource identified in the Environmental Assessment for the North Coast Rail Trail Project. The table also identifies the timing of the mitigation measures and the responsible agency or party. The measures identified are consistent with those identified in the NCRT EIR (RTC 2019) with annotations where appropriate that measures will be finalized in coordination with state and federal regulators when obtaining permits. Mitigation Measure BIO-8(b): Construct a Boardwalk in Coastal Dune Habitat, identified to protect dune habitat within the Project corridor, has been removed since certification of the EIR in March 2019. Subsequent design iterations have resulted in realignment of the Proposed Project trail alignment which would result in avoidance of sensitive dune habitat and has therefore negated the need to construct a boardwalk through dune habitat.

Table 3.13-1 Avoidance, Mitigation, and Minimization Measures

MITIGATION MEASURE	Implementation Timing	Responsible Agency or Party
Aesthetics and Visual Resources		
MM AES-3. Minimize Artificial Appearance of Coastal Armoring. At the eroding coastal bluff near Davenport, armoring to stabilize the base of the slope shall be designed to minimize its artificial appearance. The color and texture of armoring materials shall be visually compatible with the appearance of the surrounding coastal bluff. These design features shall be included in the final plan set prior to the initiation of construction.	Prior to and during construction	CFL and RTC
Agricultural Resources MM AG-1. Implement Agricultural Land Conservation Measures (Optional Measure)	Prior to	RTC
Prior to issuance of any grading permits, the RTC shall provide that for every 1.0 acre of FMMP Important Farmland (Prime Farmland, Unique Farmland, and Farmland of Statewide Importance) in the Project corridor that is permanently converted from active agriculture to non-agricultural use as a result of trail development, 1.0 acre of land of comparable agricultural productivity shall be preserved in perpetuity. Said 1:1 mitigation shall be satisfied through one or more of the following: a. Granting a perpetual conservation easement(s), deed restriction(s), or other farmland conservation mechanism(s) to the County or qualifying land management entity, ¹ such as the Land Trust of Santa Cruz County, for the purpose of permanently preserving agricultural land. The required easement(s) area or deed restriction(s) shall, therefore, total a minimum of 1.4 acres of FMMP Important Farmland. The land covered by said off-site easement(s) or deed restriction(s) shall be located in Santa Cruz County.	Prior to construction	
b. Making an in-lieu payment to a qualifying entity, such as the Land Trust of Santa Cruz County, to be applied toward the future purchase of a minimum of 1.4 acres of FMMP Important Farmland in Santa Cruz County, together with an endowment amount as may be required. The payment amount shall be determined by the qualifying entity or a licensed appraiser.		
 c. Making an in-lieu payment to a qualifying entity, such as the Land Trust of Santa Cruz County, to be applied toward a future perpetual conservation easement, deed restriction, or other farmland conservation mechanism to preserve a minimum of 1.4 acres of FMMP Important Farmland in Santa Cruz County. The amount of the payment shall be equal to 110 percent of the amount determined by the qualifying entity or a licensed appraiser. d. Any combination of the above. 		
MM AG-3(a). Implement Measures to Reduce Construction-Related Conflicts with Agricultural Operations The following measures shall be implemented during construction to reduce potential conflicts between construction-	Prior to and during construction	CFL and RTC

¹ A qualifying entity would be an incorporated land conservancy that has demonstrable ability to purchase, hold, and manage agricultural conservation easements and that possesses accreditation from the Land Trust Alliance.

MITIGATION MEASURE	Implementation Timing	Responsible Agency or Party
related activities and agricultural operations:		
 Staging areas shall not be placed in or directly adjacent to active agricultural areas and access to staging areas shall not block or inhibit access to existing farmland or farm access roads 		
 Where feasible, construction adjacent to agricultural areas shall not occur during peak harvest periods, typically in the fall months 		
When construction activities must occur during agricultural harvest (for example, to avoid nesting bird season), reasonable access to farmland, as determined by the CFL or RTC in consultation with the North Coast Farmers, shall be maintained; while precise timing cannot be specified, CFL and RTC would endeavor to consult with the Farmers as early as feasible in the development of the construction schedule		
■ The construction contractor shall designate a contact for construction-related complaints. Contact information shall be provided to agricultural operators adjacent to the rail line, and shall be posted at construction staging areas. The contractor shall respond to complaints in a timely manner		
These measures shall be included in final design plans and implemented by the construction contractor. The RTC or its designee shall review plans to confirm inclusion of these measures and conduct spot-check monitoring during construction to ensure compliance.		
MM AG-3(b). Install No Trespassing Signs Prior to Operation	Prior to public use	RTC and CFL
Signs clearly indicating "No Trespassing" shall be installed at key locations, to be identified by the RTC or CFL in consultation with the North Coast Farmers. The signs shall specify the legal ramifications for trespassing on adjacent properties. The Trail Manager shall be responsible for ensuring the signs are properly maintained and shall replace signs when they are removed or damaged such that they are no longer legible.	·	
MM AG-3(c). Regularly Remove Solid Waste and Litter during Operation Once the trail is open for public use, the Trail Manager shall ensure that solid waste is collected from each of the 23 proposed trash receptacles twice-weekly, or more often as needed to ensure that the trash and recycling receptacles located along the trail and in the three parking lots do not overflow. The frequency shall be determined by the Trail Manager and may vary seasonally, with more frequent collection in the summer months when the trail is busy. Trash/recycling receptacles located in the parking lots may require more frequent collection than the receptacles along the trail alignment. The Trail Manager shall be responsible as well for collecting litter along the trail. If litter leaves the trail ROW, the Trail Operator shall ensure that the litter in the vicinity of the trail that is reasonably attributed to trail use is removed within a reasonable time frame. Access to agricultural fields for the purpose of litter removal shall be coordinated with on-site agricultural operators, taking into account pesticide/fumigant restrictions and the goal of minimizing soil compaction or direct contact with crops. The Trail Manager shall not enter adjacent agricultural fields without express permission by the agricultural operator. All solid waste and recyclable materials shall be properly disposed. Additionally, the Trail Manager shall identify garbage, feces, and trampling associated with human activity, including homeless/transient encampments, and report such activity to the County Sheriff and State Parks.	Post construction	RTC and/or designated trail manager

MITIGATION MEASURE	Implementation Timing	Responsible Agency or Party
 MM AG-3(d). Post Notices to Promote Food Safety Prior to Operation Prior to the trail opening for public use, the RTC shall post notices of ongoing agricultural activities along the trail alignment, at least every mile, in addition to posting notices at the trail entrances. The location of the notices posted along the trail shall be identified by the RTC in consultation with the North Coast Farmers. The following information shall be added to the notices, at minimum: A reminder that dogs and horses are prohibited on the trail, consistent with State Parks regulations. Notice that trail users are required to use restroom facilities in consideration of food hygiene issues on adjacent agricultural lands, and provide the location of the restroom facilities at the Davenport Beach, Panther/Yellowbank Beach, and Wilder Ranch parking lots. 	Prior to public use	RTC and/or designated trail manager
MM AG-3(e). Install Agricultural Interpretive Exhibits prior to Operation. Prior to the trail opening for public use, agricultural interpretive exhibits shall be installed at key locations along the trail to highlight specifically the importance of agriculture in the North Coast area, consistent with MBSST Master Plan Design Guidelines. The signs shall be intended to educate trail users about the history of North Coast agriculture, typical agricultural practices, and other information determined appropriate in consultation with the North Coast Farmers. The displays shall explain that not all materials applied in nearby agricultural fields are pesticides, but rather may be fertilizers or soil amendments. At least five exhibits shall be placed along the trail in proximity to agricultural operations, and shall be installed in coordination and compatible with other interpretative information (e.g., Sanctuary/coastal education signage).	Prior to public use	CFL and RTC
MM AG-4(a). Relocate Farm Utilities Affected by Trail Construction The RTC and CFL shall be responsible for the actual and reasonable costs to disconnect, dismantle, remove, reassemble, and reinstall agricultural utilities and infrastructure (including, but not limited to, irrigation system components, farm access roads, and power supplies) which was installed originally pursuant to legal entitlements to occupy or use the affected land (e.g., leases, contracts, agreements) in or immediately adjacent to the trail ROW. RTC maintains the right to decommission and/or cap unidentified utilities on rail ROW. Utilities shall be relocated in a timely manner to avoid service disruptions.	Prior to construction	RTC and CFL
 MM AG-4(b). Design and Maintain Trail Crossings to Accommodate Farm Equipment and Restrict Access Trail crossings shall be designed to accommodate farm equipment. This shall include the following: Crossings shall accommodate farm equipment measuring 19-foot in width, and shall be paved with a surface that can withstand tractor grousers Pending consultation with the California Coastal Commission, gates may be installed at entrances some crossings to prevent access to farmlands by trail users. The gates could include lock system to ensure access by agricultural operators, the Trail Manager, State Parks personnel, and emergency first responders The Trail Manager shall be responsible for clearing excessive soil, mud, and other debris carried onto the trail by farm vehicles, as needed to ensure safe crossing by pedestrians and bicyclists 	After construction of trail crossings	CFL, RTC, and/or Designated Trail Manager

MITIGATION MEASURE	Implementation Timing	Responsible Agency or Party
MM AG-5. Establish Pesticide Spray Notification Procedures and Install Temporary Warning Signage along Trail. The RTC shall establish notification procedures whereby agricultural operators adjacent to the Project alignment notify the Trail Manager at least 24 hours prior to application of pesticides of primary concern within 100 feet of the trail. The Trail Manager shall develop the list of pesticides of primary concern in consultation with the Agricultural Commissioner and shall include on the list those pesticides most likely to impact public health. The Trail Manager shall update the list annually based on PURs, latest state and federal pesticide regulations, and Agricultural Commissioner recommendations. Upon notification, the Trail Manager or their designee shall place temporary signage on the trail in the vicinity of pesticide application. The signs shall be placed in a location highly visible to trail users, and shall indicate the type of pesticide being applied, the duration of application activities, the potential health hazards associated with exposure to the pesticide, and that trail users enter at their own risk. The notice shall additionally include the web address to the National Pesticide Information Center (http://npic.orst.edu/).	Prior to public use Temporary notices posted within 24- hours of notification of application of pesticide of primary concern.	RTC and/or Designated Trail Manager
Biological Resources		
 MM BIO-2. Conduct Biological Monitoring for California Red-Legged Frog (CRLF) and Other Sensitive Wildlife Species CFL and their construction contractor shall conduct construction monitoring for California red-legged frog (CRLF) and other sensitive wildlife species, as agreed to with USFWS and CDFW, and may include the following: Prior to initiation of construction activities, a USFWS- and CDFW-approved biologist shall prepare a construction monitoring plan that identifies all areas to be protected with exclusion fencing on a 1:1500 scale map (or similar scale determined to be practicable), and all areas requiring monitoring by a USFWS- and CDFW-approved biologist or trained construction monitor. Prior to initiation of construction activities, a USFWS- and CDFW-approved biologist shall conduct an environmental training for all construction personnel. The training shall include a description of CRLF and its habitat, and measures to protect CRLF, and other sensitive wildlife species known or with potential to occur in the Project alignments and surroundings (sensitive fish species, potential Santa Cruz black salamander and western pond turtle, sensitive and native nesting bird species, potential roosting bats species, and San Francisco dusky-footed woodrat). Prior to initiation of construction activities, the construction contractor shall install exclusion fencing (solid silt fencing) in specified areas along the project boundaries, 2.0 feet below grade and 3.0 feet above grade, with wooden stakes at intervals of not more than 5.0 feet. The fence shall be maintained in working order for the duration of construction activities. The USFWS-approved biologist shall inspect the fence daily and notify the construction foreman when fence maintenance is required. The fence shall allow for wildlife passage across the alignment at intervals to be determined in conjunction with USFWS and CDFW. <l< td=""><td>Prior to and during construction</td><td>CFL and RTC</td></l<>	Prior to and during construction	CFL and RTC

MITIGATION MEASURE	Implementation Timing	Responsible Agency or Party
 The USFWS- and CDFW-approved biologist shall be present on-site, to monitor all ground disturbing activities, (including vegetation removal, grading, and exclusion fence installation and removal and for all construction activities located in or near aquatic breeding and non-breeding habitats including stock ponds, creeks and drainages, riparian habitat, and palustrine and ditch wetland features) for CRLF and amphibians that may be found within vegetation or sediment. Any vegetation removed shall be placed directly into a disposal vehicle. Vegetation shall not be piled on the ground unless later transferred, piece by piece, under the direct supervision of a USFWS- and CDFW-approved biologist. Once these activities have been completed, the approved biologist or construction monitor shall conduct daily morning inspections of the work area prior to daily construction initiation. The biologist shall check underneath any vehicle or heavy equipment that is planned to be moved within the construction site for CRLF and amphibians. The USFWS- and CDFW-approved biologist shall train a designated construction monitor who shall oversee implementation of all protective mitigation measures when the USFWS-approved biologist is not present. This representative shall be trained in the identification of special-status amphibians. This representative shall not have the authority to handle special status species. FHWA construction operations engineer shall have the authority to stop work that may result in the take of a special status species at the request of UFWS- and CDFW-approved biologist and construction monitor. At the end of each work day, excavations shall be secured with a cover (preferably) or a ramp to prevent wildlife entrapment. All trenches, pipes, culverts or similar structures shall be inspected for animals prior to burying, capping, moving, or filling. USFWS- and CDFW-approved biologist shall remove invasive aquatic species		
MM BIO-4. Conduct Breeding Bird Survey and Identify Protective Buffers prior to Construction The avian breeding season occurs between February 1 and September 15. If feasible, vegetation and tree removal activities shall occur between September 15 and November 1 to avoid impacts to breeding birds and other sensitive biological resources, consistent with the preferred construction windows identified in Mitigation Measure BIO-8(d). If Project activities are initiated during breeding bird season (between February 1 and September 15) or if construction activities lapse for a period of two weeks or more, a qualified wildlife biologist shall conduct avian breeding surveys and identify protective measures prior to initiating and/or resuming construction. If the biologist identifies breeding birds utilizing the trail alignment and surrounding area, the biologist, in consultation with USFWS and/or CDFW, shall establish buffers appropriate to the observed nesting species to protect nesting activities from disturbance, based on standard protocols such as those outlined in the Nesting Bird Management Plan (PG&E 2015). Sensitive bird species that are known to nest adjacent to the trail alignments (northern harrier, American peregrine falcon, western snowy plover) shall be given special consideration.	Prior to and during construction	CFL and RTC
MM BIO-5. Implement Measures to Protect Roosting Bats during Construction Bat maternity roosting occurs typically between May 1 and September 1, and winter hibernacula (shelter occupied during the winter by a dormant animal) for many bat species are found between November 1 and February 15. If feasible, the	Prior to construction	CFL and RTC

MITIGATION MEASURE	Implementation Timing	Responsible Agency or Party
construction contractor shall conduct limbing/tree removal operations between September 15 and November 1 to avoid bat maternity roosts and winter hibernacula, as well as other sensitive biological resources. These dates are consistent with the preferred construction windows identified in Mitigation Measure BIO-1(a). To avoid impacts to resident roosting bats, a qualified biologist shall conduct a pre-construction survey for bats prior to		
trimming, limbing, or tree removal during all months as follows:		
A qualified biologist shall determine if bats are utilizing the site for roosting. For any trees/snags that could provide roosting space for cavity or foliage-roosting bats, the trees/snags and foliage shall be thoroughly evaluated to determine if bats are present. Visual inspection, trapping, and/or acoustic surveys shall be utilized as initial techniques. If roosting bats are found, the biologist shall develop and implement acceptable passive exclusion methods in coordination with or based on CDFW recommendations. If feasible, exclusion shall take place during the appropriate windows (February 15-May 1 or September 1-October 15) to avoid harming bat maternity roosts and/or winter hibernacula (authorization from CDFW is required to evict winter hibernacula for bats).		
• If established maternity colonies are found, a minimum 500-foot buffer shall be established around the colony to protect pre-volant young from construction noise until the young can fly; or implement other measures acceptable to CDFW.		
• If a tree is determined not to be an active roost site for cavity-roosting bats, it may be immediately limbed or removed as follows:		
To avoid harming potential foliage roosting bats, limbs shall be lowered, inspected for bats by a bat biologist, and chipped immediately or moved to a dump site. Alternately, limbs may be lowered and left on the ground until the following day, when they can be chipped or moved to a dump site. No logs or tree sections shall be dropped on downed limbs or limb piles that have not been in place since the previous day.		
If the tree is not limbed or removed within four days of the survey, the survey efforts shall be repeated.		
MM BIO-6. Implement Dusky-Footed Woodrat Protection Measures During Construction Prior to construction, a qualified biologist shall conduct a preconstruction survey for woodrat houses, and clearly flag all houses within the construction impact area and immediate surroundings.	Prior to construction	CFL and RTC
The construction contractor shall avoid woodrat houses to the extent feasible by installing a minimum 10-foot (preferably 25-foot) buffer with silt fencing or other material that shall prohibit encroachment. If this buffer and avoidance is not feasible, the qualified biologist shall allow encroachment into the buffer, but preserve microhabitat conditions such as shade, cover and adjacent food sources.		
Additionally, if avoidance is not possible, a qualified biologist shall develop and implement a Woodrat Relocation Plan. The plan shall be developed in consultation with CDFW (and review by CCC and California State Parks) and may include:		
Step 1. Live Trapping. Trapping efforts shall not take place during low night temperatures (below 40 degrees Fahrenheit), inclement or extreme weather conditions. To reduce affects to vulnerable young during their breeding season, work shall be scheduled between August 1 and October 30.		
Step 2. Dismantling. For occupied houses, the existing woodrat house shall be dismantled and the woody debris, including cached food and nesting material, carried to the nearest suitable relocation site outside the Project footprint and used to		

MITIGATION MEASURE	Implementation Timing	Responsible Agency or Party
build an artificial shelter. If no San Francisco ducky-footed woodrats are captured at a given house, it shall be dismantled by hand to ground level, and the woody debris spread to reduce rebuilding.		
Step 3. Artificial Shelter Location and Installation. Sites for artificial shelters shall be located in proximity to the original house location and no closer than 20 feet from existing woodrat houses and other artificial shelters. Choose the best		
available microhabitat, ideally in a location with sun and shade and if possible under the same species of tree or shrub as was present at the original house location. Relocation sites shall contain biologically-suitable habitat features (e.g. stands of poison oak, coast live oaks, and dense native brush).		
Step 4. Release of San Francisco Dusky-footed Woodrat. The occupied live-trap shall be placed against the entrance to the artificial shelter, opened, and the woodrat allowed to enter, ideally on its own accord. After the individual enters, the entrance shall be loosely but completely plugged with dirt and leaf duff to encourage it to stay, at least for the short-term.		
Step 5. Monitoring. Monitoring shall be conducted for 30 days after relocation is completed and include infrared and motion activated cameras and an occupancy assessment.		
Step 6. Safety Measures. Human exposure to woodrats and possible diseases carried by woodrats shall be minimized.		
Step 5. Reporting. A report on San Francisco dusky-footed woodrat nest monitoring shall be provided to CDFW, CCC, and California State Parks within 30 days following the end of the monitoring period and shall include the methods and results of trapping and relocation, occupancy determinations, and discussion of any remedies that may be needed.		
MM BIO-8(a). Minimize Construction in Sensitive Habitats	During	CFL and RTC
 To the extent feasible, all trail construction activities, including access routes, staging areas, stockpile areas, and equipment maintenance are to be located outside of the limits of mapped sensitive habitats. Sensitive habitat areas shall be mapped by a qualified biologist and clearly shown on construction plans. Temporary fencing (e.g., silt fencing) shall be installed at the outermost edge sensitive habitats and shall not be disturbed except as required for trail construction. Vegetation removal shall be limited to the minimum extent necessary to achieve project objectives. Mature trees will be retained wherever feasible and limbing of trees and shrubs in coastal scrub, arroyo willow scrub and riparian forest, and coast live oak woodland should be favored in lieu of removal. When possible, during construction stumps and burls of native vegetation shall be retained to allow for re-sprouting following project completion. Arroyo willow riparian forest impacted by slope stabilization activities shall be minimized to the maximum extent feasible. Construction of retaining walls, slope contouring, and other stabilization techniques shall be limited to the footprint of the required work area. Silt fencing and other erosion control measures shall be placed immediately downslope to prevent sediments and debris from entering stream courses and degrading water quality. Bioengineering techniques (e.g. low crib walls, vegetation planting) shall be used as a slope stabilization approach, when feasible. Limbing and removal of coast live oak trees located in coast live oak forest habitat shall be minimized to maintain canopy cover, nesting and roosting habitat for bird and bat species, and understory habitat for wildlife, including woodrats and other small mammals. Wherever feasible, CFL and RTC shall implement design options to avoid construction activities in sensitive habitats by 	construction	

MITIGATION MEASURE	Implementation Timing	Responsible Agency or Party
Bonny Doon Beach (identified in Section 2.1.4, <i>Project Construction</i>), and shifting the trail alignment on the farm road coastward to avoid sensitive habitats.		
MM BIO-8(c). Develop Project-specific Biological Resources Mitigation and Management Plan for Impacts to Biological Resources Resulting from Trail Construction and Operation A qualified (USFWS- and CDFW-approved) biologist shall prepare a Project-specific Biological Resources Mitigation and Management Plan (MMP) to compensate for direct and indirect impacts to sensitive habitats, including ESHA, and other sensitive biological resources resulting from trail construction and operation. The MMP shall compensate for permanent loss of sensitive habitats, through the creation, restoration, and enhancement of in-kind sensitive habitat, as close to impacted areas as possible within the study area, or on suitable State Parks lands immediately coastward of the alignment in consultation with State Parks. To protect against the loss of ecological functions and values, compensatory mitigation shall re-create the following features of existing sensitive habitat that would be impacted by the Proposed Project: habitat mosaic, edge habitats, and proximity to wetlands and other waters. A portion of compensatory mitigation shall re-create the linear aspect and provision for wildlife dispersal of existing habitats, where these features are potentially lost as a result of the Proposed Project. This feature shall be designed to protect against fragmentation of remaining habitat patches adjacent to the rail bed. In addition, the Biological Resources MMP shall include the following: Description of the trail alignment including acreage of temporary and permanent impacts to coastal scrub, arroyo willow scrub, arroyo willow riparian forest, coast live oak forest, and coastal dune habitats, including the number and	Prior to and during construction	CFL and RTC
 type of trees slated for removal. Acreage of temporary and permanent impacts to CRLF breeding and non-breeding aquatic habitat, upland, and dispersal habitat. Ecological functions and values assessment of sensitive habitats, including CRLF habitat to determine suitable mitigation ratios (at a minimum, no-net-loss) in consultation with USFWS, CDFW, and CCC. Goals of compensatory mitigation, including types and areas of sensitive habitat to be created, restored, and/or enhanced; number and type of trees to be replaced, specific functions and values of mitigation habitat types, mitigation ratios (created/restored/enhanced: impacted), and performance criteria, including: Conservation of functions and values of CRLF critical habitat (including breeding and non-breeding aquatic habitat features, safe movement and dispersal between aquatic features and upland and dispersal habitat that meet the criteria for primary constituent elements for CRLF); Conservation of edge habitats; Conservation of functions and values for wildlife movement including habitat mosaics, links between creeks and safe passage across the proposed alignment, with perennial water sources, diverse food sources, cover, and shelter. Such compensatory mitigation must occur as close to impacted areas as feasible and result in no-net-loss (minimum 1:1 replacement ratio) of sensitive habitat types, or their functions and values. 		

MI	TIGATION MEASURE	Implementation Timing	Responsible Agency or Party
•	Location and acreage of sensitive habitat, including CRLF habitat, mitigation areas including ownership status, and existing functions and values of restored and/or enhanced sensitive habitats.		
•	Detailed sensitive habitat creation and/or restoration construction and planting techniques.		
•	Description and design of habitat requirements for sensitive wildlife known to occur in the study area and immediate surroundings (including CRLF, potential Santa Cruz black salamander, western pond turtle, western snowy plover, northern harrier, American peregrine falcon, native nesting bird species, potential roosting bat species, and San Francisco dusky-footed woodrat)		
•	Maintenance activities during the monitoring period including replanting native vegetation found within similar habitats within the same watershed and weed removal that avoid take of CRLF and other sensitive wildlife species. Trail maintenance activities would employ hand-tools only. The use of pesticides or herbicides would be prohibited.		
•	Strategies to protect remaining sensitive habitats along the trail corridor and surroundings from direct and indirect impacts from trail users and illegal camping, such as: (strategies may include		
	o split-rail and wire fencing,		
	 interpretive signage including specific information about sensitive habitats and species and "leave no trace" content, and 		
	 green fencing (dense vegetative buffers consisting of plant species that deter human passage such as poison oak, Pacific blackberry, and stinging nettle), and 		
	 linear replacement wetlands (see Mitigation Measure BIO-9[b]) of sufficient width (e.g., greater than 6 feet) and depth (e.g., greater than 2.5 feet) to deter crossing. 		
•	Strategies to protect wildlife movement, both across and along the trail corridor, supported by complex and mature sensitive habitat mosaics, including perennial water sources.		
•	Consideration of experience-based management approaches, the science of recreation ecology, and social carrying capacity analysis ² in the development of this MMP.		
•	Long-term quantitative and qualitative monitoring and reporting, including consideration of carrying capacity analysis and alternative approaches, and documenting the ability to meet or surpass performance criteria.		
•	Adaptive management strategies to:		
	o identify shortcomings in meeting performance standards;		
	o ensure long-term viability of existing, enhanced, restored, and/or newly-created sensitive biological resources;		

² Garrigos Simon, F.J., Y. Narangajavana, and D. Palacios Marques. 2004. Carrying capacity in the tourism industry: a case study of Hengistbury Head. Tourism Management 25(2): 275-283; Knight, Richard L., and Kevin J. Gutzwiller, editors. 1995. Wildlife and recreationists: Coexistence through management and research. Washington, D.C: Island Pres; Leung, Yu-Fai and Jeffrey L. Marion. 2000. Recreation Impacts and Management in Wilderness: A State-of-Knowledge Review. U.S. Department of Agriculture, Forest Service Proceedings RMRS-P-15-VOL-5. Washington, DC 2000; *Manfredo*, Michael J., and Richard A. *Larson. 1993*. Managing for wildlife viewing recreation experiences: an application in Colorado. Wildlife Society Bulletin 21:226–236; Manning, Robert E. 2002. "How Much Is Too Much: Carrying Capacity of National Parks and Protected Areas." Monitoring and Management of Visitor Flows in Recreational and Protected Areas Conference Proceedings. A. Amberger, C. Brandenburg, A. Muhar, editors. 2002. 306-313.

MITIGATION MEASURE	Implementation Timing	Responsible Agency or Party
 enhance ecological functions and values of sensitive habitat mitigation areas, including CRLF habitat and habitat for wildlife movement; ascertain the sufficiency of the parking lots, trail access, facilities development and management, and interpretive design features associated with the project to protect biological resources, with consideration given to adaptive management strategies identified in recreation ecology and social carrying capacity analysis references; ³ if impacts from illegal camping and other off-trail uses result in failure to meet performance standards, adaptive management strategies shall include reducing the hours of operation of the trail and associated facilities (restrooms and parking lots) to be consistent with State Parks hours (open from 8:00 am to sunset). Mitigations, Mitigation area locations, and final replacement ratios (e.g., potentially above the minimum "no-net-loss" ratio set here) shall be determined in consultation with the relevant agencies, as follows. U.S. Fish and Wildlife Service (USFWS). California red-legged frog (CRLF) California Department of Fish and Wildlife (CDFW). Sensitive habitats, work below the break in bank of stream corridors, riparian habitat, Fully-Protected species, Species of Special Concern California Coastal Commission (CCC). Environmentally sensitive habitat areas (ESHA) California State Parks. Sensitive resources and habitats on State Park property The draft MMP shall be submitted to USFWS, CDFW, CCC, and California State Parks for review prior to formal adoption. Monitoring reports will be provided to these agencies. 		
 MM BIO-8(d). Implement Best Management Practices (BMP) during Construction The construction specifications shall include the following BMPs to protect water quality and biological resources during project construction activities. Minimize removal or disturbance of existing vegetation outside of the footprint of project construction activities [refer to Mitigation Measures BIO-8(a) and BIO-9(a)]. Limit site access and parking, equipment storage and stationary construction activities to the designated staging areas to the maximum extent feasible. Prior to staging equipment on-site, clean all equipment caked with mud, soils, or debris from off-site sources or previous project sites to avoid introducing or spreading invasive exotic plant species. When feasible, remove invasive exotic plants from the Project area. All equipment used on the premises should be cleaned prior to leaving the site for other projects. Position all stationary equipment such as motors, pumps, generators, and/or compressors over drip pans. At the end of each day, move vehicles and equipment as far away as possible from any water body adjacent to the Project site in a level staging area. Position parked equipment also over drip pans or absorbent material. Check under all equipment for wildlife before use. If any listed or special-status wildlife is observed under equipment or in the work area, do not disturb or handle it. Cease Project activities and contact the biological monitor or resource agencies for further guidance, if the animal continues to be encountered in the Project area. 	Prior to and during construction	CFL and RTC

³ see Footnote 5 above.

MITIGATION MEASURE	Implementation Timing	Responsible Agency or Party
 If security fencing is installed around the construction site, allow for passage of wildlife to maintain a link between inland and coastal habitats including stream corridors during construction activities. Prohibit the use of plastic mesh safety fencing to prevent wildlife entrapment. 		
 Avoid working at night or during rain events when special-status amphibians and mammals are generally more active. Consult weather forecasts from the National Weather Service at least 72 hours prior to performing work. 		
 Properly contain and remove all food trash that may attract predators into the work area and construction debris and trash from the work site on a regular basis. 		
 Refuel and perform all vehicle and/or equipment maintenance off-site at a facility approved for such activities. To the greatest extent feasible, stabilize all exposed or disturbed areas in the Project area. Install erosion control measures as necessary such as silt fences, jute matting, weed-free straw bales, plywood, straw wattles, and water check bars, and broadcasting weed-free straw wherever silt-laden water has the potential to leave the work site and enter the nearby streams. Prohibit the use of monofilament erosion control matting to prevent wildlife entanglement. Modify, repair, and/or replace erosion control measures as needed. 		
Revegetate with native vegetation found within similar habitats within the same watershed to minimize erosion, prevent the establishment of invasive weeds, and accelerate the recovery of native vegetation communities.		
Whenever feasible, certain construction activities will be timed to avoid impacts to sensitive habitats and wildlife species, as presented in Table 3.4-5 of the EIR, and at the end of this MMRP. Ideally, most if not all vegetation clearing will be done in the fall.		
MM BIO-9(a). Minimize Construction-related Activities in Palustrine Emergent Wetlands and Aquatic/Riverine Habitats Minimize construction related activities including, but not limited to, access routes, staging areas, stockpile areas, and equipment maintenance, within or adjacent to the limits of palustrine emergent wetlands and aquatic/riverine habitats, to the extent feasible. Wetlands and aquatic/riverine areas shall be clearly shown on construction plans. Temporary fencing (e.g., silt fencing) shall be installed at the outermost edge of all features not directly affected by trail construction.	Prior to construction	CFL and RTC
MM BIO-9(b). Develop and Implement Wetland Mitigation and Monitoring Plan A qualified biologist shall be retained to prepare a Wetland Mitigation and Monitoring Plan (MMP) for all direct and indirect impacts to wetlands and aquatic/riverine habitats resulting from trail construction, resulting in no-net-loss (minimum 1:1 replacement) of these sensitive habitat types. The mitigation area locations and replacement ratios shall be determined in consultation with the USFWS, NOAA Fisheries, USACE, Central Coast RWQCB, California Coastal Commission, and California Department of Fish and Wildlife. It is expected that mitigation requirements shall be based on the determination by the California Coastal Commission that the trail is a resource-dependent use by providing safe pedestrian and bicycle access to the recreation (e.g., beaches, scenic viewpoints) along the northern Santa Cruz coast and based on its capacity for "nature study" pursuant to Section 30233(a)(7) of the Coastal Act. The Wetland MMP shall include the following:	Prior to and during construction	CFL and RTC

MITIGATION MEASURE	Implementation Timing	Responsible Agency or Party
 Description of the Project including acreage of temporary and permanent impacts to palustrine emergent wetlands, Coastal Act wetlands including arroyo willow scrub and arroyo willow riparian forest, and aquatic/riverine features as identified in a formal delineation of jurisdictional wetlands and other Waters of the U.S. 		
 Ecological functions and values assessment of wetlands, including a determination of regulatory status and permitting requirements to determine suitable mitigation ratios 		
 Goals of compensatory mitigation project including types and areas of wetland and aquatic/riverine habitat to be created, restored, and/or enhanced; specific functions and values of mitigation habitat types; and mitigation ratios (created/restored/enhanced: impacted) 		
 Location and acreage of wetland and riparian mitigation areas including size, ownership status, and existing functions and values of restored and/or enhanced sensitive habitats 		
Detailed wetland and aquatic/riverine construction and planting techniques		
 Description and design of habitat requirements for special-status plants and wildlife, including CRLF, potentially occupying wetland and aquatic/riverine habitats 		
 Maintenance activities during the monitoring period, including replanting native wetland and riparian vegetation and weed removal, that will not result in take of CRLF 		
 Long-term quantitative and qualitative monitoring and reporting, documenting ability to meet or surpass performance criteria 		
 Adaptive management strategies to ensure long-term viability and enhance ecological functions and values of sensitive habitat mitigation areas 		
 Strategies to protect remaining wetland and aquatic/riverine habitats along the trail corridor from direct and indirect impacts from trail users. Strategies may include split-rail fencing, interpretive signage, and green fencing (dense vegetative buffers) 		
The draft MMP shall be submitted to USFWS, CDFW, CCC, and California State Parks for review.		
MM BIO-C(a). Include Cumulative Conservation Goals and Objectives in Project-Specific Biological Resources Mitigation and Management Plan (MM BIO-8(c))	Prior to and during construction	CFL and RTC
To mitigate for cumulative impacts, the Project-Specific Biological Resources Mitigation and Management Plan (MMP) developed as Mitigation Measure BIO-8(c) shall include specific goals, objectives, and qualitative performance criteria to maintain functional connectivity between habitat patches and open spaces, including the functions and values of the existing linear feature comprised of sensitive habitats and wetlands along the rail bed, for movement, dispersal, migration, and genetic exchange of native plants and animals through the conservation of:		
Sensitive habitats and edge habitats;		
 Ecosystems services and water quality associated with wetlands, creeks, drainages, riparian habitat; 		
 Wildlife movement habitat, including resources for foraging; hydration; cover, shelter, aestivation/hybernacula; nesting and breeding; movement, dispersal, migration; with special consideration given to the sensitive and breeding species listed above; and 		

MITIGATION MEASURE	Implementation Timing	Responsible Agency or Party
 Contiguous natural landscapes and connected hunting territories for higher order predators. The MMP shall consider following strategies: Wildlife bypasses; and Interpretive signs with "leave no trace" educational content 		
The MMP shall include adaptive management strategies specifically addressing cumulative impacts if performance criteria are not met. The MMP shall include an evaluation of (and adaptive management as needed for) the effects of illegal camping, litter (including human foods), urine and fecal matter, and illegal off-leash dogs on biological resources.		
MM BIO-C(b). Include Maintenance and Conservation of Biological Resources in the Project Operations & Maintenance Plan To mitigate for cumulative impacts, the Project Operations & Maintenance Plan shall provide for the maintenance and conservation of biological resources along the trail alignment by maintaining fencing and vegetative barriers which protect biological resources, install and maintain additional protective fencing around areas determined biologically sensitive by a qualified biologist, and enforce hours of trail use.	Prior to and during construction	CFL and RTC
CULTURAL RESOURCES		
MM CR-1(a). Install Historical Interpretive Exhibits Prior to Trail Use Consistent with MBSST Master Plan Design Guidelines, RTC shall develop an on-site interpretive exhibit with materials concerning the history and engineering features of the former Davenport Branch Line and its character-defining features. The exhibits shall be installed at key locations along the trail to specifically highlight the importance of the Davenport Branch Line (such as the Davenport Beach and Panther/Yellowbank Beach parking lots), including its earthen embankments and association with the Santa Cruz Portland Cement Company. Interpretation of the site's history shall be supervised by an architectural historian or historian who meets the Secretary of the Interior's Professional Qualification Standards, and may engage additional consultants to develop the display. There shall be at least five exhibits, including signage and salvaged materials, such as small segments of original ballast, ties, and rail, to be placed intermittently along the trail route as approved by the lead agency. The historical interpretive exhibits shall be designed in conjunction and compatible with interpretive exhibits for nature education.	Prior to construction	RTC and CFL
MM CR-2(a). Archaeological Capping at the existing Prehistoric Archaeological Sites prior to Project Construction If warranted based on consultation with the SHPO. Each site within the footprint of the Proposed Project (CA-SCR-56 and CA-SCR-58) may be capped with a geotextile and a layer of sterile fill material. A minimum of 12 inches of fill material shall be placed between any Project ground disturbance and the surface of the archaeological site (e.g., if the maximum depth of ground disturbance at a given location is 3 feet, 4 feet of fill must be placed over the site at that location). Capping shall extend a minimum of 3 feet from the edge of Project ground disturbance but may extend further if required by the nature of Project activities at a given location. Archaeological site areas shall be marked with signage indicating that the locations are environmentally sensitive areas. Signage at these locations shall not indicate the presence of archaeological sites. Fencing	During construction	CFL and RTC

MITIGATION MEASURE	Implementation Timing	Responsible Agency or Party
shall be installed along either side of the trail to discourage off-trail activity in these locations. For resources on State Parks property, archaeological capping shall be completed in consultation with State Park and the State Historic Preservation Officer.		
MM CR-2(b). Conduct Archaeological Monitoring during Construction Prior to the commencement of construction activities, an orientation meeting shall be conducted by an archaeologist with the general contractor, subcontractor, and construction workers associated with earth disturbing activities. The orientation meeting shall describe the potential of exposing archaeological resources, the types of cultural materials may be encountered, and directions on the steps that shall be taken if such a find is encountered. Topics to be discussed shall include, but not be limited to, Ohlone material culture and a brief history of the Town of Davenport and Wilder Ranch. During construction, a qualified archaeologist shall be present during all earth moving activities involving excavation within native soils. Archaeological Monitoring may be reduced or halted at the discretion of the monitors as warranted by conditions such as sediments being excavated are fill, negative findings during the first 60 percent of rough grading, or encountering bedrock. If monitoring is reduced to spot-checking, spot-checking shall occur at regular intervals as determined by the qualified archaeologist or when ground disturbance will extend to depths not previously reached. Archaeological monitoring shall not be reduced on or within 50 feet of known archaeological sites. If previously unknown or undiscovered prehistoric or archaeological resources are encountered during ground-disturbing construction activities, the archaeological monitor shall request the construction operation engineer to stop work, and State Parks and the SHPO, if appropriate, shall be notified at once to assess the nature, extent, and potential significance of any prehistoric or archaeological cultural remains. Procedures to identify and test the resource shall be coordinated with State Parks and the SHPO.	Prior to and during construction	CFL and RTC
MM CR-4. Stop Work if Unanticipated Discovery of Human Remains During construction, the construction personnel shall stop work if human remains (i.e., bones) are inadvertently discovered during ground-disturbing activities. Consistent with California Health and Safety Code Section 7050.5, if human remains are found, no further disturbance shall occur until the county coroner has made a determination of origin and disposition pursuant to Public Resources Code Section 5097.98. In the event of an unanticipated discovery of human remains, the Santa Cruz County Coroner must be notified immediately. If the human remains are determined to be prehistoric, the coroner is required to notify the NAHC, a representative of which would determine and notify a most likely descendant (MLD). The MLD must complete the inspection of the site within 48 hours of notification and may recommend scientific removal and nondestructive analysis of human remains and items associated with Native American burials. If human remains are found on State Parks Lands, they shall be treated in accordance with State Parks policies with involvement from the State Parks District Tribal Liaison. TRIBAL CULTURAL RESOURCES	During construction	CFL and RTC
TCR-1. Conduct Native American Monitoring during Construction	During construction	CFL and RTC

MITIGATION MEASURE	Implementation Timing	Responsible Agency or Party
In coordination with State Parks archeologist, a Native American monitor shall be retained and remain present during ground disturbing activities within previously identified areas of high sensitivity and any archaeological excavation, and shall participate in the orientation meeting required under Mitigation Measure CR-2(b) in Section 3.5, <i>Cultural Resources</i> .		
In the event that cultural resources of Native American origin are identified during construction, the Native American monitor shall request the COE to halt and redirect ground disturbance away from the find. CFL, in coordination with State Parks, shall consult with a qualified archaeologist and begin or continue Native American consultation procedures. If it is determined that the resource is a tribal cultural resource, a mitigation plan shall be prepared and implemented in accordance with state guidelines and in consultation with Native American groups. The mitigation plan may include but would not be limited to avoidance, capping in place, excavation and removal of the resource, interpretive displays, sensitive area signage, or other mutually agreed upon measure.		
PALEONTOLOGICAL RESOURCES		
MM CR-3. Conduct Paleontological Monitoring during Construction Prior to the commencement of ground disturbing activities, a qualified professional paleontologist shall be retained to prepare and implement a Paleontological Resources Mitigation Plan (PRMP) for the Project. A Qualified Paleontologist is defined as an individual who meets the education and professional experience standards as set forth by the SVP (2010), which includes a BS or BA degree in geology or paleontology, one year of monitoring experience, and knowledge of the local paleontology and collection/salvation paleontological procedures and techniques. The PRMP shall describe paleontological monitoring procedures to be used during construction; communication protocols to be followed if a fossil discovery is made during project development; mitigation recommendations in detail, including and preparation, curation, and final reporting requirements, as described below. Once the PRMP has been prepared and prior to the start of construction, the Qualified Paleontologist or his or her designee, shall conduct Worker Education Awareness Program (WEAP) training for construction personnel regarding the appearance of fossils and the procedures for notifying paleontological staff should fossils be discovered by construction staff. The WEAP shall be fulfilled at the time of a preconstruction meeting.	Prior to and during construction	CFL and RTC
During construction, a qualified paleontological monitor shall be present during earth moving activities (e.g., excavation, trenching, drilling) which are 1) wider than three (3) feet; 2) deeper than the typical two (2) feet (at the locations listed in Table 2-2, Construction Estimates, in Section 2.6, <i>Project Construction</i> , of this EIR), and in previously undisturbed Santa Cruz Mudstone and Pleistocene marine terrace deposits. Monitoring is not required for the entire length of the trail. The duration and timing of the monitoring shall be determined by the Qualified Paleontologist and the location and extent of proposed ground disturbance. If the Qualified Paleontologist determines that full-time monitoring is no longer warranted, based on the specific geologic conditions at the surface or at depth, the Qualified Paleontologist may recommend that monitoring be reduced to periodic spot-checking or cease entirely. In the event a fossil is discovered by construction personnel or the paleontological monitor anywhere in the Project area, all work in the immediate vicinity of the find shall cease and the Qualified Paleontologist shall evaluate the find before restarting work in the area. Typically, fossils can be safely salvaged quickly by a single paleontologist and not disrupt		

MITIGATION MEASURE	Implementation Timing	Responsible Agency or Party
construction activity. In some cases, larger fossils (such as complete skeletons or large mammals) require more extensive excavation and longer salvage periods. In this case, the paleontologist shall have the authority to temporarily direct, divert or halt construction activity to ensure that the fossil(s) can be removed in a safe and timely manner. Shortly after halting construction in the immediate vicinity of the find, the paleontologist shall notify CFL and RTC, which shall then have the authority to determine how long to maintain the suspension of construction in the immediate vicinity of the find. Before allowing the recommencement of construction, CFL shall allow the paleontologist or his or her designee sufficient time to safely remove a representative sample of significant fossils from the find.		
Once salvaged, significant fossils shall be identified to the lowest possible taxonomic level, prepared to a curation-ready condition, and curated in a scientific institution with a permanent paleontological collection (such as the UCMP), or with State Parks if identified on State Parks property, along with all pertinent field notes, photos, data, and maps.		
At the conclusion of monitoring and laboratory work and museum curation (if required and conducted), a final report shall be prepared describing the results of the paleontological mitigation monitoring efforts associated with the Project. The report shall include a summary of the field and laboratory methods, an overview of the project geology and paleontology, a list of taxa recovered (if any), an analysis of fossils recovered (if any) and their scientific significance, and recommendations. The final report shall be submitted to CFL, RTC and California State Parks, even if paleontological resources are not discovered during monitoring. If fossils were discovered during construction, then a copy of the report shall also be submitted to the designated museum repository.		

MITIGATION MEASURE	Implementation Timing	Responsible Agency or Party			
GEOLOGY AND SOILS					
MM GEO-2. Conduct Design-level Geotechnical Investigation and Implement Recommendations	Prior to and during	CFL and RTC			
Prior to commencement of construction activities, a registered civil or geotechnical engineer shall prepare a Design-level Geotechnical Investigation for the selected trail alignment. The Design-level Geotechnical Investigation will include a more detailed analysis of geologic and soil conditions along the trail alignment, which at a minimum shall include the following:	construction				
Additional soil test borings necessary to fully characterize geologic and soil conditions in the trail alignment, including but not limited to soil sampling at critical structure locations (such as retaining walls and reinforced soil slopes) and parking lots					
Specific and detailed recommendations for structural setbacks, foundation types and the related criteria to be used in their design, allowable settlement, seismic design considerations including seismically-induced settlement, retaining structures as needed, drainage improvements, and earthwork preparation					
Quantitative analysis of potentially liquefiable sediments in the trail alignment, including estimates of potential settlement, to assess their potential impact on foundations, slope stability, and lateral spreading potential					
Detailed geotechnical analysis and design standards for reinforced soil slopes, retaining walls, and other Project facilities on or near loose to very loose granular soils, including an assessment of the potential for static and seismically-induced settlement, soil preparation and compaction requirements, and foundation requirements					
Assessment of compaction needs for existing subgrades below buildings, site walls, and pavement sections to reduce settlement potential					
Geotechnical design criteria for engineered embankments or retaining walls, including lateral earth pressure values, foundation recommendations, bearing capacity, keyway dimensions and construction recommendations, appropriate slope gradients, slope setbacks, drainage requirements, and specifications and compaction requirements for engineered fill and geosynthetic reinforcement					
Detailed design recommendations for stabilization of coastal bluffs, including types of materials to be used, foundation requirements and structural connections to competent native materials, and measures to address undercutting of the bluff by wave action					
Drainage design recommendations to prevent discharge of stormwater unto unprotected slopes and minimize the potential for runoff to cause erosion or destabilize hillslopes (this issue may be addressed by the Design-level Drainage Analysis required by Mitigation Measure HWQ-1(d), in which case design recommendations shall be coordinated between the two analyses)					
Assessment of the potential for Project facilities to be damaged by strong seismic ground shaking and design recommendations in accordance with the requirements of the CBSC to minimize the potential for structural damage					
Additional geotechnical design recommendations as required for site preparation, grading and compaction, structure foundation design, retaining walls, slope setbacks, surface drainage, concrete slabs-on-grade, and design of structural pavement sections					

MITIGATION MEASURE	Implementation Timing	Responsible Agency or Party
HAZARDS AND HAZARDOUS MATERIALS		
MM HAZ-3. Identify and Verify Locations of Utility Infrastructure Prior to construction, the RTC and CFL shall determine the presence and exact location of any underground utility lines that correspond to the trail alignment or could be affected by trail or parking lot construction. In addition, the presence of any above-ground utility lines in close proximity to the trail alignment and parking lots shall be determined. If any utility lines are found to be in proximity to the Proposed Project, the RTC shall contact the utility line operator about any regulations for grading and construction activities near the lines. Information concerning the size, color, and location of existing utilities must be confirmed before construction activities begin.	Prior to construction	RTC and CFL
The construction contract specifications shall require that the contractor provide updates on planned excavation for the upcoming week and identify when construction will occur near a high-priority utility. On days when this work will occur, construction managers shall attend tailgate meetings with contractor staff to review all measures – those identified in the Mitigation Monitoring and Reporting Program and in the construction specifications – regarding these excavations. The contractor's designated health and safety officer shall specify a safe distance to work near high-pressure gas lines. Excavation closer to the pipeline shall not be authorized until the designated health and safety officer confirms and documents the following in the construction records:		
The line was appropriately located in the field by the utility owner using as-built drawings and a pipeline-locating device The location was verified by hand by the construction contractor		
The designated health and safety officer shall provide written confirmation to the RTC that the line has been adequately located and can be feasibly avoided, and excavation shall not start until this confirmation has been received by the RTC. If utility relocation is required, the RTC shall coordinate with all appropriate utility providers and local agencies to integrate with other construction projects and minimize disturbance to nearby communities, as required by California Water Code §11590. The RTC shall notify the public in advance of any relocation that is anticipated to disrupt utility service. The RTC shall contact utility owners if construction causes any damage and promptly reconnect disconnected cables and lines with approval of the owners.		
MM HAZ-4(a). Conduct Soil Sampling and Implement Necessary Remediation	Prior to and during	RTC and CFL
Based on further coordination with Environmental Health Division (EHS), if determined necessary, the RTC shall prepare and submit Work Plan(s) for a Supplemental Soils Investigation to County of Santa Cruz Environmental Health. Following notification that County of Santa Cruz Environmental Health has received, reviewed, and accepted these Work Plan(s), the RTC shall conduct a Supplemental Soils Investigation, which shall include soil sampling at selected locations within the limits of the Project corridor under the supervision of a professional geologist or professional civil engineer to identify the concentrations of anticipated contaminants which may include: pesticides, herbicides, TPHs, heavy metals, PAHs, and other reasonably anticipated contaminants of concern.	construction	
The RTC shall coordinate with County of Santa Cruz to develop and implement a program to remediate or manage known contaminated soil during construction. If necessary, any additional information gathered from the Supplemental Soil		

MITIGATION MEASURE	Implementation Timing	Responsible Agency or Party
Investigation shall be used to identify locations along the corridor that may require remedial action in order to prevent exposure of construction workers, maintenance personnel, and trail users to these contaminants. The environmental data collected shall also be used to identify the appropriate disposal options for those soils or demolished materials that require off-site disposal.		
Disposal shall occur at an appropriate facility licensed to handle such contaminants and remedial excavation shall proceed under the supervision of an environmental consultant licensed to oversee such remediation. Where possible, potentially contaminated soils and rail ballast shall be stockpiled and characterized to determine the appropriate means and location for proper disposal. The remediation/disposal program shall be approved by Santa Cruz County Environmental Health Services. RTC shall submit any required correspondence to County of Santa Cruz Environmental Health Division prior to issuance of grading permits. All proper waste handling and disposal procedures shall be followed in accordance with applicable DTSC and CalOSHA regulations. Upon completion of the Supplemental Site Investigation, the environmental consultant shall prepare a report presenting the findings of the additional assessment. The report shall include figures depicting the boring locations, summary tables of analytical data, conclusions, and recommendations.		
MM HAZ-4(b). Prepare and Implement Soils Management Plan The RTC shall ensure a Soils Management Plan (SMP) is developed by a qualified engineer and implemented in order to protect workers during ground-disturbing activities and to remove and/or mitigate exposure to hazardous-material-containing soil and ballast, where present in the trail corridor. Laboratory data for the impacted soil, identified as part of the soils and ballast assessment report prepared under Mitigation Measure HAZ-4(a), shall be used to profile excavated soil prior to transport, treatment, and recycling at a licensed treatment facility. Additional profiling of the export soils shall be performed as needed to satisfy requirements of the receiving facility. Removal, transportation, and disposal of impacted soil shall be performed in accordance with applicable DTSC and CalOSHA I laws, regulations, and ordinances. The SMP shall include health and safety information for workers and the general public with an emphasis on potential adverse health effects and how to seek proper help if an accident is suspected, and inform the various contractors and workers of the presence of shallow soil impacted with contaminants and the appropriate measures to avoid exposure to contaminants. These measures may include, but would not be limited to, the following: 1. Install temporary security fencing around the construction site and flag/cone off the areas of contaminated soils (Hot Spots) until the contaminants are removed 2. Providing all personnel entering a Hot Spot with site-specific awareness training 3. Requiring that all personnel whose work will involve the excavation or disturbance of soils in and around the Hot Spot must have successfully completed a 40-hour Hazardous Worker (HAZWOPER) training 4. Requiring a HAZWOPER supervisor to be on-site at all times during the excavation or disturbance of soils in a Hot Spot 5. Prohibiting personnel who cannot prove that they are authorized to enter a Hot Spot on on thave the appropriate personal protectiv	Prior to and during construction	RTC and CFL

MITIGATION MEASURE	Implementation Timing	Responsible Agency or Party
In the event that contaminated soil and/or groundwater are identified where not previously anticipated during construction, the SMP shall also require that construction cease and that appropriate handling and disposal procedures be implemented. Contaminated soils and/or groundwater can be identified by discoloration or stains, distinctive odors, absence of plants and animals, subsequent erosion from the absence of plant life, or the presence of paint chips or other materials known to contaminate soils. Procedures for properly handling, storing, and disposing contaminated soils may include, but are not limited to, the following: 1. Placing contaminated soils in properly labeled drums or lined hazardous waste storage/transportation conveyance un its (i.e., roll-off waste boxes) in preparation of transportation and disposal 2. Avoiding temporary stockpiling of contaminated soils or hazardous materials 3. If temporary stockpiling is necessary: a) Covering the stockpile with plastic sheeting or tarps b) Installing a berm around the stockpile to prevent runoff from leaving the area c) Avoiding stockpiling in or near storm drains or watercourses 4. Monitoring the air quality during excavation operations at locations potentially exhibiting elevated concentrations of hazardous material 5. Collecting water from decontamination procedures and treating and/or disposing of it at an appropriate disposal site		
6. Collecting non-reusable protective equipment and disposing at an appropriate disposal site		
HYDROLOGY AND WATER QUALITY		
MM HWQ-1(a). Prepare Accidental Spill Control Plan and Conduct Environmental Training prior to Construction Prior to commencement of construction activities, CFL or its contractor shall prepare a Spill Response Plan (SRP) and Spill Prevention, Control and Countermeasure Plan (SPCC) for the Project, which shall apply to the construction phase. These plans shall include procedures for quick and safe clean-up of accidental spills. The SRP and/or SPCC shall prescribe hazardous materials handling procedures for reducing the potential for a spill during construction, and shall include an emergency response program to ensure quick and safe clean-up of accidental spills and proper disposal of contaminants. Additionally, the contractor shall conduct environmental training program to communicate the risk for accidental spills, environmental concerns and appropriate work practices, including spill prevention and response measures to all field personnel prior to construction. A construction inspector or monitor shall ensure a copy of these plans are kept at construction staging areas or other location accessible and frequented by the construction crew, and shall ensure that the plans are followed during all construction activities.	Prior to and during construction	CFL and RTC
MM HWQ-1(b). Maintain Vehicles and Equipment during Construction All construction vehicles and equipment, including all hydraulic hoses, shall be maintained in good working order to minimize leaks that could escape the vehicle or contact the ground. A vehicle and equipment maintenance log shall be maintained and updated on a monthly basis for the duration of Project construction. A construction inspector or monitor shall check the vehicles and equipment and ensure the logs are maintained.	During construction	CFL and RTC

MITIGATION MEASURE	Implementation Timing	Responsible Agency or Party
MM HWQ-1(c). Conduct Design-level Drainage Analysis prior to Construction, and Implement Identified Measures to Minimize Runoff During Construction	Prior to and during construction	CFL and RTC
Prior to commencement of construction activities, a registered professional engineer shall conduct a design-level drainage analysis that identifies existing drainage patterns across the Project corridor, existing off-site stormwater discharge locations, and stormwater control measures to implement during construction of the project. Where feasible, the drainage analysis shall quantify the existing and predicted post-construction peak runoff rates and amounts, both on-site and off-site immediately downgradient of the Project corridor. The drainage analysis shall identify any changes to the location of downgradient discharge of stormwater runoff and any potential impacts to off-site property that would result from those changes. The stormwater control measures to be implemented during construction shall include or be consistent with measures identified to satisfy the erosion and runoff control standards of the NPDES-required SWPPP. The identified stormwater control measures shall be installed when appropriate during the construction process, including during grading, initial site preparation, excavation, and construction as necessary to control stormwater runoff and erosion during all phases of the construction process.		
MM HWQ-1(d). Prepare Stormwater Control Plan prior to Construction and Implement Identified Stormwater Control Measures	Prior to and during construction	CFL and RTC
Prior to commencement of construction activities, the CFL or its contractor shall prepare a Stormwater Control Plan, prepared by a registered professional engineer, addressing the post-construction stormwater best management practices to be implemented along the Project corridor. The plan shall include the location of the stormwater control measures and details regarding their size and materials. Stormwater control measures shall be developed to maximize on-site infiltration of stormwater and minimize off-site stormwater discharge during operation of the Proposed Project. Examples of stormwater control measures include additional or expanded above-ground retention and/or detention basins, subsurface infiltration devices such as perforated pipes, permeable pavement, and vegetated swales. The Stormwater Control Plan shall be reviewed by a licensed Geotechnical Engineer to ensure conformance with the Design-level Geotechnical Study for the Proposed Project required by Mitigation Measure GEO-1. The plan shall be prepared by a registered Professional Engineer and include, at a minimum, the following: A site map identifying all structural Stormwater Control Measures requiring O&M practices to function as designed O&M procedures for each structural Stormwater Control Measure including, but not limited to, bioswales,		
retention/detention basins, and culverts Short- and long-term maintenance requirements, frequency of maintenance recommendations, and cost for maintenance estimations		
All recommended annual maintenance shall be completed by October 15 of each year of Project operation. The frequency of maintenance activities not required on an annual basis shall be specified in the Stormwater Control Plan. The Stormwater Control Plan shall demonstrate that with implementation and proper maintenance of the proposed stormwater control measures all NPDES post-construction stormwater requirements would be met.		

MITIGATION MEASURE	Implementation Timing	Responsible Agency or Party
NOISE		
MM N-2(a). Provide Notification of Construction Vibration The construction contractor shall provide written notification at least three weeks prior to the start of any construction activities involving use of vibratory equipment (e.g., asphalt construction and unpaved should construction) to all residential units located within 50 feet of the construction area that will produce the vibration. The notice shall inform residents of the estimated start date and duration of daytime vibration-generating construction activities	During construction	CFL and RTC
MM N-2(b). Limit Construction to Daytime Hours The construction contractor shall limit construction activities within 150 feet of a sensitive receptor (e.g., residence) to between the hours of 8:00 a.m. to 7:00 p.m. on weekdays and 9:00 a.m. to 4:00 p.m. on Saturday or Sunday.	During construction	CFL and RTC
MM N-4. Implement Noise-Reducing Measures for Construction Equipment Used within 150 feet of Residences During construction, the construction contractor shall employ the following noise-reducing measures where use of construction equipment occurs within 150 feet of residences (considered a sensitive receptor) on Coast Road, east and west of Old Dairy Gulch, and south of Panther/Yellowbank Beach): (1) Use acoustical shelters around air compressors, generators, and any other stationary construction equipment; (2) properly muffle and maintain all construction equipment powered by internal combustion engines; (3) prohibit unnecessary idling of internal combustion engines; and (4) whenever feasible, use electrical power to run air compressors and similar power tools.	During construction	CFL and RTC
TRANSPORATION/CIRCULATION		
MM T-1. Public Outreach for Bicycling and Walking Prior to operation of the North Coast Rail Trail, the RTC shall publish informational materials, in print and/or on-line, that explain how pedestrians and bicyclists can access the trail from within the City of Santa Cruz, including from other segments of the MBSST Network and other existing paved trails. The RTC also shall coordinate with the City of Santa Cruz to install signage in a highly visible location on the MBSST that includes a map of paved bicycle and pedestrian access routes to the North Coast.	Prior to public use	RTC
MM T-3(a). Design Roadway Crossings to Minimize Safety Hazards CFL or its contractor shall design trail crossings with public roadways to minimize potential safety hazards. This shall include the following: Caution signs shall be installed along vehicular roadways preceding each trail crossing to warn motorists of trail users Right-of-way priority shall be given to the facility with the higher volume of traffic, and indicated with appropriate stop sign or yield sign given to the cross traffic	Prior to and during construction	CFL and RTC
Crossings with public roads shall be designed so that the approaching driver and bicyclist or pedestrian have a view of each other within the appropriate stopping sight distance suggested by AASHTO Guidelines. This sight distance shall be provided		

MITIGATION MEASURE	Implementation Timing	Responsible Agency or Party
through a combination of measures such as minor vegetation trimming and/or removal, sidewalk/shoulder curb extensions, roadway realignment or narrowing, etc.		
MM T-3(b). Install Agricultural Vehicle and Trail Warning Signs Informational signs shall be installed along the trail, preceding agricultural road crossings, warning trail users of the presence of agricultural vehicles. Informational signs shall also be installed on the roadways preceding the trail crossings and where agricultural access points intersect with adjacent roadways, warning operators about the presence of pedestrians and bicyclists.	Prior to public use	CFL and RTC
MM T-3(c). Install Pedestrian Signage at Davenport Lot: South To minimize jaywalking behavior by new trail users and pedestrians leaving the Davenport Lot: South, informational signage shall be installed to direct pedestrians who desire to cross Highway 1 to the formalized pedestrian crossing of Highway 1 at Ocean Street, adjacent to the improved Davenport Lot: North.	Prior to public use	CFL and RTC

APPENDIX C PUBLIC AND AGENCY COMMENTS AND RESPONSES



Table 1. Agency and Public Comments Received on the NCRT EA

Commenter		Comment	Response				
California Depa	California Department of Fish and Wildlife						
	1-1	Comment 1: Fencing. Commenter notes that fencing can be hazardous to wildlife and recommends fence design to be wildlife friendly as for example as described in A Landowner's Guide to Wildlife Friendly Fences: How to Build Fence with Wildlife in Mind found online at https://www.nrcs.usda.gov/wps/PA_NRCSConsumption/download/?cid=nrcseprd108060 8&ext=pdf.	The design of the fencing for the Proposed Project will include wildlife friendly options as described in the article provided by the commenter. As described in Section 3.4 of the EA, passage of wildlife would be considered in the final fence design selection, such as smooth-wire fencing and an adequate distance between the ground and bottom strand for wildlife movement. Wherever feasible, and in areas determined to be critical to wildlife movement, the fencing would be modified to be wildlife permeable. Options may include split rail fencing or post and smooth wire fencing of no more than four strands with a maximum height of 3.5 feet and a clearance of 18-20 inches between the bottom wire and ground. FHWA-CFLHD considers these fencing options appropriate to reduce impacts to wildlife.				
	1-2	Comment 2: State Fully Protected Species within the Project Area. The commenter states that fully protected species have the potential to occur within the vicinity of the Project Area and recommends that impacts to these species be avoided. CDFW is unable to issue permits for take of these species.	State designated fully protected species with the potential to occur within the Project Area are bird species that include the peregrine falcon and white-tailed kite. Impacts to these species are addressed in Section 3.4 and Appendix E of the EA. Mitigation measures will be implemented to avoid impact to these species as identified in Section 3.13 including MM BIO-4, MM BIO-8(c) and MM BIO-9(a). Therefore, take of these species is not anticipated				
	1-3	Comment 3: California Endangered Species Act (CESA). The commenter advises that a CESA permit must be obtained for potential take of a CESA-listed species. The commenter	"Take" of CESA listed species in not anticipated; therefore, this permit will not be required. The only state-listed species known or with potential to occur				

Commenter		Comment	Response
		recommends avoidance if possible of CESA-listed species.	within the Study Area is California Central California Coast coho. Impacts to this species would be avoided.
	1-4	Comment 4: Trail Usage. Commenter states the bicyclists have the potential to disturb, injure, and/or kill California red-legged frogs. The commenter recommends that the trail be limited to pedestrian use to minimize potential effects to the frog.	The recommendation to limit the trail to pedestrian use only would not be consistent with the purpose and need of the Project, which is to increase multimodal transportation along the rail corridor. The EA discloses the impacts to the frog from both construction and increased public access and use in Section 3.4 Biological Resources. The Project includes mitigation to reduce impacts to the frog to less than significant. FHWA-CFLHD has initiated formal consultation with the USFWS as required by Section 7 of the federal Endangered Species Act. Based on Section 7 consultation, specific mitigation for potential "take" of California red-legged frogs will be incorporated into the Mitigation and Monitoring Plan with input from CDFW, California Coastal Commission, and State Parks.
	1-5	Comment 5: San Francisco Garter Snake Status. The commenter notes that the status of the species needs to be corrected in the EA to reflect that the species is also fully protected per Fish and Game Code 5050.	The EA has been revised to reflect that the San Francisco garter snake is a CDFW Fully Protected Species. This change has been made in Section 3.4.2.2 of the EA and Appendix E.
	1-6	Comment 6. Tricolored Blackbird Status. The commenter notes that the status of the species needs to be corrected in the EA to reflect that the species is California State Threatened under CESA.	The EA has been revised to reflect that the Tricolored blackbird is a CA threatened species. This change has been made in Section 3.4.2.2 of the EA and Appendix E.
	1-7	Comment 7. Townsend's Big-eared Bat Status. The commenter states that the species is no longer a state candidate threatened species and that the status be revised to CDFW species of special concern.	The EA has been revised removing the CA candidate threatened status and reflects that the Townsend's big-eared bat is a CDFW Species of Concern. This change has been made in Section 3.4.2.2 of the EA

Commenter		Comment	Response
			and Appendix E.
	1-8	Comment 8. Foothills Yellow-legged Frog Status. The commenter notes that the status of the species needs to be corrected in the EA to reflect that the species is California State Endangered under CESA.	The EA has been revised to reflect that the western/central clade of the Foothills yellow-legged frog is a CA endangered Species. This change has been made in Section 3.4.2.2 of the EA and Appendix E.
	1-9	The commenter advises that a California Endangered Species Act (CESA) permit must be obtained for potential take of CESA-listed Species.	See Response 1-3 above.
	1-10	The commenter advised that a Lake and Streambed Alteration (LSA) Agreement, pursuant to Fish and Game Code §§ 1600 et. seq. for project-related activities within any 1600-jurisdictional waters within the proposed Project area.	The comment is noted. Required permits will be obtained prior to construction.
Monterey Bay	Air Reso	urces District	
	2-1	The commenter suggests that the Project's criteria pollutant emissions during construction may be further mitigated through compliance with best management practices listed in the letter.	The EA has been revised to include additional BMPs to be implemented during construction in Section 2.1.4 to reduce dust emissions.
	2-2	The commenter recommends using cleaner equipment that conforms with the Air Resources Board's (ARB) Tier 3 or Tier 4 diesel emission standards and alternative fuels whenever feasible.	As noted in Section 3.1 Air Quality, construction and operation of the Proposed Project would not exceed any MBARD significance thresholds. As such, mitigation is not required, and incorporation of these suggested BMPs is not necessary.
	2-3	The commenter recommends that vegetation that is removed during the project be recycled as green waste or chipped and used on site or taken to a recycling facility. The commenter also notes that if open burning is proposed that a smoke management permit would be required.	Comment noted. Open burning of vegetation will not occur as a part of the Proposed Project.

Commenter		Comment	Response
	2-4	The commenter requests that the agency consider making public electric vehicle (EV) charging stations available in parking areas.	Mitigation Measure GHG-1 includes the installation of electric vehicle charging station at the Davenport parking area as a means to reduce the impacts of greenhouse gas emissions related to passenger vehicle trips to the Project area.
	2-5	The commenter recommends coordination with the Air District Engineering Division regarding the potential for additional permits regarding portable equipment and grading and trenching activities.	Comment noted. FHWA-CFLHD and its contractor are responsible for obtaining all necessary permits and will coordinate with the ARD as needed.
Becky Steinbru	ner		
	3-1	The commenter states that rail service cumulative impacts need to also recognize the continued and existing ownership retained by Southern Pacific Railroad to control the final few hundred feet of the rail line near the former Cement Plant	Future rail service would be provided within RTC owned rail right-of-way and in coordination with other rail property owners, as appropriate. Although the exact extent of freight and/or passenger rail service is unknown at this time, for the purpose of analysis it is assumed herein that the rail operator may operate freight and/or passenger rail service along the North Coast, as described in Section 2.5, Project Operation and Maintenance/Rail Operation and Maintenance.
	3-2	The commenter requests that the projected growth in the student population at University of California at Santa Cruz (UCSC) be considered in the projected use of the North Coast Rail Trail. The commenter suggests including the UCSC 202-2040 Long Range Development Plan.	The UCSC long-range plan is in the planning phase at this time. The cumulative analysis has taken into account the projected growth within Santa Cruz County and the region based upon the best regional-level data that is available at this time. This includes the Santa Cruz County General Plan that extends to 2030 and the 2040 Metropolitan Transportation Plan/Sustainable Communities Strategy. These documents provide for comprehensive regional level projections on population growth.

Commenter		Comment	Response
			As described in EA Section 3.9 Recreation and in Section 3.12 Cumulative Impacts, the analysis acknowledges that there would be an incremental increase in the number of recreators using the North Coast area and the North Coast Rail Trail.
	3-3	The commenter requests that the cumulative analysis also consider the multiple dense housing projects under consideration by the City of Santa Cruz. The increase in nearby urban growth would impact the intensity of the North Coast Rail Trail use.	Housing projections within the city were included in the cumulative analysis through a projections approach that considered the buildout of the Santa Cruz County General Plan and Local Coast Program and the City of Santa Cruz General Plan. The data regarding housing is projected out to 2023 and is the best available data on which to base the analysis.
	3-4	Commenter asks if mitigation MM AES-3 armoring at the base of the coastal bluff at Davenport Beach is allowed under the Local Coastal Plan	The placement of armoring may not be necessary depending upon the slope stabilization method chosen. Final stabilization methods will be provided to the California Coastal Commission by FHWA in a federal consistency determination for approval.
	3-5	Commenter states that more than 1.4 acres of farm land will be converted due to Santa Cruz County eminent domain of property for the Proposed Project.	The analysis indicates that approximately 1.4 acres of Important Farmland that is actively farmed would be converted to non-agriculture use. This 1.4 acres is spread over five parcels. The most actively farmed land that would be converted on any single parcel is 0.3 acres. Up to 7.7 acres of Important Farmland, of which 5.6 to 6.2 acres is not actively farmed, would be impacted by the project.
	3-6	Commenter asks for clarification on pesticide applications during construction.	FHWA-CFLHD construction engineer will coordinate with agricultural operators adjacent to the Project alignment to establish notification procedures whereby agricultural operators provide notification at

Commenter		Comment	Response
			least 24 hours prior to application of pesticides of primary concern within 100 feet of the trail. The list of pesticides of primary concern will be established prior to construction consistent with mitigation measure AG-5. The construction engineer will adjust the construction schedule as needed to reduce construction worker exposure to pesticides.
	3-7	The commenter asks what is the difference between the Trail Manager and the Trail Operator in Mitigation Measure AG-3(c) and how would litter in agricultural fields be identified as litter associated with trail users.	Trail Manager and Trail Operator reference the same position. The Trail Manager/Operator shall ensure that the litter in the vicinity of the trail that is reasonably attributed to trail use is removed within a reasonable time frame.
	3-8	The commenter requests that historic interpretive panels required in mitigation measure MM CR-1(a) be reviewed and approved by the Santa Cruz County Historic Resources Commission and that FHWA and RTC consult with a local Davenport historian.	The comment is noted and will be taken into consideration.
	3-9	The commenter states that specific Native American Observers be present during all earth disturbance in sensitive areas.	Mitigation Measure TCR-1 requires the presence of Native American monitors during ground disturbing activities within previously undisturbed native soils. The specific monitors will be determined through coordination with FHWA, CA State Parks staff, and the individual Native American tribes associated with the Project Area.
	3-10	The commenter asks that signs be posted and the trail closed during any application of Telone II by farmers to reduce the risk of exposure to trail users.	Text presented in the Agricultural Pesticides discussion in EA Section 3.6 Hazards and Hazardous Materials describes the potential health effects associated with the active ingredient 1,3-Dichloroproene (1,3-D) in Telone II. The analysis indicated that exposure of trail users and

Commenter		Comment	Response
			maintenance personnel to pesticides and other agricultural chemicals would be less than significant with mitigation. Mitigation measure AG-5 includes requirements for agricultural operators to notify the trail manager 24-hours in advance of spraying priority pesticides and placement of warning signs when applications are occurring.
	3-11	The commenter asks for more explanation of the hazard imposed by the underground storage tank at milepost 26.69 and engine house. The 1997 Phase I analysis and supporting documentation of the RTC rail line purchase needs better explanation The commenter requests better documentation and discussion of the arsenic analysis based on what was presented in Footnote #3 and what the source of the background levels used was.	The 1997 Phase I Environmental Site Assessment identified the potential for an UST at milepost 26.69. The recommendation of the Phase I was that a Phase II investigation be conducted. As stated in Section 3.6.2.2. of the EA, the UST potentially located at milepost 26.69 was investigated during the Phase II by conducting a geophysical survey and conducting two soil borings. Based on a geophysical survey of the area and the soil sampling there is no evidence supporting the presence of a UST. Therefore, this indicates that a UST is not present in the area.
			A Phase II Environmental Site Assessment was implemented to develop a large data set of arsenic concentrations in the soils along the Branch Line to calculate the background concentration. This investigation took place in 2005 and in 2009. The samples collected in the 2005 Phase II resulted in a range of arsenic concentrations that made it uncertain as to what concentrations represented naturally occurring conditions or arsenic concentrations attributable to an impact. Therefore, as part of the 2009 Phase II investigation, additional samples were collected to develop a sufficiently large data set to ascertain background concentrations.

Commenter		Comment	Response
			Based on the combined sampling, the background concentration level for arsenic was determined to be 14.4 mg/kg.
			Based on this comment, Footnote #3 in Section 3.6.2.2 on page 106 has been revised.
	3-12	The commenter requests further evaluation of the UST area using magnetic resonance analysis to protect the construction workers from potential hazard of an unknown UST.	The 1997 Phase I ESA recommended the geophysical survey of the site be conducted and that soil samples be collected and evaluated for specific contaminants. These recommendations were conducted in the 2005 Phase II ESA. FHWA deems the evaluation of this site to be sufficient in evaluating the risk of contamination.
	3-13	The commenter asks if there is a risk to lead exposure during construction.	Lead exposure would predominantly come from the removal of structures. There would be limited removal of existing structures associated with the rail line or agricultural practices along the alignment under the Proposed Project. The text has been added to EA Section 3.6.3.2 on page 109.
	3-14	The commenter states that many of the hazardous sites listed in the EA have either been closed for economic reasons, have not been remediated, or have unknown levels of contaminations. They request that further testing be conducted to protect construction workers.	The hazardous material sites noted by the commenter are located beyond the construction limits and will not be a threat to construction workers. It is beyond the scope of this project to investigate further sites that are not within the Proposed Project area.
	3-15	The commenter asks what are the triggers that would cause mitigation measures HAZ 4(a) and 4(b) to be implemented.	The mitigation measures will be implemented prior to the construction activities.
	3-16	The commenter requests that decomposed granite be used for new parking areas rather than impervious paving.	Asphalt surfacing was selected based on improved serviceability for the public in that it provides a smooth surface, generates no dust, and better

Commenter		Comment	Response
			facilitates ADA access. In addition, there is reduced maintenance requirements with asphalt pavement and reduced costs over the lifespan of the parking lots.
	3-17	The commenter requests more information regarding the potential for paleontological resources with the Project area and requests that a state-licensed professional and Native American observer be present during ground disturbing activities.	In the EA Section 3.8 Paleontological Resources, Figure 3.8-1a depicts the soils along the Project corridor that have a high sensitivity for paleontological resources. In these areas where potential is high, a qualified monitor will be present to observe ground disturbing activities.
			The EA acknowledges that excavation at depths 10 to 48 inches could reach undisturbed soils with a potential to disturb paleontological resources. Excavations to this depth would primarily be associated with reinforced soil slope construction to provide slope stabilization or embankment for the trail, and to install culverts. As such, Mitigation Measure CR-3 would reduce the potential for significant impacts through monitoring during construction. A qualified professional paleontologist will be contracted and a Resource Mitigation Plan for the Project will be prepared.
	3-18	The commenter questions the use the reference material related to the history of the Old Coast Road.	The reference with the EA provides a historical description of the trail. Additional information regarding the Old Coast Road has been added to the EA Section 3.5.2.2 based on recent documentation by CA State Parks and further evaluation of the resource.
	3-19	The commenter asks if fencing will be installed between the trail and the agricultural lands. This is needed to protect	As stated in the EA Section 2.1.2.1 Fencing, the Proposed Project would include fencing between the

Commenter	Comment	Response
	farmers from trail users relieving themselves in fields causing farmers tremendous liability for E. Coli contamination. The commenter requests that fencing be visually unobtrusive and allows for small animal passage.	trail and agricultural lands at locations where a natural or geographical barrier does not exist that prevent trail users from entering agricultural fields. As stated in the EA, the fencing would be designed to be as visually unobtrusive as practicable and allow for animal passage. As shown in Section 3.2 Aesthetics and Visual Resources, the fencing would not substantially obstruct or alter coastal or agricultural views. Smooth wires and appropriate spacing of the wire from the ground are options being considered that would be conducive to safe animal passage. In addition, wildlife permeable fencing would be installed where feasible and especially in areas determined to be critical to wildlife movement.
Marty Demare 4-1	The commenter expresses concern regarding RIM's Cotonia	The cumulative analysis in the EA acknowledges that
4-1	The commenter expresses concern regarding BLM's Cotoni-Coast Dairies National Monument (C-CDNM) plans to provide a connection to the Proposed multi-use trail near Yellow Bank Creek and utilizing parking in this location which would increase demand for parking. The commenter notes that the NCRT Proposed Project to formalize parking in this location would decrease available parking spaces. The commenter also notes that the BLM's proposal of a pedestrian overpass to access C-CD lands is not mentioned in the EA and that any plans for improvements should be coordinated with the BLM and be developed with review and oversight by CalTrans to ensure safety of visitors and through traffic.	an increased number of recreators would utilize the North Coast as a result of the NCRT, in addition to the other planned recreational opportunities including the recreational opportunities provided by the Cotoni-Coast Dairies National Monument. The analysis assumed that implementation of future planned recreation projects would include additional facilities such as parking lots to support the growing use of the area. FHWA-CFLHD and the RTC have included the BLM early in the scoping and preliminary design process regarding the Proposed Project multi-use trail. FHWA and RTC continue to coordinate with the BLM and other land management agencies in the North Coast

Commenter		Comment	Response
			area with regards to developments as they relate to construction of the NCRT.
			CalTrans has also been involved with the Proposed Project through scoping and design and continues to be involved as reviewers of the parking lot designs as they are developed.
	4-2	The commenter states that opening of the C-CDNM and the rail-trail will increase demand for parking and as the BLM wants to charge fees to their proposed parking lots, many visitors will seek parking on Highway 1.	The preferred alternative being considered by the BLM for the National Monument does provide for additional parking in the North Coast to accommodate the increased visitor use in the area.
		The commenter claims that the RTC consultants' traffic projections were based on very limited observations and instead rely on projections from dated studies that could not anticipate the advent of cell service on the North Coast, the initiation of the "Your Coast" app, and the effects of "Selfie Tourism." The commenter also states that the BLM traffic has significant flaws. As a result this deficiency is a significant problem that endangers the visitor safety.	The Transportation Impact Analysis prepared for the Proposed Project examined parking demand on Highway 1 during a mid-day peak period (11 a.m. to 2 p.m.) on Saturday, October 18, 2017. In addition, estimates of vehicle trips to and from the proposed trail are based on recent use of nearby trails and projected to 2040 based on the Association of Monterey Bay Governments 2018 regional growth forecast.
			The adequacy of the transportation and traffic analysis by the BLM regarding the management plan for the National Monument is beyond the scope of this EA.
	4-3	The commenter states because of the future rail use in the Project are, the EA should not assume that visitors will be able to "readily" access the trail from the shoulder of Highway 1 as fencing will be installed.	The analysis within the EA is based on a phased approach to fencing. Fencing for the Proposed Project would be used to inhibit trespass into agricultural fields.
			Fencing that may be placed in the future when rail service is initiated, would be placed between the tracks and the trail to protect trail users and as a

Commenter		Comment	Response			
			requirement of CPUC regulations. The placement of this fencing will be determined by RTC in coordination with the CPUC and the California Coastal Commission.			
	4-4	The commenter suggests pausing the EA process to realize improvements that will provide safe access from Highway One to both the RTC parking areas and to the Federal land the FLAP grant was supposed to make accessible.	Comment noted. The Proposed Project will provide bicycle and pedestrian access to federal properties in the local area, including the Monterey Bay National Marine Sanctuary and the BLM Coast Dairies National Monument. The project will increase access to Monterey Bay National Marine Sanctuary shoreline and views. The project will also provide for safe public access for users off of CA Highway 1 in the Davenport location to BLM Coast Dairies National Monument.			

State of California – Natural Resources Agency
DEPARTMENT OF FISH AND WILDLIFE
Bay Delta Region
2825 Cordelia Road, Suite 100
Fairfield, CA 94534
(707) 428-2002

GAVIN NEWSOM, Governor CHARLTON H. BONHAM, Director



November 24, 2020

www.wildlife.ca.gov

Mr. Dustin Robbins
Federal Highways Administration – CFLHD
12300 W Dakota Avenue
Lakewood, CO 80228
dustin.robbins@dot.gov

Dear Mr. Robbins:

Subject: North Coast Rail Trail, Environmental Assessment, California State

Clearinghouse No. 2020100478, Santa Cruz County

The California Department of Fish and Wildlife (CDFW) has reviewed the Environmental Assessment (EA) prepared by the United States Department of Transportation, Federal Highway Administration (Federal Highway Administration) for the proposed North Coast Rail Trail (Project) located in the County of Santa Cruz in the State of California. CDFW is submitting comments on the EA regarding potential impacts to biological resources associated with the proposed Project.

PROJECT DESCRIPTION AND LOCATION

The proposed Project includes the construction of a 7.5-mile multi-use bicycle and pedestrian trail along a railroad corridor from Wilder Ranch State Park (the trail's southern end) to Davenport (the trail's northern end) in unincorporated Santa Cruz County in the State of California. The trail will be composed of paved path with stripping, parallel unpaved path and shoulder, restrooms, fencing, and parking improvements with trail connections at three locations along the alignment.

COMMENTS AND RECOMMENDATIONS

CDFW offers the following comments and recommendations to assist the Federal Highway Administration in adequately identifying and/or mitigating the Project's significant, or potentially significant, direct, and indirect impacts on biological resources.

COMMENT 1: Fencing

Issue: The Project proposes to install 4.5 feet high permanent fencing, with 5 to 7 strands of smooth galvanized fence wire, throughout the tail alignment to prevent pedestrians from entering agriculture sites and the railroad tracks.

Evidence the impact would be significant: Fencing can be a hazard to wildlife causing entanglement and mortality (van der Ree 1999, Stuart et al. 2001, Harrington and Conover 2006).

Mr. Dustin Robbins Federal Highways Administration – CFLHD November 24, 2020 Page 2 of 6

Recommendations to minimize significant impacts: To decrease wildlife entanglement and mortality, CDFW recommends that the fence design is built to be wildlife friendly (see for example, A Landowner's Guide to Wildlife Friendly Fences: How to Build Fence with Wildlife in Mind found online at https://www.nrcs.usda.gov/wps/ PA NRCSConsumption/download/?cid=nrcseprd1080608&ext=pdf).

1-1 (con't)

1-2

COMMENT 2: State Fully Protected Species within the Project Area

Issue: The EA has identified that fully protected species have the potential to occur within and in the vicinity the Project area. CDFW has jurisdiction over fully protected species of birds, mammals, amphibians, reptiles, and fish pursuant to Fish and Game Code §§ 3511, 4700, 5050, and 5515, and is unable to issue permits for take¹ of fully protected species, unless it is for scientific or recovery purposes. The Project will involve noise, groundwork, use of heavy machinery, movement of workers, and recreational activities (e.g. biking) that may occur within or fully protected species habitat, and have the potential to significantly impact and/or cause take of fully protected species.

Recommendation to minimize significant impacts: CDFW recommends that the Project completely avoid impacts to fully protected species.

COMMENT 3: California Endangered Species Act Listed Species

Issue: The EA has identified a potential for California Endangered Species Act (CESA) listed species to occur within and in the vicinity of the Project area. CDFW has jurisdiction over CESA-listed species pursuant to Fish and Game Code §§ 2081. The Project will involve noise, groundwork, use of heavy machinery, movement of workers, and recreational activities (e.g. biking) that may occur within CESA-listed species habitat, and have the potential to significantly impact and/or cause take to CESA listed species.

1-3

Recommendations: CDFW recommends that the Project completely avoid impacts to CESA-listed species. If take of CESA-listed species cannot be avoided, take authorization through acquisition of an Incidental Take Permit issued by CDFW pursuant to Fish and Game Code Section 2081(b) is necessary for the Project to comply with CESA.

COMMENT 4: Trail Usage

Issue: The proposed Project includes the development of a multi-use bicycle and pedestrian trail that could impact the state species of special concern California redlegged frog. California red-legged frog have the potential to move across trail. If bicyclists do not observe California red-legged frog on the trail, they have the potential

¹ Take is defined by Fish and Game Code § 86 as to "hunt, pursue, catch, capture, or kill, or attempt to hunt, pursue, catch, capture, or kill.

Mr. Dustin Robbins Federal Highways Administration – CFLHD November 24, 2020 Page 3 of 6

to disturb, injure, and/or kill California red-legged frogs.

Evidence of impacts: Amphibian mortality associated with bicycle and vehicle traffic is common on trails where such uses are allowed (Garcês et al. 2020).

1-4 (con't)

Recommendation to minimize significant impacts: CDFW recommends that the trail be limited to pedestrian use to minimize potential Project impacts to California redlegged frog.

COMMENT 5: San Francisco Garter Snake Status

Issue: The EA identifies San Francisco garter snake (*Thamnophis sirtalis tetrataenia*) as federally endangered and California state endangered. However, per Fish and Game Code 5050, San Francisco garter snake is also a fully protected species.

1-5

Recommendation: CDFW recommends that the EA revise the San Francisco garter snake status to federally endangered, California state endangered, and fully protected under Fish and Game Code 5050.

COMMENT 6: Tricolored Blackbird Status

Issue: The EA identifies tricolored blackbird (*Agelaius tricolor*) as a California state candidate and a CDFW species of special concern. However, on April 19, 2018, the California Fish and Game Commission listed tricolored blackbird as a threatened species under CESA.

1-6

Recommendation: CDFW recommends that the EA revise the tricolored blackbird status to California state threatened.

COMMENT 7: Townsend's Big-eared Bat Status

Issue: The EA identifies Townsend's big-eared bat (*Corynorhinus townsendii*) as a California state candidate threatened and a CDFW Species of special concern. However, Townsend's big-eared bat is no longer a state candidate threatened species.

-7

Recommendation: CDFW recommends that the EA revise the Townsend's big-eared bat status to a CDFW species of special concern.

COMMENT 8: Foothill Yellow-legged Frog Status

Issue: The EA identifies foothill yellow-legged frog (*Rana boylii*) as a CDFW species of special concern. However, on March 10, 2020 the California Fish and Game Commission listed the Southwest/South Coast, West/Central Coast, and East/Southern Sierra foothill yellow-legged frog clades as endangered and the Northeast/Northern Sierra and Feather River foothill yellow-legged frog clades as threatened species under

Mr. Dustin Robbins Federal Highways Administration – CFLHD November 24, 2020 Page 4 of 6

CESA.

Recommendation: CDFW recommends that the EA revise the foothill yellow-legged frog status to Southwest/South Coast, West/Central Coast, and East/Southern Sierra foothill yellow-legged frog clades as California state endangered and the Northeast/Northern Sierra and Feather River foothill yellow-legged frog clades as California state threatened.

1-8 (con't)

REGULATORY REQUIREMENTS

California Endangered Species Act

Please be advised that a CESA Permit must be obtained if the Project has the potential to result in "take" of plants or animals listed under CESA, either during construction or over the life of the Project. Issuance of a CESA Permit is subject to CEQA documentation; the CEQA document must specify impacts, mitigation measures, and a mitigation monitoring and reporting program. If the Project will impact CESA listed species, early consultation is encouraged, as significant modification to the Project and mitigation measures may be required in order to obtain a CESA Permit.

1-9

CEQA requires a Mandatory Finding of Significance if a project is likely to substantially impact threatened or endangered species (CEQA §§ 21001(c), 21083, and CEQA Guidelines §§ 15380, 15064, 15065). Impacts must be avoided or mitigated to less-than-significant levels unless the CEQA Lead Agency makes and supports Findings of Overriding Consideration (FOC). The CEQA Lead Agency's FOC does not eliminate the Project proponent's obligation to comply with Fish and Game Code § 2080.

Lake and Streambed Alteration Agreement

CDFW will require a Lake and Streambed Alteration (LSA) Agreement, pursuant to Fish and Game Code §§ 1600 et. seq. for Project-related activities within any 1600-jurisdictional waters within the proposed Project area. Notification is required for any activity that will substantially divert or obstruct the natural flow; change or use material from the bed, channel, or bank including associated riparian or wetland resources; or deposit or dispose of material where it may pass into a river, lake or stream. Work within ephemeral streams, washes, watercourses with a subsurface flow, and floodplains are subject to notification requirements. CDFW, as a Responsible Agency under CEQA, will consider the CEQA document for the Project. CDFW may not execute the final LSA Agreement until it has complied with CEQA (Public Resources Code § 21000 et seq.) as the responsible agency.

1-10

FILING FEES

Mr. Dustin Robbins Federal Highways Administration – CFLHD November 24, 2020 Page 5 of 6

CDFW anticipates that the Project will have an impact on fish and/or wildlife, and assessment of filing fees is necessary (Fish and Game Code, § 711.4; Pub. Resources Code, § 21089). Fees are payable upon filing of the Notice of Determination by the Lead Agency and serve to help defray the cost of environmental review by CDFW.

Thank you for the opportunity to comment on the Project's EA. If you have any questions, please contact Ms. Monica Oey, Environmental Scientist, at (707) 428-2088 or Monica.Oey@wildlife.ca.gov; or Mr. Wesley Stokes, Senior Environmental Scientist (Supervisory), at Wesley.Stokes@wildlife.ca.gov.

Sincerely,

Grug Erickson
Gregg Erickson
Regional Manager
Bay Delta Region

cc: California State Clearinghouse #2020100478

Chad Mitcham
US Fish and Wildlife Service
chad mitcham@fws.gov

Ryan Moroney
CA Coastal Commission
Ryan.Moroney@coastal.ca.gov

Kim Sanders Central Coast Regional Water Quality Control Board Kim.Sanders@waterboards.ca.gov

REFERENCES

- Garcês, A, F. Queiroga, J. Prada, and I. Pires. 2020. A review of the mortality of wild fauna in Europe in the last century: the consequences of human activity. Journal of Wildlife and Biodiversity 4(2): 34-55.
- Harrington, J. L., and M. R. Conover. 2006. Characteristics of ungulate behavior and mortality associated with fences. Wildlife Society Bulletin 34:1295–1305.
- Stuart, J. N., M. L. Watson, T. L. Brown, and C. Eustice. 2001. Plastic netting: An entanglement hazard to snakes and other wildlife. Herpetological Review 32:162–164.

Mr. Dustin Robbins Federal Highways Administration – CFLHD November 24, 2020 Page 6 of 6

van der Ree, R. 1999. Barbed wire fencing as a hazard for wildlife. The Victorian Naturalist 116:210–217.



November 25, 2020

Dustin Robbins, Project Manager Federal Highway Administration 12300 West Dakota Ave. Ste 380 Lakewood, Colorado 80228

Email: <u>dustin.robbins@dot.gov</u>

Re: North Coast Rail Trail Environmental Assessment

Dear Mr. Robbins,

Thank you for providing the Monterey Bay Air Resources District (Air District) with the opportunity to review and comment on the Federal Highway Administration (FHWA) Central Federal Lands Highway Division (CFLHD), and the Santa Cruz Regional Transportation Commission (RTC)'s North Coast Rail Trail Environmental Assessment. The Air District has reviewed the document and has the following comments:

General: (Section 2.4 and Table 2-3)

In addition to the permits and approvals required as listed on Table 2-3, please be advised of the necessary coordination with, and permit requirements through, the Air District for projects within the North Central Coast Air Basin.

Air Quality:

- Construction Dust (Section 2.1.4 and Table 2-2):
 - In an effort to mitigate any fugitive dust issues during the project's grading of 38 acres, ~44,000 cy of earthwork, excavating / removal operations of 4,000 cy of aggregate, asphalt and/or concrete, or any trenching/shoring/boring operations, the Air District would appreciate if Dust Mitigation Measures were employed such as listed in the Air District's 2008 CEQA Guidelines (Chapter 8) https://www.mbard.org/ceqa including:
 - Prohibit all grading activities during periods of high wind (over 15 mph)
 - Water all active construction areas at least twice daily. Frequency should be based on the type of operation, soil, and wind exposure.
 - Apply chemical soil stabilizers on inactive construction areas (disturbed lands within construction projects that are unused for at least four consecutive days)
 - Apply non-toxic binders (e.g., latex acrylic copolymer) to exposed areas after cut and fill operations, or hydro-seed area.
 - Maintain at least 2'0" of freeboard in haul trucks.
 - Cover all trucks hauling dirt, sand, or loose materials.
 - Plant vegetative ground cover in disturbed areas as soon as possible.
 - Cover inactive storage piles.
 - Install wheel washers or other appropriately effective track-out capture methods at the construction site for all exiting trucks.
 - Post a publicly visible sign which specifies the telephone number and person to contact regarding dust complaints. This person shall respond to complaints and take corrective action within 48 hours. The phone number of the Air District shall be visible to ensure compliance with Rule 402 (Nuisance)

• <u>Construction Equipment</u>:

The Air District suggests that when possible cleaner construction equipment be used for any construction project. This includes equipment that conforms to ARB's Tier 3 or Tier 4 emission standards. We further recommend that, whenever feasible, construction equipment use alternative fuels such as compressed natural gas, propane, electricity or biodiesel.

Vegetation Removal (Section 2.1.3.4) :

It is the Air District's preference that any vegetation removed in the course of this project be disposed of/recycled either as green waste or chipped and used onsite or taken to a waste facility to be reused / recycled. Any chipper used onsite must follow Air District permit requirements. If open burning is proposed for disposal of vegetation, contact the Air District to obtain a smoke management permit.

• <u>EV Charging Stations</u> (Section 2.1.2.3): - With the growing use of electric vehicles (EV), please consider making public EV charging stations available in parking areas. For information about potential electric infrastructure grant funding opportunities, please contact the Air District's Planning Division at (831) 647-9411.

Permits Required:

• <u>Portable Equipment</u>:

The Air District permits to operate, or statewide portable equipment registration, may be required for portable and/or auxiliary equipment such as engine generator sets and compressors. Please make sure to contact the Air District's Engineering Division at (831) 647-9411 to discuss if a Portable Registration is necessary for any portable equipment planned to be utilized for this project.

• Grading and Trenching Activities:

In the event any asbestos piping / material are uncovered as part of construction, earth moving and/or trenching, Air District rules may apply. Air District Rule 424 National Emissions Standards for Hazardous Air Pollutants can be found online at https://www.arb.ca.gov/drdb/mbu/cur.htm. Please contact Shawn Boyle or Cindy Searson at (831) 647-9411 for more information regarding these rules.

Should you have any questions, please contact me at (831) 647-9411 or cduymich@mbard.org .

Best Regards,

Huma

Christine Duymich, Air Quality Planner II Monterey Air Resources District

cc: David Frisbey, Shawn Boyle, Cindy Searson 2-2

2-3

2-4

From: Robbins, Dustin (FHWA)

To: Belish, Timberley (FHWA)

Subject: FW: PUBLIC COMMENT RE: SANTA CRUZ COUNTY NORTH COAST RAIL TRAIL ENVIRONMENTAL ASSESSMENT

Date: Monday, November 30, 2020 7:49:21 AM

From: Becky Steinbruner [mailto:ki6tkb@yahoo.com] **Sent:** Wednesday, November 25, 2020 5:58 PM

To: Robbins, Dustin (FHWA) <dustin.robbins@dot.gov>

Cc: Becky Steinbruner <ki6tkb@yahoo.com>

Subject: PUBLIC COMMENT RE: SANTA CRUZ COUNTY NORTH COAST RAIL TRAIL ENVIRONMENTAL

ASSESSMENT

CAUTION: This email originated from outside of the Department of Transportation (DOT). Do not click on links or open attachments unless you recognize the sender and know the content is safe.

Dear Mr. Robbins,

My comments regarding the Santa Cruz County North Coast Rail Trail Environmental Assessment are below. Please include them in the Record.

Thank you very much. Sincerely, Becky Steinbruner

Cumulative Projects list 3.12-1 (page 157)

Rail Service impacts need to also recognize the continued and existing ownership retained by Southern Pacific Railroad to control the final few hundred feet of the rail line near the former Cement Plant.

Please add projected growth in enrollment at the University of California at Santa Cruz (UCSC), anticipated to increase student population by 10,000 in the next 20 years. This significant increase in student and associated staff population would affect the intensity of use of the North Coast Rail Trail. The UCSC 2020-2040 Long Range Development Plan is due for release in December, 2020. https://www.cityonahillpress.com/2020/11/07/water-access-at-heart-of-ucsc-expansion-dispute/ Please include this in the analysis.

Also missing from the Cumulative Projects are the multiple dense housing projects currently under consideration by the City of Santa Cruz. There are at least 14 large projects shown on the Santa Cruz City Planning Department website: https://www.cityofsantacruz.com/government/city-departments/planning-and-community-developme 3-2 elopment-projects
Some include hundreds of small units (908 Ocean Sueet plans for 408 such units, and the two large projects on Front Street in the downtown area would also add over 400 units.) This is a significant increase in nearby urban growth that will impact the intensity of the North Coast Rail Trail use. Please include this in the analysis.

Mitigations

MM AES-3 armoring at base of coastal bluff near Davenport to stabilize the base of the slope...is this

3-1

3-2

2 1

allowed under current Santa Cruz County Local Coastal plan and Coastal Commission rulings?

MM AG-1 Preserving prime ag land. (page 167) 1.4 acres. Are you aware that the County of Santa Cruz is already preparing eminent doman actions for much more than 1.4 acres of farm land to prepare for this project? The County Board of Supervisors approved this action on November 17, 2020 in Consent Item #48:

DOC-2020-948 Adopt resolution consenting to the Santa Cruz County Regional Transportation
Commission's use of the power of eminent domain to acquire portions of real property necessary for construction of the North Coast Rail Trail Project, pursuant

3-5

According to the documents in the staff report, this would remove much more than 1.4 acres of farm land, as is stated in the MM AG-1 mititgation language. Please coordinate and clarify this issue with the Santa Cruz County Board of Supervisors.

Voters passed Measure J in 1980 to preserve agricultural land, so this action needs to comply with that edict. Please preserve all agricultural lands and if a conservation easement agreement is developed, the agricultural land preserved should be on the North Coast, not in another area of the County.

MM AG-3(a) page 167 Please clarify how agricultural pesticide applications necessary for crop production would occur during construction of the rail trail. The current mitigation language only addresses staging impacts during harvest but does not address the need for construction to halt during and following chemical applications to the crops nearby. I request that any and all agreements of this type be vetted by the North Coast farmers who own the agriculturual property affected.

3-6

MM AG-3(c) Page 168 The mitigation measure states the *Trail Manager* will collect all garbage from the 23 trash receptacles at least twice weekly from along the trail and in the three parking lots. The *Trail Operator* shall make sure the litter in fields is from the trail use and remove it from field within reasonable amount of time. What is difference between Trail Manager and Trail Operator? How would it be determined whether or not the litter resulted from trail users?

3-7

MM CR-1(a) (Page 179) Six historic interpretive panels to be installed. I respectfully request that all interpretive panel materials text and design be reviewed and approved by the Santa Cruz County Historic Resources Commission before implementation of this mitigation measure.

3-8

(Page 100) Discussion of Interpretive Panels. Mitigations CR-1(a) Please consult with local Davenport historian Ms. Alverda Orlando and the Santa Cruz County Historic Resources Commission.

3-9

CR-2(b) and CR-1 Please add the requirement that local Native American Observers Ms. Ann Marie Sayers and Ms. Kanyon Sayers are required to be on site during all earth distrubances in sensitive areas.

Chapter 3.6.2.1 Hazardous Association With Adjacent Agricultural Operations (pages 110 and 113))

Even though the CalEPA study determined that the degree of exposure to Telone II by trail users is not a helath risk for adults or chilren, I feel that when farmers need to apply Telone II, the trail must be closed to public use. This will avoid any possible harm to any trail useers who may have compromised immune systems or otherwise fragile health issues that could cause them to be at risk and therefore causing potential liability problems for the North Coast farmers. When there is such chemical application in the trail area, the trail must be posted and closed from all access points in the affected area.

3-10

Chapter 3.6.2.2 Hazardous Association with Historic Railroad Uses
Please explain the hazard imposed by the Underground Storage Tank (UST) at milepost 26.69 and
engine house. The 1997 Pghase I analysis and supporting documentation of the RTC rail line purchase
needs better discussion. Footnote #3 regarding Arsenic levels varied in Phase II ESA documentation,

3-11 calling for additional ESA sampling that was done in 2009. Please provide better documentation and (con't) discussion of this Arsenic analysis and what the source of the background levels used was. (14.4 mg.kg). (Page 108) What was the source of information to determine the UST geophysical survey done? Did the team use Sanborn Insurance mapts? I request that further evaluation using magnetic resonance analysis be done to determine the potential UST location because of the likely contamination a 3-12 construction crew would encounter if a buried tank were to be found during excavation work. Such was the case at the Aptos Village Project in 2016 during work there. There were also high levels of lead associated with teh historic railroad uses there, requiring a deed restriction. Will there be problems with lead in the trail area excavation construction zones that could cause 3-13 construction workers to be placed at risk? Chapter 3.6.2.3 Hazardous Materials Sites (page 108) The information states the UST case was closed. According to Santa Cruz County Environmental Resources Director John Ricker, there are many UST sites that are closed due to economics, but have not been remediated. He made this comment regarding teh Soquel Creek Water District Draft EIR for the PureWater Soquel Project. The documentation states on Map ID3 that the UST case is a closed case (Lorenzi Ranch) in 1992, but makes no mention of remediation. 3-14 Likewise, Map ID6 shows the Fambrini site as closed in 2014 after being open case for ten years, but no mention of remediation. Map ID 23 (Page 109)(Lundberg Studios?) was a glass blowing business with unknown contamination. Because there likely is still contamination of unknown levels in these soils, please conduct further testing that would assure construction crews would have the proper and necessary levels of training and certification to safely handle any contaminated soils within the Project boundaries. This is important for the health and safety of the construction crews, nearby residents and farmworkers, adn the environment of the area. (Page 114) Historic Use hazards were not shown to be a problem in Phase II work that woud require 3 - 15further tests, but soil mitigation for potential pproblems discovered are stated as HAZ 4(a) and HAZ 4(b). Please state the criteria for the triggers that woud cause these mitigations to be implemented. Mitigation HWQ-1(d) General Concern Regarding Increased Impervious Surfaces Please use decomposed granite for new parking suraces rather than imperious paving. Concern about deep excavation(page 126) The report states the typical excavation depth will be 2' but in some areas it would be 10' to 48' and could be in highly sensitive paleological areas. Please discuss this more thoroughly and require a State-licensed adn experienced professional and native American observor be on site at the ground disturbance at all times during such excavation work. Mitigation CR-3 describes monitoring during construction but is not really clear about the qualifications or experience levels of the observors. (page 97) While the report cites Gary Griggs as an historical authority, he is not. His expertistise is as a Marine Biologist, not an historian. https://www.linkedin.com/in/gary-griggs-10411628 (Page 100) "Fencing between trail and rail line would be instralled in a phased approach, when the rail line becomes active." Will there be fencing to prevent intrusion fromt eh trail users into agricultural 3-19 areas? Because there are no bathrooms along the trail. desperate trail users would be likely to use the crops along the way as cover to relieve themselves and potentially cause the farmers tremendous liability

for *E. coli* contamination resulting.

Please fence the trail from the agricultural areas to protect the North Coast farmers and their lands from trespassing by trail users. Please use fencing that is visually unobstrusive and would allow small m amphibians and reptiles to safely pass through unharmed and unobstructed.

Thank you for the opportunity to comment on this Project.

Sincerely, Becky Steibnrubner 3441 Redwood Drive Aptos, CA 95003 ki6tkb@yahoo.com 831-685-2915 November 25, 2020

Via email to:

dustin.robbins@dot.gov

As a resident of the area where the project will be implemented I submit the following comments on the EA for the North Coast Rail Trail CA FLAP SCR T5(1):

The project purports to enhance access to Federal lands that are adjacent to the proposed trail. The Cotoni-Coast Dairies National Monument (C-CDNM) is separated from the rail corridor by state Highway One, thus not adjacent to the project corridor. The Bureau of Land Management's Preferred Alternative in the Draft Resource Management Plan Amendment proposes to provide connection to the Rail Trail and develop access to the Monument by way of a new access point to Highway One near Yellow Bank Creek, and utilize parking in the unimproved lot at Yellow Bank/Panther Beach, increasing demand for parking at a location where the Regional Transportation Commission/ FHWA-CFLHD plans to reduce parking spaces. The BLM's Preferred Alternative suggests that a pedestrian overpass would be provided. This would serve to actualize access to Federal Land, the goal of a FLAP grant. Yet there is no discussion of an overpass in the RTC's proposals. Any plans for improvements should be coordinated with the BLM and be developed with review and oversight by CalTrans (as suggested in an Oct. 28, 2020 CalTrans letter to BLM planning staff) to ensure the safety of visitors and through traffic.

4-1

It is clear that the rail trail and the opening of the C-CDNM to public access will increase demand for parking, especially since the BLM wants to charge fees to park in their lots, which will cause many visitors to seek parking on highway shoulders. The RTC consultants' traffic projections were based on very limited observations and instead rely on projections from dated studies that could not have anticipated the advent of cell service on the North Coast, the initiation of the Coast Commission's "Your Coast" iPhone app, and the effects of "Selfie Tourism". Additionally, professional peer review documents submitted to the BLM during the public comment period found significant flaws in their traffic study. This deficiency is a significant problem that endangers the safety of visitors.

4-2

Additionally, since much money will be invested to widen the rail corridor in anticipation of an excursion train, the EA should not assume that overflow visitors can "readily" access the trail from the shoulder of Highway One (pg. 144) since initiation of train service will require the installation of fencing.

1-3

Since funding for the project has been paused, the RTC and FHWA-CFLHD should likewise pause this EA to realize improvements that will provide safe access from Highway One to BOTH the RTC parking areas AND to the Federal land the FLAP grant was supposed to make accessible.

4-4

Yours,

Marty Demare



APPENDIX D NRCS CPA – 106 FORM



(Rev. 1-91)

FARMLAND CONVERSION IMPACT RATING FOR CORRIDOR TYPE PROJECTS

PART I (To be completed by Federal Agency)			3. Date of Land Evaluation Request				4. Sheet 1 o	f
1. Name of Project			5. Federal Agency Involved					
2. Type of Project			6. County and State					
PART II (To be completed by NRCS)			Date Request Received by NRCS			2. Person Completing Form		
3. Does the corridor contain prime, unique statewide or local important farmlan (If no, the FPPA does not apply - Do not complete additional parts of this for			YES I I NO I I			4. Acres Irrigated Average Farm Size		
5. Major Crop(s)				nment Jurisdiction		7. Amount of Farmland As Defined in FPPA		
		Acres:	%			Acres: %		
Name Of Land Evaluation System L	Jsed	9. Name of Loca	al Site Asse	ssment System		10. Date Land Evaluation Returned by NRCS		
PART III (To be completed by Fe	deral Agency)			Alternative Corridor For Segment Corridor A			Corridor D	
A. Total Acres To Be Converted Dire	ectly							
B. Total Acres To Be Converted Indi	rectly, Or To Receive :	Services						
C. Total Acres In Corridor	<u> </u>							
PART IV (To be completed by N	RCS) Land Evaluati	ion Information	า					
A. Total Acres Prime And Unique Fa	armland							
B. Total Acres Statewide And Local	Important Farmland							
C. Percentage Of Farmland in Cour	nty Or Local Govt. Uni	t To Be Converte	ed					
D. Percentage Of Farmland in Govt.	Jurisdiction With Same	e Or Higher Relat	tive Value					
PART V (To be completed by NRCS value of Farmland to Be Serviced of	•							
PART VI (To be completed by Fed	•	T T	Maximum					
Assessment Criteria (These criter	• • • • • • • • • • • • • • • • • • • •		Points					
1. Area in Nonurban Use			15					
2. Perimeter in Nonurban Use			10					
Percent Of Corridor Being Fair	rmed		20					
4. Protection Provided By State	And Local Governmen	t	20					
5. Size of Present Farm Unit Con	mpared To Average		10					
6. Creation Of Nonfarmable Farr			25					
7. Availablility Of Farm Support	Services		5					
8. On-Farm Investments			20					
9. Effects Of Conversion On Far	•		25					
10. Compatibility With Existing A	-		10					
TOTAL CORRIDOR ASSESSMI			160					
PART VII (To be completed by Fe	deral Agency)							
Relative Value Of Farmland (From			100					
Total Corridor Assessment (From Part VI above or a local site assessment)			160					
TOTAL POINTS (Total of above 2 lines)			260					
1. Corridor Selected:	Total Acres of Farr Converted by Proje		3. Date Of	Selection:	4. Was	A Local Si	te Assessment Use	d?
	, ,					YES [NO 🗌	
5. Reason For Selection:		<u>'</u>						
Signature of Person Completing this	Part:					DATE		
NOTE: Complete a form for ea	ach cogmont with	mara than an	Altornat	o Corridor				

CORRIDOR - TYPE SITE ASSESSMENT CRITERIA

The following criteria are to be used for projects that have a linear or corridor - type site configuration connecting two distant points, and crossing several different tracts of land. These include utility lines, highways, railroads, stream improvements, and flood control systems. Federal agencies are to assess the suitability of each corridor - type site or design alternative for protection as farmland along with the land evaluation information.

(1) How much land is in nonurban use within a radius of 1.0 mile from where the project is intended?
 More than 90 percent - 15 points
 90 to 20 percent - 14 to 1 point(s)
 Less than 20 percent - 0 points

(2) How much of the perimeter of the site borders on land in nonurban use? More than 90 percent - 10 points 90 to 20 percent - 9 to 1 point(s) Less than 20 percent - 0 points

(3) How much of the site has been farmed (managed for a scheduled harvest or timber activity) more than five of the last 10 years?

More than 90 percent - 20 points
90 to 20 percent - 19 to 1 point(s)

90 to 20 percent - 19 to 1 point(s Less than 20 percent - 0 points

(4) Is the site subject to state or unit of local government policies or programs to protect farmland or covered by private programs to protect farmland?

Site is protected - 20 points Site is not protected - 0 points

(5) Is the farm unit(s) containing the site (before the project) as large as the average - size farming unit in the County? (Average farm sizes in each county are available from the NRCS field offices in each state. Data are from the latest available Census of Agriculture, Acreage or Farm Units in Operation with \$1,000 or more in sales.)
As large or larger - 10 points

Below average - deduct 1 point for each 5 percent below the average, down to 0 points if 50 percent or more below average - 9 to 0 points

(6) If the site is chosen for the project, how much of the remaining land on the farm will become non-farmable because of interference with land patterns?

Acreage equal to more than 25 percent of acres directly converted by the project - 25 points

Acreage equal to between 25 and 5 percent of the acres directly converted by the project - 1 to 24 point(s)

Acreage equal to less than 5 percent of the acres directly converted by the project - 0 points

(7) Does the site have available adequate supply of farm support services and markets, i.e., farm suppliers, equipment dealers, processing and storage facilities and farmer's markets?

All required services are available - 5 points

Some required services are available - 4 to 1 point(s)

No required services are available - 0 points

(8) Does the site have substantial and well-maintained on-farm investments such as barns, other storage building, fruit trees and vines, field terraces, drainage, irrigation, waterways, or other soil and water conservation measures?

High amount of on-farm investment - 20 points Moderate amount of on-farm investment - 19 to 1 point(s)

No on-farm investment - 0 points

(9) Would the project at this site, by converting farmland to nonagricultural use, reduce the demand for farm support services so as to jeopardize the continued existence of these support services and thus, the viability of the farms remaining in the area? Substantial reduction in demand for support services if the site is converted - 25 points

Some reduction in demand for support services if the site is converted - 1 to 24 point(s)

No significant reduction in demand for support services if the site is converted - 0 points

(10) Is the kind and intensity of the proposed use of the site sufficiently incompatible with agriculture that it is likely to contribute to the eventual conversion of surrounding farmland to nonagricultural use?

Proposed project is incompatible to existing agricultural use of surrounding farmland - 10 points

Proposed project is tolerable to existing agricultural use of surrounding farmland - 9 to 1 point(s)

Proposed project is fully compatible with existing agricultural use of surrounding farmland - 0 points

APPENDIX E AGENCY CORRESPONDENCE





Central Federal Lands Highway Division

12300 West Dakota Avenue Suite 280 Lakewood, CO 80228

February 1, 2021

In Reply Refer To: HFPM-16

Mr. Chris Spohrer District Superintendent Dept. of Parks and Recreation, Santa Cruz District 303 Big Trees Park Road Felton, CA 95018

Re: FHWA Section 4(f) Concurrence Request for the North Coast Rail Trail Project

Dear Mr. Spohrer,

The Federal Highways Administration (FHWA) Central Federal Lands Highway Division (CFLHD), in cooperation with the Santa Cruz County Regional Transportation Commission (RTC), proposes the development of the North Coast Rail Trail Project along 7.5-miles of the existing rail corridor parallel to the coastline and Highway 1 in northern Santa Cruz County. The Project would provide an accessible bicycle/pedestrian path for active transportation, recreation, and environmental and cultural education along the existing rail corridor between Wilder Ranch State Park and Davenport, CA, consistent with the Monterey Bay Sanctuary Scenic Trail (MBSST) Network Master Plan. The Project would include a paved path with striping, parallel unpaved path and/or shoulder, and parking improvements with trail connections at three locations along the alignment.

The Federal Highway Administration (FHWA) is responsible for compliance with Section 4(f) of the U.S. Department of Transportation Act of 1966 which established the requirement for consideration of park and recreational lands, wildlife and waterfowl refuges, and historic sites in transportation project development. The law, now codified in 49 U.S.C §303 and 23 U.S.C §138, is implemented by FHWA through the regulation 23 CFR 774.

Within the Project Area, FHWA-CFLHD identified Wilder Ranch State Park and numerous trails and beaches that are managed by CA Department of Parks and Recreation as potential 4(f) resources. Table 1 provides a list of these resources and a summary of the impact to them under Section 4(f) regulations. Based on available information, FHWA-CFLHD determined that the Proposed Project qualifies for an exception to Section 4(f) use.

The regulation at 23 CFR Part 774 defines several exceptions to Section 4(f) use. Two exceptions that are relevant to this Section 4(f) evaluation are summarized below.

- Temporary occupancy exception
- Transportation enhancement

Table 1 - Section 4(f) Resources within the Project Area under CA Department of Parks and Recreation Jurisdiction

Property	Type of Resource	Section 4(f) Impact		
Wilder Ranch State Park	State Park	Enhancement/Exception 23 CFR 774.13(g)		
California Coastal Trail	Recreational: Coastal bluff trail approximately 5.5 miles between Wilder Ranch and Davenport. There are approximately 26 access points to the coastal trail along the Project corridor.	Temporary occupancy/ Exception 23 CFR 774.13(d)		
Wilder Ranch Trails Old Cove Landing Trail	Recreational: Old Cove Landing Trail is a coastal bluff trail approximately 1.5 miles long with two access locations along the Project corridor.	Temporary occupancy/ Exception 23 CFR 774.13(d)		
Wilder Ranch State Park Beaches Shark Fin Cove Panther Laguna Creek Four Mile Three Mile Strawberry Sand Plant Fern Grotto	Recreational: Public beaches	Temporary occupancy/ Exception 23 CFR 774.13(d)		

Temporary Occupancy Exception

The regulation at 23 CFR Section 774.13(d) excepts from the requirements of Section 4(f) temporary occupancies of land that are so minimal as to not constitute a use within the meaning of Section 4(f). The following conditions must be satisfied:

- (i) Duration must be temporary, i.e., less than the time needed for construction of the project, and there should be no change in ownership of the land;
- (ii) Scope of the work must be minor, i.e., both the nature and the magnitude of the changes to the section 4(f) resource are minimal;
- (iii) There are no anticipated permanent adverse physical impacts, nor will there be interference with the activities or purposes of the resource, on either a temporary or permanent basis;
- (iv) The land being used must be fully restored, i.e., the resource must be returned to a condition which is at least as good as that which existed prior to the project; and
- (v) There must be documented agreement of the appropriate Federal, State, or local officials having jurisdiction over the resource regarding the above conditions.

Temporary occupancies of this kind can occur during the construction process and, if they truly cause no interference, are excepted from the requirement for Section 4(f) approval. As stated in the regulations,

temporary occupancy also requires written concurrence from the officials with jurisdiction if the exception criteria listed above are applied. If all of the conditions in Section 774.13(d) are met, the temporary occupancy does not constitute a use. However, if one or more of the conditions for the exception cannot be met, then the temporary occupancy of the Section 4(f) property is considered a "use" by the project even though the duration of on-site activities would be temporary and the ownership of the property would not change.

Transportation Exception

The regulation at 23 CFR Section 774.13(g)(1) states that if the use of the Section 4(f) property is for the purpose of preserving and enhancing an activity, feature, or attribute that qualifies the property for Section 4(f) protection then it is excepted from Section 4(f) approval. The official(s) with jurisdiction over the Section 4(f) property must concur in writing with this assessment.

It is the opinion of FHWA-CFLHD that the impacts resulting from construction of the Proposed Project meet the conditions of an exception to the Section 4(f) requirements approval under 23 CFR 774.13(d) for recreational resources and 774.13(g) for Wilder Ranch State Park, as described below.

Section 4(f) Resources and Findings

Wilder Ranch State Park

The 7.5-mile multi-use trail under the Proposed Project would be constructed predominantly on publicly-owned land, with the alignment within or adjacent to RTC-owned rail corridor and through land owned by the California Department of Parks and Recreation, Wilder Ranch State Park, including the Coast Dairies property.

The Wilder Ranch State Park General Plan (1980) recognizes the potential of Wilder Ranch State Park, at the southern terminus of the Project, to help meet California's recreation demands. The plan establishes goals to provide recreational opportunities for day and overnight use, protect cultural and natural resources, and provide educational elements throughout the park for both cultural and natural resources. While preserving and enhancing natural resources, the plan also acknowledges the historical use of the site for agricultural purposes and plans for the retention of agricultural crop production in the park through management of lease holds to farmers. The plan establishes recreational provisions that include walking, hiking, mountain biking, and equestrian use interspersed with educational opportunities.

The proposed multi-use trail would extend predominantly through undeveloped open space and agricultural land. A portion of the proposed trail at the southern end of the project area would incorporate portions of a trail and roadway at Wilder Ranch that are used by the public and State Park staff. Overall, the Proposed Project would incorporate approximately 15.9 acres of State Park land for development of the trail.

The Proposed Project would result in the conversion of existing open space and recreational lands to a multi-use trail within Wilder Ranch State Park. The purpose of the Proposed Project is to provide a safe and sustainable trail for recreationists of all abilities. The multi-use trail would improve pedestrian and bicycle safety and improve the trail system linkage with other existing and future planned trails in the area.

Therefore, it has been determined that the Proposed Project qualifies for the Section 4(f) exception per 23 CFR 774.13(g).

Recreational Resources

The Proposed Project multi-use trail would extend 7.5 miles along the coastal side of Highway 1 crossing through open space and agricultural land. The proposed multi-use trail would provide access to areas that are regularly used by recreators to access additional trails located adjacent to agricultural lands and along the coastal bluffs, local beaches, and the coastline.

Trails

The Proposed Project alignment is adjacent to approximately seven miles of coastal bluff trails, including the Ohlone Bluff Trail and the Old Cove Landing Trail, which are managed for recreational use by California Department of Parks and Recreation. The proposed multi-use trail would provide direct access to the coastal bluff trails.

During construction, access to portions of the coastal bluff trails may be restricted thus resulting in temporary closures of trails. However, recreational activities such as hiking, biking, and sight-seeing, that warrant protection under Section 4(f) would not be adversely affected because there are miles of trails that can continue to be accessed and used. Closures to portions of the bluff trails would be temporary only lasting while construction of the multi-use trail is taking place in that location. The restricted access would not last the duration of construction. For the majority of the construction, access restrictions to a portion of the coastal bluff trails would be less than 30 days. In areas where construction activity is more complex, for example when building slope stabilization features, access restrictions in those areas may extend up to 60 days. Coastal bluff trails in other portions of the Project corridor where construction activity is not underway would be accessible, within a relatively short distance, so that visitors could continue to experience hiking, biking and scenic views. Therefore, the activities that warrant protection under Section 4(f) are not anticipated to be adversely affected.

Beaches

The beaches within Wilder Ranch State Park are managed for recreational purposes under the Wilder Ranch General Management Plan. These beaches include Shark Fin Cove, Panther, Laguna Creek, Four Mile, Three Mile, Strawberry, Sand Plant and Fern Grotto. Wilder Beach is closed to the public as it is managed as a nature reserve. Since it is closed to the public it is not considered further in this evaluation.

Similar to the impacts to trails, access to beaches adjacent to the Project corridor may be temporarily restricted during construction. However, access would be permitted on weekends throughout the construction period, so that access is never restricted more than five days. With 10 beaches along the Project corridor, if one beach is restricted, nine others would be available. Therefore, given the continued access to beaches within a relatively short distance during construction, the activities that warrant protection under Section 4(f) are not anticipated to be adversely affected.

Overall, the Proposed Project would have no long-term impact to trail and beach recreation activities or facilities.

Temporary Access Conditions Being Met

23 CFR 774.13(d) states:

A temporary occupancy of land is so minimal that it does not constitute a use within the meaning of section 4(f) when the following conditions are satisfied:

(i) Duration must be temporary, i.e., less than the time needed for construction of the project, and there should be no change in ownership of the land;

The total timeline for construction of the Proposed Project would be approximately 12 months. The temporary impact to access to recreational trails is anticipated to be less than two months. The restriction to access to beaches would be no more than five days, as access to beaches would not be restricted during weekends.

(ii) Scope of the work must be minor, i.e., both the nature and the magnitude of the changes to the section 4(f) resource are minimal;

There would be no physical changes to the beaches adjacent to the Project corridor. Access locations to the coastal bluff trails would be altered by grading to allow a safe transition from the Proposed multi-use trail to the bluff trails. These transitional areas would be less than 50 feet wide constituting a minor change.

(iii) There are no anticipated permanent adverse physical impacts, nor will there be interference with the activities or purposes of the resource, on either a temporary or permanent basis;

No permanent adverse physical impacts will occur. No interference with the protected activities will occur on either a temporary or permanent basis. As stated above, there would be trails and beaches open for recreational activities throughout construction adjacent to the Project corridor, even if a portion of another trail or a beach is closed during construction.

(iv) The land being used must be fully restored, i.e., the resource must be returned to a condition which is at least as good as that which existed prior to the project; and

Beaches will not be physically impacted as a result of the Proposed Project. In areas where coastal bluff trails intersect with the Proposed multi-use trail, the bluff trail access will be graded to allow for a safe transition, leaving the access point in a better condition than currently exists.

(v) There must be documented agreement of the appropriate Federal, State, or local officials having jurisdiction over the resource regarding the above conditions.

This letter, once signed, will serve as documented agreement that the official with jurisdiction over the recreational resources is in agreement with the above conditions.

Therefore, the temporary use of the trails and beaches is exempt from further Section 4(f) evaluation.

This letter serves as a request for written agreement in the form of a signature in the spaces provided below by the official with jurisdiction over Wilder Ranch State Park, indicating that your agency agrees with FHWA-CFLHD's determination that

- 1. The proposed North Coast Rail Trail Project qualifies for a 4(f) exception under 23 CFR 774.13 (g).
- 2. FHWA has met the conditions of the temporary occupancy exception under 23 CFR 774.13 (d).

We will maintain a copy of this letter in the project file.

After signing and dating this letter, please return a copy within 15 days of the date of this letter via email (timberley.belish@dot.gov) or U.S. Postal Service to the following address:

Timberley Belish 12300 West Dakota Avenue, Suite 380 Lakewood, CO 80228 We would like to thank the CA Department of Parks and Recreation Staff for their cooperation with this project. Please contact me if you have any questions regarding this matter. I can be reached at (720) 963-3586 or you may also contact Timberley Belish, Environmental Protection Specialist, at 720-963-3683 (email: Timberley.belish@dot.gov).

Sincerely,

TIMBERLEY BELISH Digitally signed by TIMBERLEY BELISH Date: 2021.02.01 13:13:27 -07'00'

for Dustin Robbins Project Manager As the official with authority over Wilder Ranch State Park, I acknowledge that the FHWA is seeking concurrence as the official with jurisdiction that the proposed multi-use trail construction enhances the activities, features, and/or attributes that qualify Wilder Ranch State Park for Section 4(f) protection as noted under 23 CFR 774.13(g)(1).

As the official with authority over Wilder Ranch State Park, I also acknowledge that the FHWA is seeking concurrence as the official with jurisdiction that FHWA has meet the conditions of the temporary occupancy exception (23 CFR 774.13(d)).

Chris Spohrer
Occusigned by:
Occusigned by:
Chris Spohrer
Occusigned by:
Occusig



Central Federal Lands Highway Division

12300 West Dakota Avenue Suite 280 Lakewood, CO 80228

February 1, 2021

In Reply Refer To: HFPM-16

Mr. Jeff Gaffney, Director Santa Cruz County Department of Parks and Recreation 979 17th Avenue, Santa Cruz, CA 95062

Re: FHWA Section 4(f) Concurrence Request for the North Coast Rail Trail Project

Dear Mr. Gaffney,

The Federal Highways Administration (FHWA) Central Federal Lands Highway Division (CFLHD), in cooperation with the Santa Cruz County Regional Transportation Commission (RTC), proposes the development of the North Coast Rail Trail Project along 7.5-miles of the existing rail corridor parallel to the coastline and Highway 1 in northern Santa Cruz County. The Project would provide an accessible bicycle/pedestrian path for active transportation, recreation, and environmental and cultural education along the existing rail corridor between Wilder Ranch State Park and Davenport, CA, consistent with the Monterey Bay Sanctuary Scenic Trail (MBSST) Network Master Plan. The Project would include a paved path with striping, parallel unpaved path and/or shoulder, and parking improvements with trail connections at three locations along the alignment. A depiction of the Project area can be found on the enclosed map.

The Federal Highway Administration (FHWA) is responsible for compliance with Section 4(f) of the U.S. Department of Transportation Act of 1966 which established the requirement for consideration of park and recreational lands, wildlife and waterfowl refuges, and historic sites in transportation project development. The law, now codified in 49 U.S.C §303 and 23 U.S.C §138, is implemented by FHWA through the regulation 23 CFR 774.

Within the Project Area, FHWA-CFLHD identified portions of beaches along the Project alignment that are managed by the County of Santa Cruz as potential 4(f) resources. The beaches include Davenport Beach and Bonny Doon Beach. The Proposed Project will have short duration and temporary impacts to access to these beaches during the construction period.

While Section 4(f) expressly prohibits USDOT agencies from using land from significant publicly owned parks, recreation areas, wildlife & waterfowl refuges or any significant historic site, certain exceptions such as temporary occupancy, apply. Per 23 CFR 774.13 (d), Section 4(f) does not apply to temporary occupancies of land if certain specific conditions are met.

The regulation at 23 CFR Section 774.13(d) excepts from the requirements of Section 4(f) temporary occupancies of land that are so minimal as to not constitute a use within the meaning of Section 4(f). The following conditions must be satisfied:

- (i) Duration must be temporary, i.e., less than the time needed for construction of the project, and there should be no change in ownership of the land;
- (ii) Scope of the work must be minor, i.e., both the nature and the magnitude of the changes to the section 4(f) resource are minimal;
- (iii) There are no anticipated permanent adverse physical impacts, nor will there be interference with the activities or purposes of the resource, on either a temporary or permanent basis;
- (iv) The land being used must be fully restored, i.e., the resource must be returned to a condition which is at least as good as that which existed prior to the project; and
- (v) There must be documented agreement of the appropriate Federal, State, or local officials having jurisdiction over the resource regarding the above conditions.

Temporary occupancies of this kind can occur during the construction process and, if they truly cause no interference, are excepted from the requirement for Section 4(f) approval. As stated in the regulations, temporary occupancy also requires written concurrence from the officials with jurisdiction if the exception criteria listed above are applied. If all of the conditions in Section 774.13(d) are met, the temporary occupancy does not constitute a use. However, if one or more of the conditions for the exception cannot be met, then the temporary occupancy of the Section 4(f) property is considered a "use" by the project even though the duration of on-site activities would be temporary and the ownership of the property would not change.

It is the opinion of FHWA-CFLHD that the impacts resulting from construction of the Proposed Project meet the conditions of an exception to the Section 4(f) requirements approval under 23 CFR 774.13(d) for the Santa Cruz County beaches, as described below.

Section 4(f) Resources and Findings

Santa Cruz County beaches adjacent to the proposed multi-use trail include Davenport and Bonny Doon. The county beaches are managed under the North Coast Beaches Master Plan (Santa Cruz County 1989) for recreational uses.

During construction of the multi-use trail, access to beaches adjacent to the Project corridor may be temporarily restricted. However, access would be permitted on weekends throughout the construction period, so that access is never restricted more than five days. With 10 beaches along the Project corridor, if one beach is restricted, nine others would be available. Therefore, given the continued access to beaches within a relatively short distance during construction, the activities that warrant protection under Section 4(f) are not anticipated to be adversely affected.

Overall, the Proposed Project would have no long-term impact to beach recreation activities or facilities.

Temporary Access Conditions Being Met

23 CFR 774.13(d) states:

A temporary occupancy of land is so minimal that it does not constitute a use within the meaning of section 4(f) when the following conditions are satisfied:

(i) Duration must be temporary, i.e., less than the time needed for construction of the project, and there should be no change in ownership of the land;

The total timeline for construction of the Proposed Project would be approximately 12 months. The temporary impact to access to recreational trails is anticipated to be less than two months. The restriction to access to beaches would be no more than five days, as access to beaches would not be restricted during weekends.

(ii) Scope of the work must be minor, i.e., both the nature and the magnitude of the changes to the section 4(f) resource are minimal;

There would be no physical changes to the beaches adjacent to the Project corridor. Access locations to the coastal bluff trails would be altered by grading to allow a safe transition from the Proposed multi-use trail to the bluff trails. These transitional areas would be less than 50 feet wide constituting a minor change.

(iii) There are no anticipated permanent adverse physical impacts, nor will there be interference with the activities or purposes of the resource, on either a temporary or permanent basis;

No permanent adverse physical impacts will occur. No interference with the protected activities will occur on either a temporary or permanent basis. As stated above, there would be trails and beaches open for recreational activities throughout construction adjacent to the Project corridor, even if a portion of another trail or a beach is closed during construction.

(iv) The land being used must be fully restored, i.e., the resource must be returned to a condition which is at least as good as that which existed prior to the project; and

Beaches will not be physically impacted as a result of the Proposed Project. In areas where coastal bluff trails intersect with the Proposed multi-use trail, the bluff trail access will be graded to allow for a safe transition, leaving the access point in a better condition than currently exists.

(v) There must be documented agreement of the appropriate Federal, State, or local officials having jurisdiction over the resource regarding the above conditions.

This letter, once signed, will serve as documented agreement that the official with jurisdiction over the recreational resources is in agreement with the above conditions.

Therefore, the temporary use of the trails and beaches is exempt from further Section 4(f) evaluation.

This letter serves as a request for written agreement in the form of a signature in the spaces provided below by the official with jurisdiction indicating that your agency agrees with FHWA-CFLHD's determination that FHWA has met the conditions of the temporary occupancy exception under 23 CFR 774.13 (d).

We will maintain a copy of this letter in the project file.

After signing and dating this letter, please return a copy within 15 days of the date of this letter via email (timberley.belish@dot.gov) or U.S. Postal Service to the following address:

Timberley Belish 12300 West Dakota Avenue, Suite 380 Lakewood, CO 80228

We would like to thank the Santa Cruz County Staff for their cooperation with this project. Please contact me if you have any questions regarding this matter. I can be reached at (720) 963-3586 or you may also contact Timberley Belish, Environmental Protection Specialist, at 720-963-3683 (email: Timberley.belish@dot.gov).

Sincerely,

TIMBERLEY BELISH

Digitally signed by TIMBERLEY BELISH Date: 2021.02.01 12:15:28 -07'00'

for Dustin Robbins Project Manager As the Director of Santa Cruz County Department of Parks, Open Space, and Cultural Services, I hereby concur that the Proposed Project, as described and shown in the enclosed exhibit, would not adversely affect the activities, features, and attributes that qualify the property for protection under Section 4(f) of the Transportation Act on either a temporary or permanent basis.

DocuSigned by:	
Jeff Gaffney	2/1/2021
Jeff Gaffney	Date
Director, Santa Cruz County	
Department of Parks and Recreation	



DEPARTMENT OF PARKS AND RECREATION OFFICE OF HISTORIC PRESERVATION

Armando Quintero, Director

Julianne Polanco, State Historic Preservation Officer
1725 23rd Street, Suite 100, Sacramento, CA 95816-7100
Telephone: (916) 445-7000 FAX: (916) 445-7053
calshpo.ohp@parks.ca.gov www.ohp.parks.ca.gov

August 10, 2021

VIA EMAIL

In reply refer to: FHWA 2021 0402 001

Mr. Dustin Robbins
Project Manager
Central Federal Lands Highway Division
Federal Highway Administration
12300 West Dakota Avenue, Suite 380
Lakewood, CO 80228-2583

Subject: Determinations/Findings of Eligibility and Effect for the Proposed North Coast

Rail Trail Project, Santa Cruz County, CA

Dear Mr. Robbins:

The Federal Highway Administration Central Federal Lands Highway Division (FHWA) is initiating consultation regarding the above project in order to comply with Section 106 of the National Historic Preservation Act and implementing regulations codified at 36 CFR Part 800. As part of your documentation the FHWA submitted the *Monterey Bay Sanctuary Scenic Trail Project, Cultural Resources Assessment* (CRA).

The FHWA, in cooperation with the Santa Cruz County Regional Transportation Commission, is proposing to construct 7.4 miles of new multi-use trail for pedestrians and bicyclists between Santa Cruz and Davenport. The proposed trail is primarily within a portion of the Santa Cruz & Monterey Bay Railway right-of-way, and traverses portions of California Department of Parks and Recreation land.

The Area of Potential Effect (APE) was determined through reviews of project plans, estimations of maximum potential for ground disturbance, topographic and geographical constraints, etc. The project APE is located roughly parallel to Highway 1 near the town of Davenport in Santa Cruz County. The horizontal APE will involve a narrow 12-footwide trail corridor approximately 7.5 miles long located primarily within an existing railroad right of way and improvement to three parking lots located on the coastal side of Highway 1 along the trail alignment. This "footprint" encompasses all ground disturbing activities identified in the project description above. Per the project description, the depth of excavation for trail construction and associated facilities are minimal and not anticipated to exceed two feet depth. Excavations may exceed these

Mr. Robbins August 10, 2021 Page 2 of 3

depths in areas where slope stabilization measures would be needed. The APE is delineated in Appendix-A of the CRA.

Efforts to identify historic properties included research through the California Historical Resources Information System (CHRIS), local historical resources, and Native American Heritage Commission (NAHC) information searches, consultation with NAHC identified contacts, and consultation with CA Department of Parks and Recreation archeologist. The identification effort included a pedestrian field-survey and additional visual inspection of previously recorded archaeological resources within the project APE. Collectively, this effort identified six cultural resources within the APE, including five previously recorded resources and a newly recorded agricultural pumphouse that does not appear eligible for the National Register of Historic Places (NRHP).

The FHWA is assuming the following properties as eligible for the NRHP for the purposes of this undertaking:

- CA-SCR-56
- CA-SCR-58
- P-44-000379 Town of Davenport
- Wilder Ranch Coast Road

The FHWA has determined that the Davenport Branch Line is eligible for the NRHP under Criterion A and C. Under Criteria A the Line is significant for its direct association with the Santa Cruz Portland Company. The Line was a subsidiary of the Southern Pacific Company developed to serve the Davenport Cement Plant. Under Criterion C the line is significant as an embodiment of a unique construction method relating to its earthen trestle embankments.

The FHWA has also determined that MT-1, an agricultural pumphouse, is not eligible for the NRHP.

The FHWA has also found pursuant to 36 CFR 800.5(a)(1) that the proposed project will have no adverse effect on historic properties. The proposed undertaking will not alter, either directly or indirectly, any of the historic properties. CA-SCR-56 and CA-SCR-58 will be protected through the delineation of an Environmentally Sensitive Area.

Based on review of the submitted documentation I have the following comments:

- The APE as currently delineated appears adequate.
- The identification and evaluation efforts completed to date appear adequate.
- I concur that the Davenport Branch Line is eligible for the NRHP under Criterion A and C. The property is eligible at the local level of significance with a period of significance from 1907-1968.
- I concur MT-1 is not eligible for the NRHP.

Mr. Robbins August 10, 2021 Page 3 of 3

• I do not object to FHWA's finding that the project will have no adverse effect on historic properties given the condition that CA-SCR-56 and CA-SCR-58 will be protected through the delineation of an Environmentally Sensitive Area.

If you have any questions, please contact Natalie Lindquist of my staff at $\underline{\text{natalie.lindquist@parks.ca.gov}}$.

Sincerely,

Julianne Polanco

State Historic Preservation Officer