
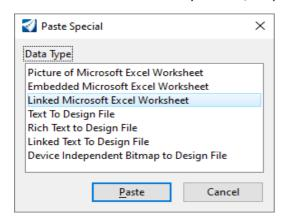
Notes to the Designer

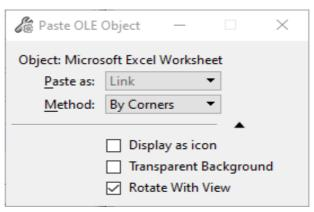
Updated September 2023 Title Sheet

- Switch between models to find the appropriate agency.
- Gray elements are construction elements and will not print
- A/E Projects: Turn off AUX_01 and Turn on AUX_02
- CFL Internal Projects: Turn off AUX_02 and Turn on AUX_01
- Place State Key map (keymap.cel) at a scale of 1
- Edit Information on sheet (project name, number, design information, etc.); Note some are controlled by the workset
- Place Index of Sheets from excel spreadsheet



- Save the excel file; Copy the Index to Sheets
- Go to Drawing>Home>Selection>Paste>Paste Special
- Paste as an Linked Worksheet by Corners; Snap to gray box





Revised September 2023

PROJECT SHEET NUMBER PROJECT NUMBER PROJECT NAME 000

U. S. DEPARTMENT OF THE INTERIOR BUREAU OF LAND MANAGEMENT

PLANS FOR PROPOSED PROJECT

Project Number

PROJECT NAME

[FEDERAL AREA]
[NAME] COUNTY
LENGTH ?.?? MILES

TYPE OF CONSTRUCTION:

[Place description here...Road reconstruction, ...]

DESIGN DESIGNATIONS:

ADT (202x)	XX
ADT (20XX)	XX
DHV	XX
D	XX
% Trucks	XX
V	XX
e(max)	XX

U.S. CUSTOMARY DIMENSIONS: Slopes are expressed as RISE:RUN

SPECIFICATIONS:

"STANDARD SPECIFICATIONS FOR CONSTRUCTION OF ROADS AND BRIDGES ON FEDERAL HIGHWAY PROJECTS, FP-14"



PLANS PREPARED BY

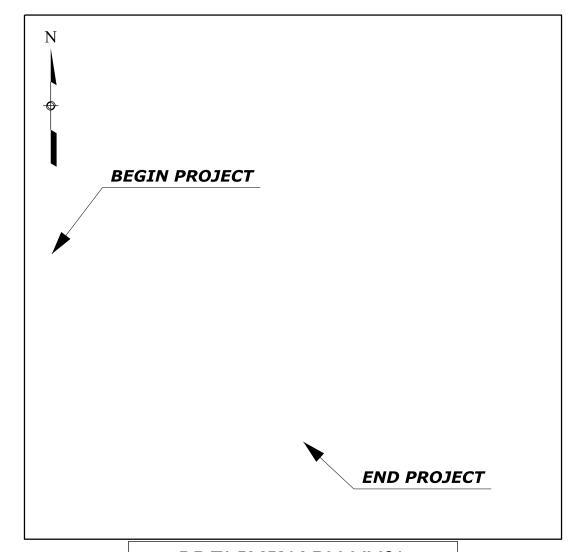
U.S. DEPARTMENT OF TRANSPORTATION FEDERAL HIGHWAY ADMINISTRATION

CENTRAL FEDERAL LANDS HIGHWAY DIVISION DENVER, CO





PROJECT MANAGER HIGHWAY DESIGN MANAGER LEAD DESIGNER
F. LASTNAME F. LASTNAME F. LASTNAME



PRELIMINARY XX% date
NOT FOR CONSTRUCTION

APPROVED:

Chief of Engineering, DATE
Central Federal Lands Highway Division

Field Manager, [Name] Field Office DATE
Bureau of Land Management

PROJECT SHEET NUMBER PROJECT NUMBER PROJECT NAME 000

U. S. DEPARTMENT OF THE INTERIOR BUREAU OF RECLAMATION

PLANS FOR PROPOSED PROJECT

Project Number

PROJECT NAME

[FEDERAL AREA]
[NAME] COUNTY
LENGTH ?.?? MILES

TYPE OF CONSTRUCTION:

[Place description here...Road reconstruction, ...]

DESIGN DESIGNATIONS:

ADT (202x)	XX
ADT (20XX)	XX
DHV	XX
D	XX
% Trucks	XX
V	XX
e(max)	XX

U.S. CUSTOMARY DIMENSIONS: Slopes are expressed as RISE:RUN

SPECIFICATIONS:

"STANDARD SPECIFICATIONS FOR CONSTRUCTION OF ROADS AND BRIDGES ON FEDERAL HIGHWAY PROJECTS, FP-14"



PLANS PREPARED BY


U.S. DEPARTMENT OF TRANSPORTATION FEDERAL HIGHWAY ADMINISTRATION

CENTRAL FEDERAL LANDS HIGHWAY DIVISION DENVER, CO





PROJECT MANAGER HIGHWAY DESIGN MANAGER LEAD DESIGNER
F. LASTNAME F. LASTNAME F. LASTNAME



PRELIMINARY XX% date
NOT FOR CONSTRUCTION

APPROVED:

Chief of Engineering,
Central Federal Lands Highway Division

Regional Director [Name] Region

PROJECT SHEET NUMBER PROJECT NUMBER PROJECT NAME O00

U. S. DEPARTMENT OF TRANSPORTATION FEDERAL HIGHWAY ADMINISTRATION

PLANS FOR PROPOSED PROJECT

Project Number

PROJECT NAME

[NAME] NATIONAL FOREST [NAME] COUNTY LENGTH ?.?? MILES

TYPE OF CONSTRUCTION:

[Place description here...Road reconstruction, ...]

DESIGN DESIGNATIONS:

ADT (202x)	XX
ADT (20XX)	XX
DHV	XX
D	XX
% Trucks	XX
V	XX
e(max)	XX

U.S. CUSTOMARY DIMENSIONS: Slopes are expressed as RISE:RUN

SPECIFICATIONS:

"STANDARD SPECIFICATIONS FOR CONSTRUCTION OF ROADS AND BRIDGES ON FEDERAL HIGHWAY PROJECTS, FP-14"



PLANS PREPARED BY

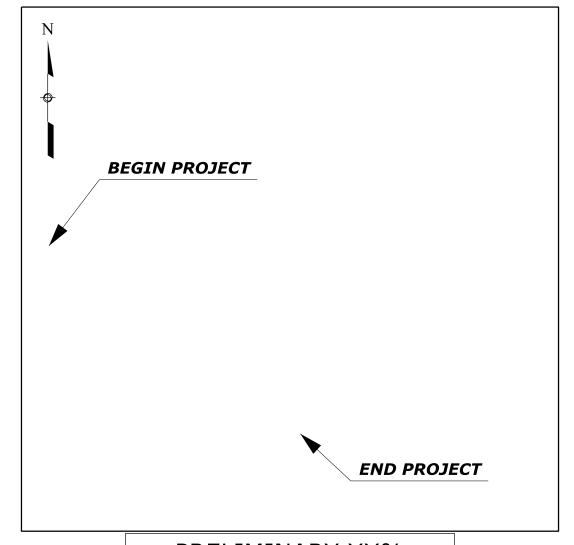
U.S. DEPARTMENT OF TRANSPORTATION FEDERAL HIGHWAY ADMINISTRATION

CENTRAL FEDERAL LANDS HIGHWAY DIVISION DENVER, CO





PROJECT MANAGER HIGHWAY DESIGN MANAGER LEAD DESIGNER
F. LASTNAME F. LASTNAME F. LASTNAME



PRELIMINARY XX% date
NOT FOR CONSTRUCTION

APPROVED:

Chief of Engineering, DATE
Central Federal Lands Highway Division

[Project Applicant Title]
[Project Applicant Agency]

SHEET NUMBE PROJECT PROJECT NUMBER PROJECT NAME 000

U. S. DEPARTMENT OF THE INTERIOR FISH AND WILDLIFE SERVICE XXX NATIONAL WILDLIFE REFUGE

PLANS FOR PROPOSED PROJECT

Project Number

PROJECT NAME

[NAME] COUNTY LENGTH ?.?? MILES

TYPE OF CONSTRUCTION:

[Place description here...Road reconstruction, ...]

DESIGN DESIGNATIONS:

ADT (202x)	XX
ADT (20XX)	XX
DHV	XX
D	XX
% Trucks	XX
V	XX
e(max)	XX

U.S. CUSTOMARY DIMENSIONS: Slopes are expressed as RISE:RUN

SPECIFICATIONS:

"STANDARD SPECIFICATIONS FOR CONSTRUCTION OF ROADS AND BRIDGES ON FEDERAL HIGHWAY PROJECTS, FP-14"



PLANS PREPARED BY

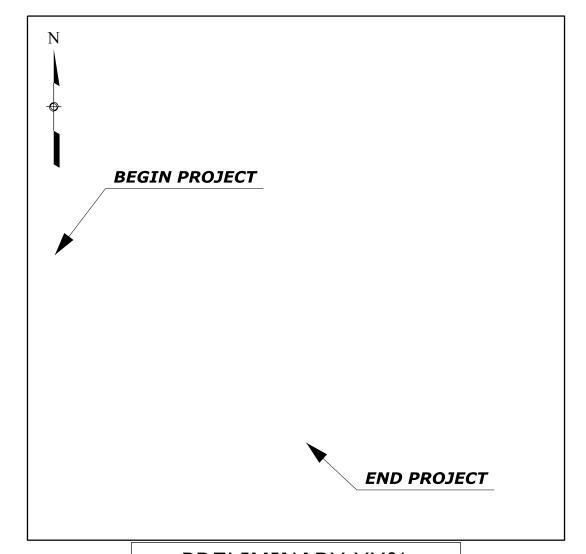
U.S. DEPARTMENT OF TRANSPORTATION FEDERAL HIGHWAY ADMINISTRATION

CENTRAL FEDERAL LANDS HIGHWAY DIVISION DENVER, CO





PROJECT MANAGER HIGHWAY DESIGN MANAGER LEAD DESIGNER F. LASTNAME F. LASTNAME F. LASTNAME



PRELIMINARY XX% date NOT FOR CONSTRUCTION

APPROVED:

Chief of Engineering, DATE Central Federal Lands Highway Division

Project Leader [Name] National Wildlife Refuge

PROJECT SHEET NUMBER PROJECT NUMBER PROJECT NAME 000

U. S. DEPARTMENT OF THE INTERIOR NATIONAL PARK SERVICE XXXX NATIONAL PARK

PLANS FOR PROPOSED PROJECT

Project Number

PROJECT NAME

[NAME] COUNTY LENGTH ?.?? MILES

TYPE OF CONSTRUCTION:

[Place description here...Road reconstruction, ...]

DESIGN DESIGNATIONS:

U.S. CUSTOMARY DIMENSIONS: Slopes are expressed as RISE:RUN

SPECIFICATIONS:

"STANDARD SPECIFICATIONS FOR CONSTRUCTION OF ROADS AND BRIDGES ON FEDERAL HIGHWAY PROJECTS, FP-14"



PLANS PREPARED BY

U.S. DEPARTMENT OF TRANSPORTATION FEDERAL HIGHWAY ADMINISTRATION

CENTRAL FEDERAL LANDS HIGHWAY DIVISION DENVER, CO

PROJECT MANAGER HIGHWAY DESIGN MANAGER LEAD DESIGNER

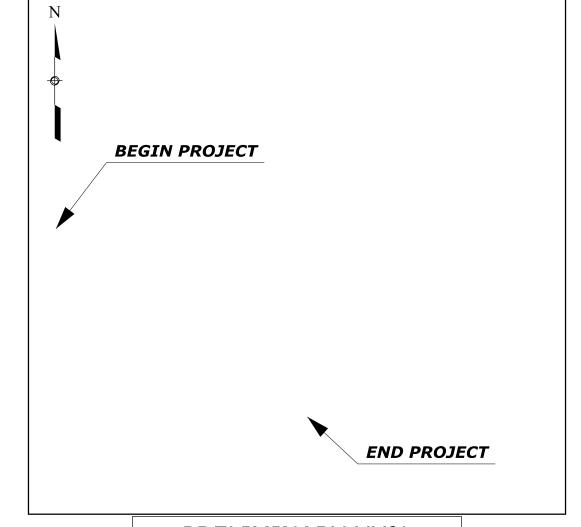
F. LASTNAME



F. LASTNAME



F. LASTNAME



PRELIMINARY XX% date
NOT FOR CONSTRUCTION

APPROVED:

Chief of Engineering,
Central Federal Lands Highway Division

Park Superintendent <National Park Unit>